
GUIDE

Caminhos de Santiago

Alentejo e Ribatejo

Central Way

EasternWay



TECHNICAL FILE

© Entidade Regional de Turismo do Alentejo e Ribatejo, 2019

Texts: Guess What – Comunicação Lda., Paulo Almeida Fernandes, Paulo Cavaleiro

Proofreading: Mariana Vaz-Freire

Photography: Miguel Proença, Paulo Cavaleiro

Technical Consultancy: Upstream – Valorização do Território, Lda.


Edition, graphic conception and pagination: Guess What – Comunicação Lda., Paulo Medeiros

Printing and finishing: Ondagrafe – Artes Gráficas, Lda.

Circulation: 2.500 copies

All rights reserved. No part of this book may be reproduced in any form (electronic, mechanical, photocopying, etc.) without the prior written permission of Entidade Regional de Turismo do Alentejo e Ribatejo.

 $www.visitalentejo.pt \mid www.visitribatejo.pt \mid www.visitportugal.com\\ www.caminhosdesantiagoalentejoribatejo.pt$



When we embarked on defining the itineraries for the Caminhos de Santiago Alentejo e Ribatejo, we believed that rather than just developing a product, we were creating a brand with heart and soul that embraces an entire region.

I myself have already made the journey to Santiago de Compostela on foot, a unique, larger than life experience that belongs to the collective imagination, an inter generational bonding

with our kin that, more than a pilgrimage, is an unforgettable milestone in our lives.

You are warmly invited to join us on this journey through the Caminhos de Santiago Alentejo e Ribatejo!

In esteemed Pilgrim friendship.


Ceia da Silva

Cuide Site

Index

The Order of Santiago	6
Alentejo and Ribatejo	10
Caminhos de Santiago – Alentejo e Ribatejo	12
Before leaving	24
Central Way	29
Stage 1 – Ameixial (Algarve) > Santa Cruz ······	31
Stage 2 – Santa Cruz > Almodôvar	35
Stage 3 – Almodôvar > Castro Verde ·····	39
Stage 4 – Castro Verde > Messejana	43
Stage 5 – Messejana > Fornalhas Velhas ·····	47
Stage 6 – Fornalhas Velhas > São Domingos ·····	51
Stage 7 – São Domingos > Santiago do Cacém ······	55
Stage 8 – Santiago do Cacém > Roncão ·····	59
Stage 9 – Roncão > Grândola ······	63
Stage 10 – Grândola > Alcácer do Sal ······	67
Stage 11 – Alcácer do Sal > Casebres ·····	71
Stage 12 – Casebres > Vendas Novas	75
Stage 13 – Vendas Novas > Branca	79
Stage 14 – Branca > Santo Estêvão ······	83
Stage 15 – Santo Estêvão > Samora Correia > Benavente · · · · · · · · · · · · · · · · · · ·	87
Stage 16 – Benavente > Muge ·····	91
Stage 17 – Muge > Santarém ·····	95
Stage 18 – Santarém > Golegã ·····	99
Stage 19 – Golegã > Tomar (Center)	103

Central Way – via Tagus	···· 107
Stage 1 – Vila Franca de Xira (Lisboa) > Azambuja ·····	109
Stage 2 – Azambuja > Santarém · · · · · · · · · · · · · · · · · · ·	···· 113
Eastern Way	117
Stage 1 – Alcoutim (Algarve) > Mesquita ······	119
Stage 2 – Mesquita > Mértola ·····	123
Stage 3 – Mértola > Amendoeira da Serra ·····	127
Stage 4 – Amendoeira da Serra > Cabeça Gorda ·····	131
Stage 5 – Cabeça Gorda > Beja ······	135
Stage 6 – Beja > Cuba ·····	···· 139
Stage 7 – Cuba > Alvito > Viana do Alentejo ·····	···· 143
Stage 8 – Viana do Alentejo > Évora ·····	···· 147
Stage 9 – Évora > São Miguel de Machede ·····	151
Stage 10 – São Miguel de Machede > Evoramonte · · · · · · · · · · · · · · · · · · ·	155
Stage 11 – Evoramonte > Estremoz ······	159
Stage 12 – Estremoz > Sousel ·····	163
Stage 13 – Sousel > Fronteira · · · · · · · · · · · · · · · · · · ·	167
Stage 14 – Fronteira > Cabeço de Vide · · · · · · · · · · · · · · · · · · ·	171
Stage 15 – Cabeço de Vide > Alter do Chão ·····	175
Stage 16 – Alter do Chão > Crato ······	179
Stage 17 – Crato > Alpalhão ·····	183
Stage 18 – Alpalhão > Nisa ·····	187
Stage 19 – Nisa > Vila Velha de Ródão (Center)	191



The Order of Santiago



The Order of Santiago conquered much of the present Tagus river's southern Portuguese territory, and was essential in the settlement and socioeconomic planning of Alentejo and Algarve's swaths during the Middle Ages.

The origins of a peninsular military religious order

The Order was born of the crusading fervour that gripped the medieval imagination, buoyed by the conquest of Jerusalem in 1099 and other successful campaigns in the Holy Land. In the 12th century, Muslim strongholds were also being conquered by

Western European kingdoms across the Iberian Peninsula. In the kingdom of Portugal, the Orders of the Templars and Hospitaller Knightswere already active, to whom the kings D. Afonso Henriques and D. Sancho I had entrusted the defence of important areas of the country's center. The Order of Santiago was the last to be established, but quickly supplanted the others in scale, dynamism and relevance. The Order wasn't founded with that name. It originated among the friars of Cáceres, consisting of thirteen warrior-priests who came together in the second half of the 12th century whom King





Fernando II of Leon recognised as a militia in 1170. Some time after, probably in common accord with the archbishop of Santiago de Compostela, or because Santiago (Saint James) the Apostle was the Kingdom of Spain's patron, the friars then adopted the name Order of Santiago. The uniquely peninsular scope of the Order was evident in its statutes: to protect not only the southern borders of the Iberian Peninsula's Christian kingdoms, but also the pilgrims who came to Santiago de Compostela cathedral to worship the apostle's tomb. Its seat was established in Uclès (Cuenca) from 1174 onwards.

The Order of Santiago in Portugal

In Portugal, the oldest documents on the Order of Santiago date back to 1172, the year in which it inherited the territory of Arruda dos Vinhos from King D. Afonso Henriques. In a short space of time, it went south of the Tagus river to actively participate in the kingdom's war efforts. The Order settled in the castle of Palmela in 1186, but the Islamic reconquest 1191 interrupted construction of a convent there. The town once again became the Portuguese Santiagan capital until Alcácer do Sal was finally conquered in 1217, and for a

third time from 1482 onwards, a moment when 'land-taking' was a thing of the past and a closer proximity to the court was advisable.

The military influence of the Spatharii dominated the first half of the 13th century. After having conquered the important port of Alcácer do Sal (the main shore base for the Muslim fleet), the Order of Santiago was entrusted conquering practically the entire south of what today is mainland Portugal, under the command of future Grand Master D. Paio Peres Correia. In just two decades, the Order of Santiago became the most




powerful landowner of the kingdom, holding sway over a territory so vast it extended from Samora Correia to Tavira, and from Almada to Aljezur.

To provide support for its manoeuvres in the south, the Order's seat moved to Alcácer do Sal and then Mértola. The true capital was Alcácer do Sal, where the Spatharii built a grand convent, known in medieval literature as the 'meysom d alcaçar', next to the castle and mother church. In Mértola, where the Portuguese ancillary's seat was established between 1248 and 1482, the architectural legacy of commander D. João

de Mascarenhas is best-known. In the first half half of the 16th century, he was patron for the construction of a grand altarpiece for the main church (originally the mosque) which celebrated the life and legend of the Apostle Santiago.

In the south of the country, the vast quantity of churches dedicated to Santiago came about thanks to the conquests and administration of the Order of Santiago, which also left many further traces such as palaces of its former Commanders, castles preserving the memory of the knights who conquered them, the tombs of celebrated men

of war and religion, works of art sponsored by high-ranking noblemen of the Spatharios hierarchy, structural traces on local toponyms or simple and discreet landmarks in properties. Given the military nature of the campaigns in the Alentejo and Algarve, many artistic commissions portrayed Santiago as a Christian warrior on horseback, showing no mercy to a huddle of terrified foes, which became known as the religious iconography of Santiago Matamouros (Saint James the Moor-slaver). In truth, the Order never imposed a single form of representation and Santiago continued to fre-



quently be represented as a pilgrim and apostle, with the south of the country revealing the most complete narratives on its life in *azulejo* (tile) panel.

Management and integration into the crown's estate

The Order was presided over by a grand master, elected by 13 knights, in memory of the 12th century founding members. Religious discipline was upheld by a superior religious officer (*pri*-

by a superior religious officer (*prior-mor*), while the management of the commendations was the responsibility of a chief knight commander (*comendador-mor*). The commendation was the ba-

sic constituent of the administrative land management of the Order of Santiago, headed by a main castle. For the same reason, the commanders were also the alcaldes of these fortresses. The Order of Santiago in Portugal was runned by the grand master of Uclès until 1452, the year in which the Portuguese ancillary gained autonomy from its Castilian counterpart. During the reign of the King D. João III, from 1551 onwards, the Order was integrated into the crown's estate and was subsequently managed by the Portuguese monarchy.

The cross of the Order of Santiago

The cross used by the friars of Santiago is red and has two sidebars in the shape of fleur-de-lys, while the vertical tail resembles a sword. The banner was white and, besides the cross, it depicted scallop shells, the emblematic symbol of the Jacobean pilgrims.



Alentejo and Ribatejo

Enjoy all their intimate charms at Nature's pace.

The Caminhos de Santiago Alentejo e Ribatejo cross two very distinct territories: different in their customs and traditions, in the way their peoples live, in the colours of their landscapes and the experiences they offer. Although they may differ, they share a distinctive genuineness that makes them unique and differentiates them from all others that help define the country's borders. To travel these Caminhos is to enjoy all their charms at nature's pace.

The Golden Plains

The Alentejo's landscape stretches as far as the eye can see,

where the sun's golden glow blurs with the endless plains, dappled with battlements of whitewashed dwellings. It's a land of quietude, marking the rhythm of its peoples, and the authenticity of its stillintact regional identity. With an unrivalled natural patrimony and terrain, it has embraced a rural way of life, which grants its landscapes distinct and unique characteristics. Once known as the country's "barn", it is Portugal's largest region, a name that not only symbolises its landscapes, but also an ancient way of living. Its uses are also ancestral, from which traditions have arisen, to be savoured at the table, heard









in the Cante Alentejano, seen in its monuments, its ceramics and tapestries, and celebrated in festivals and religious processions. All of which can be taken home in the form of outstanding products: the richness of the olive grove transformed into exceptional olive oils, the richness of the pastries that satisfy the gluttony, the honey, the smoked ham...


The green of the 'Lezírias'

The plains become lezírias marshlands of the Ribateio. expanses of green where once golds reigned. A region that many still refer to as 'Beira do Tejo' (Banks of the Tagus) or 'Borda d'Água'

(River's Edge), for having the Tagus river as its neighbour, the river that crosses and weaves through. making its lands fertile and a constant source of inspiration. Besides the marshes there are moorlands, rice fields that the Tagus bathes more thoroughly, and the neighborhoods, with their golden grains. The lushness of the meadows provide nourishment for livestock and a stage for the 'merry dance' of herds of wild bulls and horses. A region with a culture marked by its traditional costume and by its dances, such as the fandango, already popular on the 18th century among nobles and commoners in fairs and festivals. In the Ribatejo version it is danced to the sound of accordions, fifes, mouthorgans, harmoniums and clarinets. The figure of the 'Campino' (cattle helder) reigned, dressed in a red waistcoat and green cap. Its cultural heritage includes the azulejo tile work, panels of vibrant colour that represent five centuries of history and adorn both exteriors and interiors: the rustic bread, the tomato and the rice, ingredients of a unique cuisine, the art of basketry and the coopers' woodworking, which symbolise the union between Man and Nature

Caminhos de Santiago Alentejo e Ribatejo

Embark on a journey through a land of unique peoples, customs and landscapes.



THE CENTRAL WAY

Journeying on the Caminhos de Santiago Alentejo e Ribatejo is a promise of adventure, of unexpected discoveries, of a history preserved in people's memories, a story that unfurls at every stop. Journeying on the Ways is to relive that history in the traces that the passing of time failed to erase, it is making the traveller a witness to a narrative revealed in its tangible and intangible heritage, in its lands, towns and curiosities, its cuisine, peoples and customs, those that have gone and those that continue to be, and who by taking part are unable to resist the enchantments revealed along the way. More than a journey, it is to experience landscapes which, though different, share the fact of being unique, reverberating like echoes in our memory.

To experience the Caminhos de Santiago Alentejo e Ribatejo is more than a journey, it is an experience like no other, which marks us, and which we treasure. One we will want to repeat.

Flavours and traditions

When we talk about Intangible Cultural Heritage, we mean the

cultural expressions that are part of the social and cultural history of the communities found in the Alentejo and Ribatejo. These can manifest themselves flavours, the traditions and the life experiences from which they arose, or the handicrafts, the festivals and religious processions, art and customs. It is a rich heritage, at once diverse and authentic, that the visitor encounters on these Ways, a journey forged on the contact with manifestations of a symbolic value that is recognised worldwide, which grants us an experience both stimulating and memorable.









The Alentejo and Ribatejo's intangible cultural heritage has on four separate occasions been recognised by UNESCO, which included them on a comprehensive list of Intangible Cultural Heritage of Humanity, that travellers can see for themselves by taking these Ways. Such as 'Cante Alentejano', the traditional Alenteio song, which needs no introduction. A kind of musical expression which, more than simply music, is a sharing of feelings, from nostalgic saudade (missing something or someone) love, where irony and humour are also present, and where voices come together in

melancholic harmony, drawing in all those who listen

Found across almost the entire Alentejo, this art form is most typical of the districts of Serpa and Beja.

From cowbells to falconry

Most common in the district of Alcáçovas in Viana do Alenteio. cowbells are produced, or more accurately manufactured, UNESCO felt deserving of the status of intangible heritage, in recognition of the precariousness and challenges it faces to keep going versus encroaching globalisation.

Used to warn us of approaching cattle, this rural melody refuses to be silenced by the brute force of modernity, intent on rendering it obsolete.

In the Ribatejo, the beating heart of the art of falconry is found in Salvaterra de Magos, taking us back to a time when the Portuguese royal family used to spend long periods hunting there.

Opening onto the natural habitat of the Tejo estuary, here we now find an educational and environmental interpretation centre. besides the 'river museum' Cais da Vala.

Hewn from clay, the figurative







ceramics of Estremoz also earned the recognition of UNESCO first national as intangible cultural heritage and subsequently of Humanity. A technique that stretches back more than 300 years, many are the handmade clay figures to have emerged from the kiln to be colourfully decorated, and so it continues today. We can see them for ourselves in Estremoz. either at the Municipal Museum or at the shops and ateliers that sell them

Festivals, Fairs and Processions

Alentejo and Ribatejo is rich. Rich in things to do, in music and in local colour. The streets spruced up and decorated for the occasion, stages readied to welcome the music that plays such an integral part, the Ways grant visitors an opportunity to enjoy festive traditions that astonish for their sheer diversity and scale, and which involve and mobilise entire communities. through traditional dances starting with the fandangos of the Ribateio and Alenteio, and the characteristic skirts and puppetry of the Alentejo. Take for example the Feira de São The festive calendar of the João (St John Festival) in Évora.

which is 500 years old, the procession of the Romaria a Nossa Senhora da Graça in Nisa, or the Golega Horse Fair that goes back to the 16th century.

Castles, Museums and a Wealth of Nature

More than just rest stops, the different stages of the Caminhos de Santiago Alentejo e Ribatejo are opportunities to discover towns and cities, the secrets they hide, the architecture, museums and their history. At each stop, take the opportunity to visit its points of interest. The dilemma is which to choose







No Alentejo

The Central Way passes through Santa Cruz, where the Parish Church, built in the 16th century, is home to a rather unusual icon of Jesus in the Garden, where one can see represented the sweat turning into blood. Further ahead, in the medieval town of Almodôvar, the riverine landscape invites us to savour the crystal-clear waters of Ribeira do Vascão, stream located within the Special Protected Area of the Guadiana valley, dotted with watermills and weirs. If you pay close attention, with a little luck you may spot a few rare wildlife

specimens.

In the town, the Museum Southern Writing (Escrita do Sudoeste) reveals to us the immense archaeological richness

of the district and, in particular, the singular destiny of a people which invented its own written language between the 7th and 5th centuries BC.

Because the Ways to Santiago are much more than simply hiking trips, the dam of Campilhas, built in 1954 in Santiago de Cacém, offers the chance to try out all kinds of non-motorised water sports and recreational fishing.

The Way continues, passing through Alcácer do Sal, which has one of the most important examples of Renaissance architecture in the country: Capela das Onze Mil Virgens (the Chapel of the Eleven Thousand Virgins). In white marble, with a dome covered in translucent jasper that captures the sun's rays, colour bathes the sculpted forms, attributed to António Rodrigues, an architect during the reign of King D. Sebastião, who was influenced by the master Michelangelo. A city where one can also learn about the Lenda da Costureirinha (Legend of the







Little Seamstress), told over much of the Baixo (Low) Alentejo region, where many are those who claim to have heard the sound of a sewing machine that never stops. According to legend it is seamstress who sews for all eternity, after having made a wedding dress for her daughter who died before the marriage.

Journeying through Ribatejo

For nature lovers, the journey through Benavente is a chance to do some serious birdwatching and in the meadow and wheat fields see scarcer, less common species that typically make their home in such habitats. The alluvial valleys that open onto the Tagus, Sorraia and Almansor rivers are like genuine islands interspersed among the characteristic dryness of the highlands. The shore lands that embraces the Tagus and all waterlogged areas offer far biodiversity, European migrating waterfowl and others from southern climes can be spotted, such as the Black-winged stilt and reed warbler.

In Santarém, Misericórdia church, built in the mid-16th century (1559) is worth a visit.

This is a perfect example of a hall church with three naves and rib-vaulted ceilings illuminated by six rectangular windows. Within is found the shallow grave of Nuno Velho Pereira, one of the most significant figures of the period of Portuguese imperial expansion, a captain of India and a patron of the almshouses of the Santa Casa da Misericórdia. There one can also see a pipe organ from 1818 that was restored in 2008.

It is here in the Ribatejan capital that the gateway of Porta de Santiago is found, the main entrance to Santarém castle, where one can see a coat of









arms of the Fernandinos of Portugal, as well as the Portas do Sol, nowadays a panoramic viewpoint built on city walls with three turrets.

The Ways, just like history itself, are full of tales that are yet to be confirmed and since became legend, such as that of Torre das Cabacas tower, which tells that during the reign of King D. Manuel, since Santarém was lacking a clock tower, the monarch was asked to make this a reality. A sum was donated to the nation's early days, where pay for its construction, which eight local councilmen were nominated to 'oversee'. But once it was complete, rather

result, the king was sorely displeased. considering public money poorly spent. And so, at the tower's summit on the iron structure supporting the bell, the King ordered 8 'cabaças', or gourds, to be placed there, symbolising the heads of the 8 men responsible for its construction.

As the Central Way draws to a close, we arrive to Golegã, a place to stop and rest ever since once there was an inn belonging to a woman from Galicia, known as Venda Galega, which later gave its name to the town. A

than being satisfied with the land of knights and their steeds, the Equuspolis Cultural Centre with its equestrian library is worth a look, as is the Fórum Manuel Fernandes or the Mestre Martins Correia Municipal Museum.


THE EASTERN WAY

History is also written on buildings

Not far from where we set off. the Eastern Way takes us to Mértola,

where the castle is practically a mustsee

Founded on far more ancient



structures, it was built in Christian times, its keep going up in 1292 by order of Dom João Fernandes, Master of the Order of Santiago. It is an archaeologically rich site and a prime location to look over the city and its surroundings.

Further ahead, Beja reveals itself to be a wonderful place to observe nature, above all the birdlife, its county lines serving as the place of 'pilgrimage' for about two hundred species. The opportunities for birdwatching are substantial, species such as the osprey, scrub robin or blackbellied sandgrouse gracing the most attentive with their

presence.

Through its Azulejo pannels, a legacy of five centuries of tile painting that also tells the history of the city, Beja offers us flashes of colour, indoors and out.

A homage to the art of working in clay awaits the visitor in Évora, in the form of an actual village going by the name of Aldeia da Terra (Earth Village), considered by many as the funniest in Portugal.

This 3D cartoon strip is a marvel of well-observed, irreverent good humour.

Not to be missed is Igreja de São Tiago (St James Church), rebuilt in the 17th century but which still has traces of the Manueline period, such as the battlements of the south wing. With a single nave, the domed roof greets us with magnificent frescos, painted with sacred and profane decorative motifs.

Évora has a lot to offer its visitors, such as Praça do Giraldo square, baptised in homage to Geraldo Geraldes the Fearless, to whom the reconquest in 1165 of Évora from the Moors is attributed.

Baptised the 'white city' of the Alentejo, Estremoz has its own 16th century church, the Igreja de Santiago, which is known to have existed since the reign of









D. Afonso III (1245-1279, and celebrated for its bell tower, triangular marble gable with a cross, the 18th century picture window and over the doorway, the cross of the Order of Aviz. The medieval castle in the centre of town stands out for its keep that is 27 metres high, one of the best preserved in the whole country. In 1336, this became the last resting place of Queen Santa Isabel, who died in her chambers there.

In Crato, Mosteiro de Flor da Rosa monastery is one of the most original and intriguing Gothic buildings in the country, now home to a Pousada hotel. Dating from 1356, this monument consists of three separate structures: the church-fort in the Gothic style, a Gothic castellated palace and convent priories. Meanwhile Crato, influenced in of yore by the presence of Megalithic shepherds and their habits and culture, also reveals traces of other stories in its dolmens, or antas. As a matter of fact, in this municipality alone over 70 have been documented, most prominent of all being the dolmens found at Anta do Tapadão and Anta do Crato, designated national monuments.

As we come to the end of the Eastern Way, there's still time to visit Nisa, with its 17th century pillory, which looks today much as it did then; the shrine of Ermida de Nossa Senhora da Graça, famous for its religious procession which takes places every Easter, or the traditional red clay ceramics, pitchers and jars decorated with small white stone flower motifs.

Along the Tagus river

When leaving Lisbon on the Central Way, we embark passing through Vila Nova da Rainha, the setting chosen for the wedding of the royals D. Nuno Álvares







Pereira with D. Leonor de Alvim, celebrated on 15 August 1376. Further ahead, in the Ribateio town of Azambuja stands the church of the brotherhood of Senhor lesus da Misericórdia de Azambuja, designated a monument of national interest. According to history, it was at the turn of the 18th century that the confreres of Espírito Santo (Holy Spirit) founded there a brotherhood and medieval hospice, with the aim of helping pilgrims, passers-by and the poor patients. Or we can contemplate the small islands emerging from the river, which are home to eagles, egrets,

wild ducks, choughs and many other animals. The Way also passes through Cartaxo which has been, throughout history, an important waypoint to the interior of the country, either by river (the Tagus) or land, and opens onto the magnificent plateau of Santarém.

REGIONAL CUISINE

The culinary richness of the Alentejo and Ribatejo needs no introduction. Here, words cannot do justice to the feast that awaits, failing to adequately express the emotions it inspires in us. Our passage through these ports of call always

implies another journey, that of the taste buds. Even so, it is by using words that we shall try to explain the best these regions have to offer.

Bread and wine on the table

Traditionally, bread and wine are essential on a Portuguese table. And whether we take the Central or Eastern Ways, good wines and wonderful breads are guaranteed wherever the traveller goes in the Alentejo, in what is one of the main winemaking regions in the country. The combination of different grapes, rooted in the



warm earth, has resulted in a variety of wines, from whites to reds, that make it difficult to take your pick. So, there's no better reason to taste it, raise a glass and make a toast that is celebrated as far as the Ribatejo, a land of wines whose origins are lost in time and are inextricably linked to the nation's identity. Thanks to a diverse range of soils and climates, wich ends up being reflected inside the bottle, the god's nectar lives up to its promise.

On a full stomach

Simplicity is the key to the But that is just for starters. Alentejo cuisine. It is reflected

in the ingredients, harvested from a region which has long enchanted us with its flavours. and has resulted in a knowledge passed from generation generation, constantly reinventing itself without ever losing its identity.

All begins with the appetisers, the fresh, cured goat and sheep cheeses with an unmistakable flavour and smell; the Alentejo presunto (ham), the paio do cachaco (pork neck sausage), the farinheira (a sausage with flour and spices), linguica, morçela and painho...

The bread, which never leaves Let's begin with the appetisers,

the table, becomes the main attraction in dishes such as Açorda à Alentejana and the Migas, and is the perfect companion for the Sopa de Cação (dogfish soup), Sopa de Tomate or the Ensopado de Borrego (lamb stew). Also on the menu is the lamb or pork Sarapatel, partridge or freshwater fish, from lamprey to carp, grilled or fried, and always seasoned with aromatic spices redolent of the smells of the Alenteio.

As for the Ribatejo, the menu is no less impressive or easier to choose from.



the barbecued pork chourico, the winecured sausages, the black pudding (morcela) and farinheira, the cured goat, sheep and cow-milk cheeses that tantalise the taste buds. Following we have Sopa da Pedra ('Stone' soup, but these days served without), Feijão com Couves (bean stew with cabbage) and also the Sopa de Peixe, or fish soup. Next is Magusto com Bacalhau Assado (oven-roasted cod with cornbread mash), the mullet of the Fataca na Telha, eel à Ribatejana, the roast lamb, fava beans with chourico or the Iscas com Elas, strips of fried liver with boiled potatoes.

Whoever passes through the Alentejo or the Ribatejo knows it's also bound to be a sweet experience. The reason for this is the honey, varying from place to place but always sweet, and a repertoire of cake making across both regions inherited from the nuns.

Eggs, sugar and almonds are blended together in perfect harmony to whet the appetite, in Ribatejo cakes and pastries such as the Queijinhos do Céu, Pão de Ló, Sopa Dourada, Manjar Celeste or Pampilhos or the Pastéis de Santa Clara, Bolo Podre, Tibornas Doces, Pão de

Rala and Sericaia of the Alentejo. Closer to the coast, menus give off a tang of the sea thanks to the Açorda de Marisco (a seafood bread stew), Feijoada de Búzios (bean stew with whelks) or Mariscos (shellfish), and the Arroz de Lapas (rice with goose barnacles), and lest we forget, Salada de Choco or Ovas (cuttlefish or roe salad) and Polvo à Pescador - freshly-fished octopus.



Before leaving

prepare your trip thoroughly

The Caminhos do Alentejo e Ribatejo are about 30 days away from Santiago de Compostela, which is why you need to be **physically prepared** for a challenging itinerary. Making the journey is always a pleasant surprise, but it is vital to be in good shape to ensure your days are comfortable, and to awaken the spirit to a more absorbing experience.

Plan the distance you intend to cover each day, studying the Guide and any other information that may be available on the Internet. Familiarise yourself with where assistance is available, the places with cafés and restaurants, and ensure accommodation at the start and end of each stage is available.

It is recommended to do some **training** before embarking on this journey, so you are absolutely clear about your physical capacities. Long stages impact the following days and insufficient physical preparation can lead to muscular pain which will only get worse as the body is subjected to further exertion.

Choose **walking shoes** you have already worn in, not too tight and which your feet are used to wearing. You can only make the journey if you have healthy feet.



Pack only the essentials.

The first days of your trek will soon reveal how superfluous certain items are. As a rule, try to ensure your backpack weighs no more than 10% of your body weight and comes with handy compartments: one for documents, credit/ debit card and phone charger; another for a first aid kit; a third for some food. Don't forget to take a waterproof raincoat that fits over your backpack and flip-flops for showering if you intend to stay in hostels. Also essential is a water container suitable for the difficulty of the

journey's stages. On the Ways, it is important to ration water carefully, for many stages do not have any assistance points and take place under adverse high temperatures.

Make an informed decision as to which **time of year** suits you best for making your pilgrimage. To avoid the heat of the south and interior of Portugal, the months of March, April, May, September and October are advised, but bear in mind that some months see more rain than others, the closer you get to Compostela.



CODE OF CONDUCT

All who take part in the Caminhos de Santiago Alentejo and Ribatejo should bear the following code of conduct in mind.

A significant part of the recommended itinerary routes cross private properties, to which their owners have permitted access. For this reason:

- · Respect private property;
- · Leave all gates as you found them. If they were closed, make sure you have closed them properly;
- Only follow the marked ways;
- · Be polite with locals. All routes cross areas that are relatively environmentally sensitive, namely as regards

the conservation of flora, fauna and vegetation;

- Avoid making unnecessary noise:
- · Observe wildlife at a safe distance:
- · Do not damage or collect samples of plants or rocks;
- Do not drop litter and leave no trace behind you. The itineraries permit interaction with agrosystems where farming, fishing or forest activities take place, and are important to preserve. Carelessness or a failure to follow recommended actions may have serious consequences.
- Don't light fires and think twice before discarding cigarette butts.

· Be careful around livestock. Although they are docile, they do not like it when strangers approach their young.



On urban parts of the journey, the signs are specifically meant for pedestrians. Other means of transport such as bicycles, should respect official traffic signage.



The definitive tracings of many stages may have undergone changes after the publication of this roadmap. Before leaving, it is essential that you check the correct itinerary on the site www. caminhosdesantiagoalentejo ribatejo.pt

- Credencial do Peregrino/
 Pilgrim Passport /Certificat du
 Pélerin/Pilgerausweis
- 1x Fácil/Easy/Fácil/Facile/Leicht
- 5x Difícil/Hard/Difícil/Difficile/
- AL Albergue/Hostel/Albergue/ Auberge/Hostel
- (🚄) Hotel
- TR Turismo Rural/Rural B&B/ Turismo Rural/Tourisme Rural/ Agrotourismus
- Camping Pousada da
 Juventude/ Camping Youth
 Hostel/Camping Albergue
 Juvenil/Camping Auberge
 de Jeunesse/Camping
 Jugendherberge
- Restauração/Restaurante/
 Restaurant
- Supermercado/Supermarket/ Supermercado/Supermarché/ Supermarkt
- Café/Coffee Shop/Cafetería/ Café/Café
- Banco-ATM/Bank-Cash Dispenser/Banco-Cajero automático/Banque-Guichet Automatique/Geldautomat

- Posto de Turismo/Tourism
 Office/Oficina de Turismo/
 Office du Tourisme/
 Tourismusbüro
- Correios/Post Office/Oficina de Correos/Bureau de Poste/ Postamt
- (H) Centro de Saúde-Hospital/ Health Center-Hospital/Centro de Salud-Hospital/Centre Médical-Hôpital/Ärztezentrum-Krankenhaus
- Farmácia/Pharmacy/Farmácia/ Pharmacie/Apoteke
- Balneário Público/Public Shower/Duchas Públicas/ Douches Publiques/Öffentliche Dusche
- Museu/Museum/Museo/ Musée/Museum
- f lgreja/Church/Iglesia/Église/ Kirche
- Historical Building-Archiologia/
 Historical Building-Archiology/
 Edificio Histórico-Arqueología/
 Monument HistoriqueArchéologie/historische
 Gebäude-Archäologie
- тахі Тахі
- Autocarro/Bus/Autobus

- Barco/Boat/Barca/Bateau/Schiff
- (Comboio/Train/Tren/Train/Zug
- Assistência Bikes/Bike Repair/ Réparation Vélo/Fahrrad Reparatur
- Miradouros-Paisagem/
 Lookouts-Scenery/MiradorPaisaje/Belvédère-Paysage/
 Aussichtspunkt-Landschaft
- Biodiversidade-Natureza/
 Biodiversity-Nature/
 Biodiversidad-Naturaleza/
 Biodiversité-Nature/
 Biodiversität-Natur
- Vinicultura-Adegas/Viticulture-Wineries/Vinicultura-Bodega/ Viticulture-Cave/Weinbau-Weinkellerei
- Praias Fluviais-Piscinas/Fluvial
 Beaches-Swimming Pools/
 Playa de Río-Piscina/Plage
 Fluviale-Piscine/flusssträndeSchwimmbad
- Entidades Públicas/Public Entities/Organismo Público/ Organisme Public/öffentliche ämter

SOS - (112) - (117

www.caminhosdesantiagoalentejoribatejo.pt

www.visitalentejo.pt | www.visitribatejo.pt | www.visitportugal.com

The Itineraries

Two Paths to take full of countless pleasant surprises.



Central Path

440 km

Stages

- 1. Ameixial (Algarve) Santa Cruz
- 2. Santa Cruz Almodôvar
- 3 Almodôvar 🖸 Castro Verde
- 4. Castro Verde
 Messejana
- 5. Messejana Fornalhas Velhas
- 6. Fornalhas Velhas São Domingos
- 7. São Domingos Santiago do Cacém
- 8. Santiago do Cacém Roncão
- 9. Ronção 🖸 Grândola
- 10. Grândola Alcácer do Sal
- 11. Alcácer do Sal Casebres
- 12. Casebres Vendas Novas
- 13. Vendas Novas D Branca
- 14. Branca Santo Estêvão
- 15. Sto Estêvão Samora Correia
 Benavente
- 16. Benavente Muge
- 17. Muge Santarém
- 18. Santarém O Golegã
- 19. Golegã O Tomar (Center)

Central Path via Tagus 40 km

Stages

- 1. Alverca (Lisboa) Azambuja
- 2. Azambuja O Santarém

Central Path via Atlantic

Stages*

- 1. Castro Verde Ourique
- 2. Ourique Cercal
- 3. Cercal Santigo do Cacém
- * Digital format only.

Eastern Path

383 km

Stages

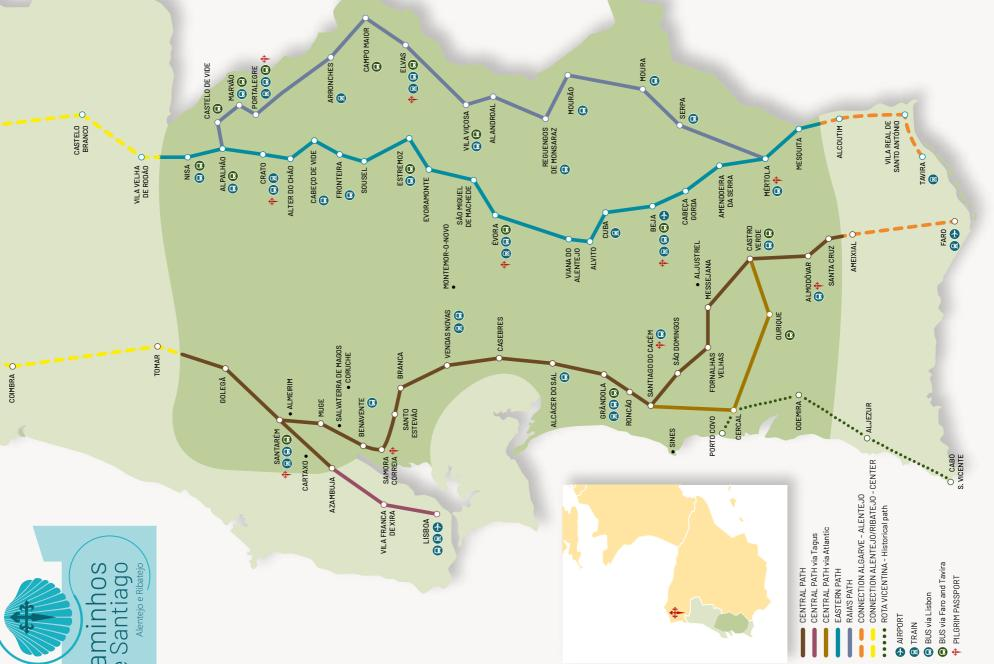
- 1. Alcoutim (Algarve) Mesquita
- 2. Mesquita Mértola
- 3. Mértola Amendoeira da Serra
- 4. Amendoeira da Serra O Cabeça Gorda
- 5. Cabeça Gorda O Beja
- 6. Beja 🖸 Cuba
- 7. Cuba Alvito Viana do Alentejo
- 8. Viana do Alentejo O Évora
- 9. Évora São Miguel de Machede
- 10. São Miguel de Machede DEvoramonte
- 11. Evoramonte Estremoz
- 12. Estremoz Sousel
- 13. Sousel Fronteira
- 14. Fronteira Cabeço de Vide
- 15. Cabeço de Vide Alter do Chão
- 16. Alter do Chão Crato
- 17. Crato Alpalhão
- 18. Alpalhão Nisa
- 19. Nisa Vila Velha de Rodão (Center)

Raia's Path

310 km

Stages (Municipalities)*

- 1. Mértola Serpa
- 2. Serpa Moura
- 3. Moura Mourão
- 4. Mourão Reguengos de Monsaraz
- 5. Reguengos de Monsaraz Alandroal
- 6. Alandroal Vila Viçosa
- 7. Vila Viçosa D Elvas
- 8. Elvas Campo Maior
- 9. Campo Maior Arronches
- 10. Arronches Portalegre
- 11. Portalegre Marvão
- 12. Marvão Castelo de Vide
- 13. Castelo de Vide Alpalhão
- * Digital format only.



WAYS GUIDE

Caminhos de Santiago

Alentejo e Ribatejo

Way

Central Eastern Way





Ameixial (Algarve) • Santa Cruz

1


stage

"... the traces identified witness the transit of pilgrims through the old roman route which crosses the Serra do Caldeirão in Santa Cruz de Almodôvar: formerly one of the most used routes in the connection between Algarve and Alentejo, from where arrived, in 1249, D. Afonso III, at the head of his army, to conquer Faro and Albufeira." (José António Falcão, "O Caminho e o Culto de Santiago no Alentejo Meridional", in No Caminho sob as Estrelas Santiago e a Peregrinação a Compostela, pp. 97-141)

Coming from Ameixial (Algarve), we enter Alentejo via overlying Ribeira do Vascão, a reverse route of the one once used by the Grandmaster Paio Peres Correia and his Knights of Santiago, integrated in the host of D. Afonso III, to conquer central Algarve.

Not only a strategic region for its importance as a place of passage between the Algarve and Alentejo, it was also the place where the terrible Remexido set the last bastion of King Miguel's guerrilla, which followed the civil war in the mid 19th century, leaving a trail of terror and violence that contributed to the exodus of populations.

With the "weight" of History hidden in each step of the Way, we leave behind the biggest slopes of Serra do Caldeirão and



we discover the valley of Ribeira do Vascão, a well-kept affluent of the Guadiana river, exuberant in biodiversity and freshness, even in Summer, inviting you to take a desirable break on the hidden pebble beaches.

On the way to Monte Branco, we witness the transition from the Mediterranean scrubland landscape, typical from Caldeirão, to the cork and holm oak forest, with some disperse olive groves, foreseeing the next wavy plain of Alentejo. A small orchard gave us the oranges that Mr. Diamantino and his wife, D. Maria José,

offered to us, with the modesty and satisfaction of those who live from earth's generosity, which has been providing for their subsistence for more than 80 years. The public fountains of Monte Branco remind us to refill the canteens before getting back on the Way in the direction of Santa Cruz, more exposed and dry at that time.

Three kilometers later, "fitted" on the landscape in an unusual place, the magnificent Igreja de Santa Cruz appears, bounded to the commendation of Mértola by the Order of Santiago. As

mentioned by José António Falcão, the grandeur of the church, rare in rural parishes, denotes its influence as a pilgrimage pole. The pilgrims' houses were contiguous and they would also go to an alleged sacred fountain that flows from a cliff nearby.

The whole is complete with the ruins of the chapels of São Bento and Nossa Senhora da Lapa... and with the "hole" in a slab nearby, which the people believe to heal headaches!...

Santa Cruz

This stage ends in the village of Santa Cruz, the first village of the Central Way in Alentejo, around 15 km after exiting Ameixial.

The visitor's accommodation is provided in social infrastructures managed by the Parish Council, which should be previously contacted for proper reservation. as well as a deserved visit to the church

The civil parish of Santa Cruz, in from 2011), is the first village of the municipality of Almodôvar, with an area of 123.82 km2 and around 650 inhabitants (data

the Central Way of the Caminho de Santiago Alenteio and Ribateio.

Church of Santa Cruz

The construction of this Manueline church is credited to the patronage by the family of D. Fernão Mascarenhas, a noble who received the commendations of the Order of Santiago in Mértola and Almodôvar in the transition to the 16th century. The coat of arms of Dona Violante Henriques, wife of D. Fernão Mascarenhas, is stored in the main chapel, framed by a Renaissance sgraffito. The church was bounded to the Order of Santiago since the beginning, as we can see by the cross in the main facade, above the temple's access portal, in the first keystone of the main chapel, which includes the cross with the two scallops, and the emblem of Santiago in the vestry's washbasin.



and also...

Spring Festival

The arrival of Spring is celebrated in Santa Cruz in March, at the Centro Cultural de Santa Cruz -Almodôvar



Choral Group "As Mondadeiras"

This group was born from the creation of the ethnographic parade held on

S. John's day in 1999, and its name came up because in ancient times the monda (weeding in Portuguese) was a job frequently done by the women of Santa Cruz parish.

Founded in June 23, 1999, this group is composed of more than ten elements and its hymn is "Nós somos as mondadeiras" ("We are the mowers").

They already hold a vast repertoire, with some preference for the music linked to Almodôvar's district, to country life and Cante ao Menino (typical singing style from Alentejo).

Ameixial (Algarve) Santa Cruz

stage



Distance 15 km Maximum altitude 421 m **Cumulative increase** 434 m Cumulative descent -534 m **Duration** 3h45m

Difficulty (0-5) 3



The Alentejo begins at the Ribeira do Vascão Alternatively, you can arrive there in other stream, but the traveler will probably come ways: from the Algarve, specifically from the village of Ameixial, where ends the previous stage of - Leaving Ameixial, where the previous stage, those who took the Path from Faro.

From here, the route stretches along pleasant Vascão, passing through Revezes village and trails between the successive hills until Ribeira do Vascão. We pass through the village of Revezes and continue along the valley to the old water mill called Cascalheira, for a total of - By the municipal road 1029, which connects about ten kilometers.

or crossed the pedestrian bridge next to the until the entrance to the Alentejo; mill, we continue straight through the Vascão valley until we reach the site of Monte Branco, where the friendly resident couple always that leaves the village of Santa Cruz in the welcomes the visitors!

- coming from Faro, ends, the route extends in easy trails to the valley of Ribeira do continuing to Cascalheira mill, for a total of about ten kilometers;
- Ameixial to Revezes, proceeding on a trail from there, intersecting with the Caminho Once we have dipped our feet in the stream Algarvio that will follow for three kilometers
 - Coming from the north, by the road direction of Alcoutim, Martim Longo and Cachoupo, taking the right on a nearby crossroad and following the signs of Cerro das Águias and Monte Branco do Vascão, on a dirt road. Arriving at Monte, the road gives easy access to the trail's beginning at the Ribeira do Vascão

TIPS

Always carry water, supplies, sunscreen, a hat, waterproof, comfortable shoes, and a map.

PUBLIC ENTITIES

- Santa Cruz Parish Council +351 963 713 025
- São Barnabé Parish Council +351 286 463 134

SUPPORT

- CTT Santa Cruz Post Office
- Boerderij Vakantie Portugal +351 962 344 843
- Santa Cruz: Café Colmeia do Vicente

POINTS OF INTEREST

- Santa Cruz Parish Church
- Vascão Stream

HEALTH

Dogueno Health Center (Santa Cruz)

WARNINGS

In Santa Cruz village there is no commerce to supply the traveler, and the only local coffee shop (A Colmeia do Vicente, D. Paula, Phone No., 965 836 403) should be contacted before the start of the day so that they can be prepared to serve meals to those who will spend the night there. Prior contact is also essential with the parish council, Junta de Freguesia (Phone No. 286 453 119, from 8.30am to 4.30pm, or President of the parish council, Mr. Eduardo Gonçalves, Phone No. 963713025), so that you can arrange accommodation and any other support you may need. All the usual resources for supply and continuation of the trip can only be found at the end of the next stage, in Almodôvar.

USEFUL CONTACTS

GNR - Almodôvar Territorial Station:

+351 286 660 051

www.visitalentejo.pt www.visitribatejo.pt www.caminhosdesantiagoalentejoribatejo.pt

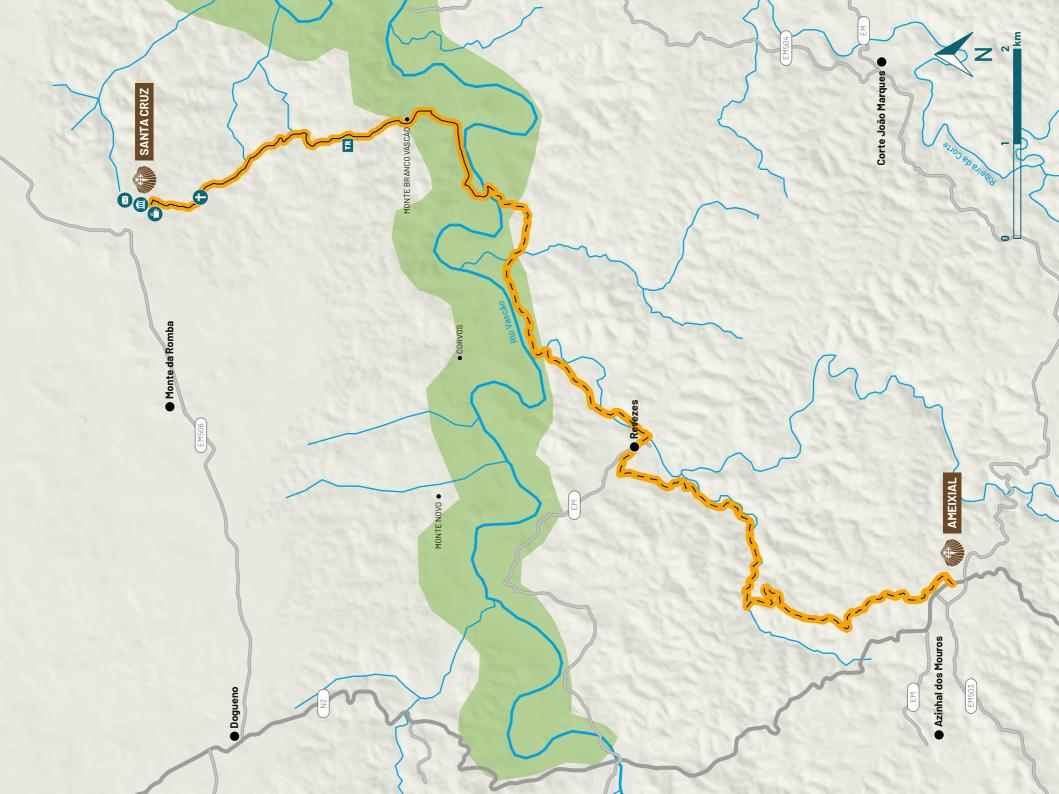


CODE OF CONDUCT

Do not leave the marked and signaled route. Do not approach cliffs. Pay attention to the markings. Do not dispose of organic or inorganic waste during the trail, take a bag for this purpose. If you see garbage, collect it, help us to keep the Paths clean. Beware of livestock, don't bother the animals. Leave Nature intact. Do not collect plants, animals or rocks. Avoid making noise. Respect private property, close gates and barriers. Don't light fires and be careful with cigarettes. Do not vandalize the Paths signage.



In urban areas of the route, the signage marks are for pedestrians only. Other means, such as cycling, should respect traffic signs.



Santa Cruz O Almodôvar

2

stage

When we leave Santa Cruz the landscape changes. In front of us lies now, far out of sight, the soft relief of the undulating plain of Baixo (Low) Alentejo. The views widen and a quiet stage is foreseen, conducive to contemplation.

Extensive crops are found in non-fenced properties, as rarely seen in the Alentejo, framed by magnificent secular holmoaks, cork-oaks and tame pine plantations. Throughout the four seasons the landscape takes on different shades, during spring it explodes in a profusion of colors, of flowering herbs and shrubs, and in the autumn it is no less impressive when, just after the first rains, a vivid green cover appears on the thick red earth.

It is also the domain of grazing, where the so-called "Campos de Ourique" begin, which welcomed the ancestral annual transhumance, traveling hundreds of kilometers from Serra da Estrela. We often cross with flocks of curious sheep, whose calves approach without fear, to the traveler's delight.

Almodôvar

This second stage ends in Almodôvar, village, and county, which offers numerous cultural, gastronomic and tourist attractions in general. Due to its strategic location between the Alentejo and the Algarve, until

the middle of the last century, Almodôvar was an important commercial warehouse and a center of artisans, dedicated to an immense variety of arts and crafts, where the cobblers dominated (see the huge sculpture in homage to the cobbler by Aureliano Aguiar, in the Rotunda do Sapateiro roundabout).

In the origin (1239), the forest of Almodôvar was the western limit of the possessions that the Order of Santiago had in Mértola. The village only had regional centrality from 1285, date of the first charter of Almodôvar, donated by King D. Dinis. From 1297, the town was integrated into the Order of Santiago, which established a commendation here until the end of the 18th century. Land of viola campaniça (guitar) and cante alentejano (local singing style), Almodôvar is still a center of traditional footwear manufacture



Cobres bridge and well

It is possible that the bridge has a Roman origin since Almodôvar was implanted in the proximity of an old imperial road that linked Alcácer do Sal to the Algarve. The current configuration of the bridge is medieval, as indicated by its structure. The first reference is from 1375 and, until the road uprising in the 19th century, it was the departing point from Almodôvar to the south and arrival point for those coming from the Algarve or from Mértola. The access to the center would follow the current Rua da Ponte Romana.

Convent of Nossa Senhora da Assunção

The Franciscan monastery of Our Lady of Assumption had its origin in a small hermitage, which already existed in 1630. Half a century later, by the patronage of Fernando Guerreiro, a man of local prestige who was buried in a flat grave in front of the main altar of the convent church, the constitution of a convent was promoted, the only in the history of Almodôvar.



Main Church of Santo Ildefonso

The Main Church of St Ildephonse already existed in 1320, but the present majestic church-hall look dates from a complete reconstruction, which took place at the end of the 16th century under the design of the royal architect Nicolau de Frias. The commission was from the Order of Santiago, whose local commander in 1592, D. Diogo de Castro, ordered the work to be completed.

Main Church of Rosário

An outwardly modest building, its interior is a real catalog of devotions, considering the quantity and quality of the mural painting which, at the beginning of the 18th century, was applied to the side walls. Among the many saints represented, a painting depicting Santiago as Matamouros (Moor-Slayer) stands out: on horseback, with his drawn sword and shield with the Order of Santiago cross, fighting the infidels without mercy.



and also...

Medieval Market of Almodôvar – April FACAL (Arts and Culture Fair) – July Mushroom and Arbutus Fair – November Southwest Writing Museum

The Southwest Writing Museum reflects the starting point for the understanding of history and shows the ancestral way used to communicate.by the inhabitants of this territory for more than 2500 years. The exhibition presents, in a didactic, functional and aesthetic way, the evolution of spelling and written

knowledge, where it is possible to contemplate stone steles engraved with the oldest writing of the Iberian Peninsula.



Santa Cruz O Almodôvar



stage



Distance 20 km Maximum altitude 331 m **Cumulative increase** 372 m Cumulative descent -399 m. **Duration** 5h00m

Difficulty (0-5) 3



yet to be discovered, and was rebuilt.

About halfway through the stage, we pass The Path leads to road 267 and is signposted at Monte João Dias, where the few residents to follow on the left, entering the village by welcome us with sympathy and share with the new bridge over the Ribeira de Cobres us the little they have at their disposal. and following until the Igreja Matriz de From now on we follow an old road, now Almodôvar (Main Church). However, if you reopened until we cross the river and travel want to have the experience of crossing the another 3 km to the village of Guedelhas for old bridge (medieval but built on the site of a coffee or something more substantial.

and then turns right onto the new rural Igreja Matriz. path towards Monte de Pero Guerreiro (the

Few farms and hills of stone and mud, some toponymy revealing the historical roots). in complete ruin, attest to the dispersed Then, from hill to hill, including a "molhahuman occupation, especially for agricultural pés" (foot-wet), if there is enough water, in support of the owners and workers living in the crossing of the Oeiras stream (Moinho do Almodôvar and other surrounding villages. In José Caetano), we get close to Almodôvar. the "Dadorde" area we discovered that it was Turning a final hill, Almodôvar appears as after all the place of the Quinta "Da Ordem" a shining white oasis, set in the valley of (of Santiago), now partially recovered for the Ribeira de Cobres, and as we go down leisure accommodation. Recently, a metallic we accelerate our enthusiastic pace with wayside cross was found there, where the prospect of a tastier meal or a more probably many other historical remains have comfortable sleep than those we've had in the last two days.

another one of Roman origin), you should turn right and left again at about 100 meters. After Guedelhas, the Path intersects with Once you have crossed the bridge, you will the only stretch of road (2 km) of the stage have no difficulty in finding your way to the

TIPS

Always carry water, supplies, sunscreen, a hat, waterproof, comfortable shoes, and a map.

PUBLIC ENTITIES

Almodôvar City Council +351 286 660 600

Almodôvar e Graça de Padrões

Parish Councils +351 286 662 563

SUPPORT

CTT – Almodôvar Post Office

7 Tourism Office and Internet Space

POINTS OF INTEREST

Nossa Senhora da Conceição Convent

Santo Ildefonso Main Church

Nossa Senhora do Rosário Parish Church

Santa Cruz Parish Church

Southwestern Writing Museum

Severo Portela Municipal Museum

Manuel Vicente Guerreiro Ethnographic and Archeological Museum

WARNINGS

Between Santa Cruz and Almodôvar, you won't find any supply or support point, with the exception of the hospitality of the Monte João Dias residents and Café Sequeira in Guedelhas (Tel. 286 662 430). So you should go prepared with whatever you think is convenient for the stage extension. The coffee shop can prepare meals if previously indicated.

USEFUL CONTACTS

Almodôvar Fire Department: +351 286 660 140

GNR - Almodôvar Territorial Station:

+351 286 660 051

HEALTH

Almodôvar Health Center +351 286 660 200

Pharmacy

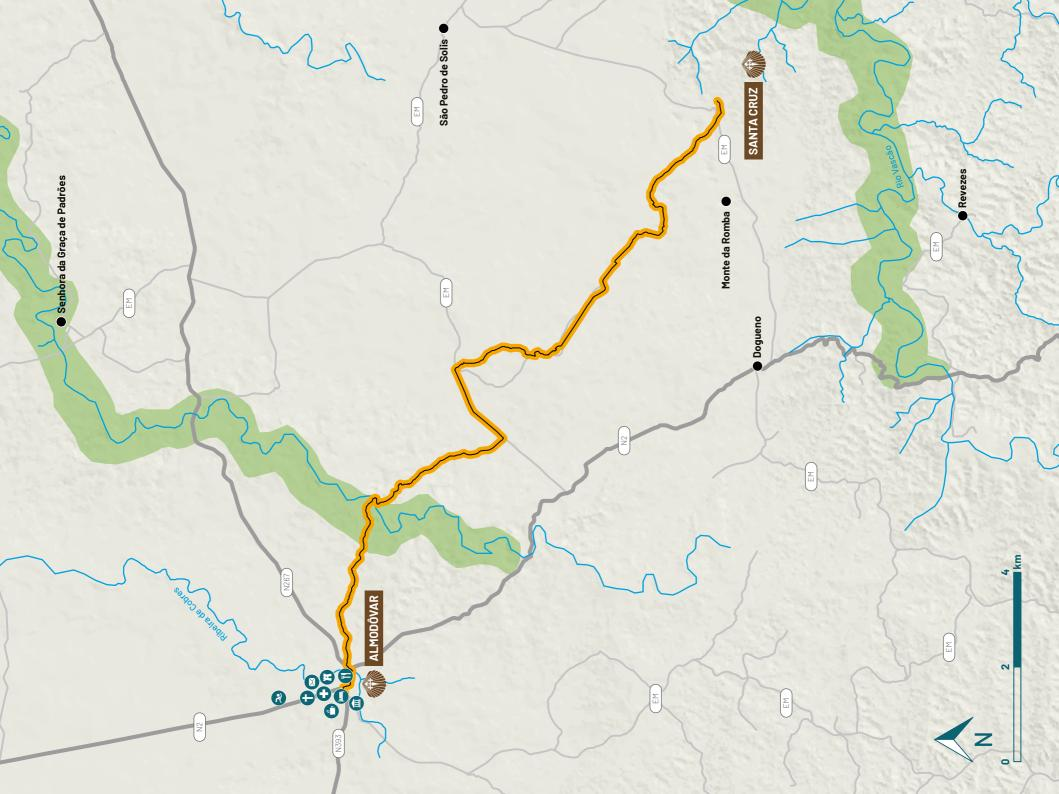
www.visitalentejo.pt www.visitribatejo.pt www.caminhosdesantiagoalentejoribatejo.pt



CODE OF CONDUCT

Do not leave the marked and signaled route. Do not approach cliffs. Pay attention to the markings. Do not dispose of organic or inorganic waste during the trail, take a bag for this purpose. If you see garbage, collect it, help us to keep the Paths clean. Beware of livestock, don't bother the animals. Leave Nature intact. Do not collect plants, animals or rocks. Avoid making noise. Respect private property, close gates and barriers. Don't light fires and be careful with cigarettes. Do not vandalize the Paths signage.





Almodôvar O Castro Verde

stage





Castro Verde was originally a small village in the immense fields of Ourique, as this part of Baixo (Low) Alentejo was known in the 13th century. The strategic location on the regional road network led to its elevation as a municipality and as a commendation of the Order of Santiago.

It was also the destination of the transhumance from distant places, such as Serra da Estrela. and considerable herds living in the vast plain extending to the south of the village of Entradas would arrive seasonally to the region. In the 16th century, the Order of Santiago was the largest owner of the urban center, since the large barn where King D. Sebastião was lodged in 1573 was attached to the houses of this Order. Land of miners and agricultural and breeding workers, Castro Verde is the homeplace of the main group of cante alentejano, the Ganhões, formed in 1972 by former workers in the

wheat plains. We can feel the presence of the Order of Santiago in the royal basilica of Castro Verde, built in 1718, it replaced the local parish church and is a magnificent baroque monument from the time of D. João V. One of the most important azulejo (typical Portuguese tiles) collections of Alentejo is conserved in its interior, signed by the master PMP from Lisbon and dated



Chapel of Nossa Senhora dos Remédios

Initially consecrated to the Wounds of the Redeemer, the church became known as Our Lady of Remedies, due to miracles operated by an image of the Virgin offered in 1630 by a faithful devotee. The primitive construction of the building is legendarily related to a vow made by D. Afonso Henriques after the victory in the battle of Ourique, reason why the paintings that decorate the ship, authored by the painter Diogo Magina, portray the successes of the first Portuguese king in that battle.

c. 1730. The nave panels were dedicated to the events of the Battle of Ourique (July 25, 1139). And, although the exact location of this battle is unknown, a strongly rooted tradition situates it in São Pedro das Cabecas, southeast of Castro Verde. For D. Afonso Henriques' victory over an army of five Moorish chiefs, the main military success that contributed to the independence of the kingdom of Portugal, the apparition of Christ to the future Portuguese monarch on the eve of the battle was essential. The episode is depicted in the ceiling of the basilica nave

The six lateral compositions of the chancel portray episodes of Santiago's life, finally concluding the relationship between the success of Ourique and the day the battle took place: July 25, 1139, St James' day. Found in the village of Casével, this medieval head-reliquary was part the treasure of the Byzantine princess Vataça de Lascaris, the handmaiden of Queen Isabel de Aragão and lady of Santiago do Cacém, where she also promoted important works. Probably of Aragonese manufacture, it was used for the cult until the end of the 17th century, when the reliquary was still transported to the fields of Casével, to bless the cattle concentrated in the immense pastures.





Obelisk allusive to the **Battle of Ourique**

Raised in 1792 by the then royal ombudsman of the region of Castro Verde, the obelisk shows the effigy of the gueen D. Maria I and an inscription referring to the apparition of Christ to D. Afonso Henriques on Battle of Ourique. The monument was destroyed by a cyclone in 1804 and was only reinstated in the space facing the City Council of Castro Verde in 1960

and also...

Castro Festivities - lune Castro Fair

one of the most important events of the social,

economic and cultural life of the county of Castro Verde. The tradition here is still the same and the fair It was instituted by Filipe II in 1620 and soon became takes place every October, according to the popular saying "As sure as the Feira de Castro."

Almodôvar O Castro Verde

stage



Distance 30 km Maximum altitude 303 m **Cumulative increase** 476 m Cumulative descent -519 m **Duration** 8h30m Difficulty (0-5) 4



From Praceta do Poço de Beja square, we and, through the cemetery street, we head to We follow the Path for another 3 km and existence. stay parallel to Corte Zorrinha, a small cluster of houses. But the stage is long, 30 km, a We walk down the hill towards the railway respectable distance that doesn't augur well line, which we pass through in an uneven for an easy day. So, we'll have to focus on tunnel. Always accompanied by sheep reaching Castro Verde or, alternatively, decide flocks, we arrive at Monte da Filipeja, where since now to calmly enjoy the experiences we should know about the possibility of offered by the Path and spend the night meeting some shepherd dogs at large. in the village of Rosário, at half distance. We turn to the right, pass the lock gate Mountains in ruins and others in activity arise and we keep on opening and closing wire in an extensive, rural landscape without any gates that are essential to condition the shade points, where cereal fields coexist with herds' movements and ensure the pastures olive groves, scattered holm oak and cork oak rotation. forests, pastures, and even vineyards. The village of A-dos-Neves appears in the perfect We cross the stream over a passageway in time, either for a light rest or even to cool off solid stone slabs and follow the olive grove on hotter days.

After 3.5 km, we arrive in Rosário, already in the left, we note an old property, the "Horta the municipality of Castro Verde. We follow da Ordem" (Order's Garden), which proudly Rua do Lavadouro, cross the N2 national road displays the initial "S" of Santiago at the

leave Almodôvar through the Antiga Estrada Castro Verde on a track road. We flank the de Ourique (Old Ourique Road). The asphalt old manganese and iron mines of Ferragudo doesn't last long, giving way to the macadam but, with the construction of a private house at the intersection to access Monte Fernão on the site, this important mining point goes Dias, which is worth a visit if there is time. unnoticed to those who aren't aware of its

to the rural road that will take us to one of the Castro Verde entrances. In between, on to the right on the roundabout and walk up Rua of the Igreja das Chagas do Salvador (Church of dos Ciprestes. Then we follow Rua Dr. António the Savior's Wounds), next to which the Tourism Francisco Colaço, continuing to the left through Office is located.

front gate. Through Rua do Cemitério, we turn Rua D. Afonso Henriques. The stage ends in front

TIPS

Always carry water, supplies, sunscreen, a hat, waterproof, comfortable shoes, and a map.

PUBLIC ENTITIES

- Castro Verde City Council +351 286 320 700
- Rosário Parish Council

SUPPORT

- CTT Post Office
- TAXI Táxis
- Supermarket

POINTS OF INTEREST

- Misericórdia Church
- Casével Main Church
- Chagas do Salvador/Nossa Senhora dos Remédios Church
- Nossa Senhora da Conceição Royal Basilica
- São Pedro das Cabeças Hermitage

- São Miguel Casével Hermitage
- R São Sebastião Hermitage
- Obelisk in memory of the Battle of Ourique

HEALTH

- Castro Verde Health Center +351 286 320 140
- Pharmacv

USEFUL CONTACTS

Castro Verde Fire Department: +351 286 320 020

GNR - National Republican Guard: +351 286 320 080

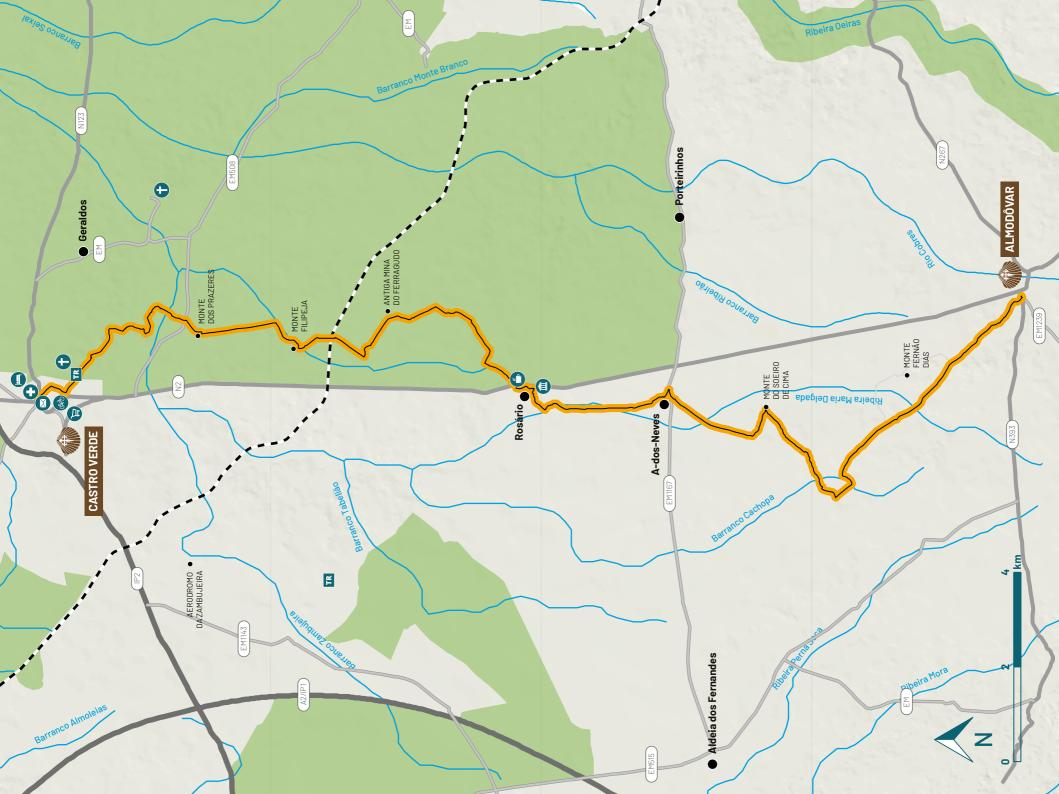
www.visitalentejo.pt www.visitribateio.pt www.caminhosdesantiagoalentejoribatejo.pt



CODE OF CONDUCT

Do not leave the marked and signaled route. Do not approach cliffs. Pay attention to the markings. Do not dispose of organic or inorganic waste during the trail, take a bag for this purpose. If you see garbage, collect it, help us to keep the Paths clean. Beware of livestock, don't bother the animals. Leave Nature intact. Do not collect plants, animals or rocks. Avoid making noise. Respect private property, close gates and barriers. Don't light fires and be careful with cigarettes. Do not vandalize the Paths signage.





Castro Verde O Messejana



In one of the poems from his work Ode to Alentejo, Miguel Torga wrote "Alentejo, Alentejo, Vastness of Portugal, Future, Continental! Plowed land that I see, being sea but without salt". This "sea" may well be the immense territory named "Campo Branco", called "de Ourique" in the 16th and 17th centuries when it was the destination for the winter pastures of the big flocks coming from Serra da Estrela, and therefore the phenomenon of transhumance strongly marked the county. This region is the most important cereal-growing area of Portugal, resulting from the extensive cultivation of cereals, and the existence of

many species of birds with unfavorable conservation status depends on it. It is the particular case of the bustard, the heaviest bird of the European continent. whose observation, especially in the months of March and April, moves thousands of people every year to the Environmental Education Center of Vale Gonçalinho, a farm acquired by the NGO Liga para a Protecção da Natureza (League for Nature's Protection).

Messejana is our destination. There we find the ruins of a castle, evoking the importance of this old medieval county, which was the seat of the Order of Santiago

commendation since, at least, the reign of D. Dinis. The locality has its origin in the Arabic word masjanâ, which means prison or imprisonment. A Christian Gothic castle, which was built around 1288, succeeded the fortified redoubt built by the Muslims. The village had been conquered by the troops of D. Sancho II in 1235. Located at the highest point of the village, of this former fortress only remains part of the tower used to defend the access to the enclosure. Implanted on the slopes of the castle, now in a slightly peripheral position in relation to the village, the current configuration of the Igreja de Nossa Senhora dos





Remédios dates back to an extensive renovation in the 18th century. Despite being discreet, it is a compact and vertical church, worthy of a seat of commendation from Santiago of the south of the country.

Contrary to the ruined medieval nucleus, the Praça 1.º de Julho

square concentrates the main buildings of the village. The pillory illustrates the importance of the locality in the 16th century when it received a new charter from D. Manuel I in 1512. The Igreja da Misericórdia was built in 1570, and inside it subsistsna Mannerist painting representing the Pentecost, the moment

when the apostles gained the ability to speak the various languages of the earth, essential knowledge for the sermons they subsequently undertook. The clock tower is annexed to the former City Council and marked, for centuries, the daily life of the local inhabitants with the sound of its bell

and also...

Annual Fair - June

Nossa Senhora da Assunção Fair – August Ethnographic Museum of Messejana

Located in one of the oldest buildings of Messejana, in the historical center of the village, the Ethnographic Museum can be considered the lounge of this land. It has 12 rooms reproducing an old sale, a classroom and several dependencies of typical Alentejo houses, from the most modest to the most well-to-do. It also exhibits objects such as the pitchers of Francisco Bartolomeu, the last water-bearer of Messejana.



Castro Verde O Messejana



stage



Distance 29 km Maximum altitude 256 m Cumulative increase 382 m Cumulative descent -430 m **Duration** 8h30m Difficulty (0-5) 4



We leave Castro Verde for another extensive glued to the interior of the silver, an authentic which is always difficult to obtain due to the to it in protecting the cattle. high demand of Aljustrel mine workers.

We pass the village of Almeirim and travel the old Casével railway station, on a practically about 1 km by road before turning to a dirt deserted rural road. From now on we have track on the left, where the sign indicates the 10 km of rural roads until Messejana, almost Herdade de S. Miguel. Before that, we also always between property fences, without any pass a green gate that gives access to the path relevant stories. At some point we'll find the leading to Fonte dos Milagres, whose waters, national road 263 but, immediately, we make for public use, are credited with exceptional the shift to the left in the direction of Monte benefits. We surround the estate, passing by das Muralhas, passing all the gates interposed a rural dam and enter Casével, passing the to us. Finally, we cross a viaduct over the roundabout that bears an original metallic motorway and see the village of Messejana. sculpture in honor of Cante Alentejano, and We arrive at the central square and are turning right onto Rua de Castro Verde. We welcomed by the church of Misericórdia, can't miss the opportunity to visit the main one of 11 churches that the village used to church, built on another older temple. Here, have. The Praça de Touros (bullring) is on the a strange silver relic was found, representing right, behind the houses. The bullfighting was

stage, along 29 km, until Messejana. Initially, human skull. At the time, the local people we cross the Campo Branco (White Field) remembered the ancestral memories and through successive estates dedicated to had no doubt that it was the holy head of São cattle raising. At this time, or even earlier, Fabião (St Fabian), the Pope martyred in the it is advisable to call the only existing 3rd century by the Empire of Rome, which for accommodation unit in Messejana, or the centuries remained in the church of Casével Parish Council, to ensure an overnight stay, and was venerated for the powers attributed

After lunch, we continue our journey towards a head of human scale, but carrying inside, already traditional in 1573, when D. Sebastião

On the top, the main church and the ruins of the central square, to find out what Messejana the castle, built in 1288, persist, but now only reserves for us. with vestiges of a tower wall. It's time to go to

was here, three bullfights being held in four days. the Junta de Freguesia (Parish Council), also in

TIPS

Always carry water, supplies, sunscreen, a hat, waterproof, comfortable shoes, and a map.

PUBLIC ENTITIES

- Messejana Parish Council +351 284 655 148
- Aljustrel City Council +351 284 600 070

SUPPORT

- Bank/Cash Dispenser
- CTT Messejana Post Office
- Supermarket
- Quinta da Cerca +351 936 119 626
- Casa das Romãs +351 932 950 028

POINTS OF INTEREST

- R Nossa Senhora da Assunção Hermitage
- Santa Maria Main Church
- Misericórdia Church
- Town's Pillory

- Ancient Manor of the family Velho da Costa
- Ancient Castle of Messejana

HEALTH

Health extension of Messejana

- (Aljustrel Health Center) +351 284 655 147
- Pharmacy

USEFUL CONTACTS

Aljustrel Fire Department: +351 284 600 130 GNR - Aljustrel Territorial Station:

+351 284 600 010

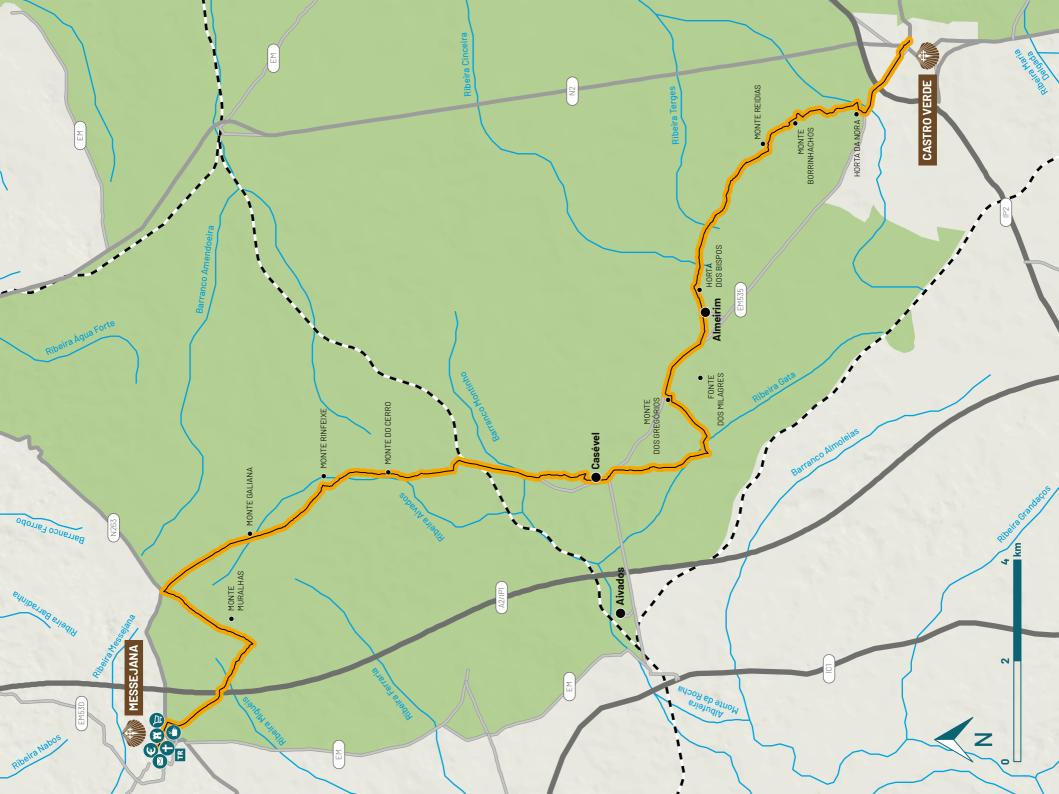
www.visitalentejo.pt www.visitribatejo.pt www.caminhosdesantiagoalentejoribatejo.pt



CODE OF CONDUCT

Do not leave the marked and signaled route. Do not approach cliffs. Pay attention to the markings. Do not dispose of organic or inorganic waste during the trail, take a bag for this purpose. If you see garbage, collect it, help us to keep the Paths clean. Beware of livestock, don't bother the animals. Leave Nature intact. Do not collect plants, animals or rocks. Avoid making noise. Respect private property, close gates and barriers. Don't light fires and be careful with cigarettes. Do not vandalize the Paths signage.





Messejana O Fornalhas Velhas

5

stage



The village of Fornalhas Velhas, located in the fertile fields of Vale de Santiago, between the rivers Sado and Campilhas, was, as the name suggests, the property of the Order of Santiago. Besides, it belongs to the Vale de Santiago, a town that owes its name to the fact that this stretch of territory, initially linked to Santiago do Cacém, was also owned by the Order of Santiago.

Vale de Santiago is a Portuguese parish in the municipality of Odemira, with an area of 59.24 km2 and about 551 inhabitants.

Being an old village, Vale de Santiago presents a beautiful route of narrow, whitewashed streets, keeping its traditional architecture intact.





The Igreja de Santa Catarina deserves a visit, as well as the fountain of Nossa Senhora da Luz. Another site of this commune worth mentioning is the hill of Columbais, where it is said that Christopher Columbus was born.

Monte da Comuna is also noteworthy, where a group of anarchists, led by António Gonçalves Correia, created the so-called "Comuna da Luz", which led to the uprising of the rural workers of Vale de Santiago in the crisis of 1918. "Comuna da Luz" is also associated with the death of Sidónio Pais. The assassin of the then President-King was José Júlio da Costa, an agrarian from Garvão, who served as a mediator between the authorities and the rioters of Vale de Santiago.

St Catherine is the patron saint of the parish, honored at the religious festival of November 25. The annual fair of Santiago de Chile is held on the last Saturday of August and on the first Sunday of September in Fornalhas Velhas.

Just like the village, the old castle illustrates the former uses of Ribeira de Campilhas valley, promoted by the Order of Santiago. In this place, a rudimentary military structure was erected, of which no traces remain. The toponym ensures the antiquity of the place, now transformed into an agricultural farm, and its relevance as a dominant point on that affluent of the Sado river.

Messejana O Fornalhas Velhas





Distance 23 km Maximum altitude 198 m Cumulative increase 290 m Cumulative descent -397 m **Duration** 5h45m Difficulty (0-5) 3



Before leaving for today's stage, we should irrigation channel of Alto Sado, already in the check the availability of accommodation municipality of Ourique. and food in Fornalhas Velhas, since this village where we plan to end the day is Through the tunnel under the IC1 road, we not yet prepared to receive many travelers advance towards Torre Vã, where we are simultaneously.

Quinta da Cerca, entering immediately after was a place of great importance in Roman a dirt track towards Aguentinha do Campo, times. Traces of an old villa and a dam have a hill with agricultural activity, rural tourism been found here. services, and equestrian activities. Beside it is Shortly after Torre Vã, we are on the Sado the Herdade de Buena Madre, where mineral waters, much appreciated in the region, used closer to the railway line, which we will also to emerge.

Wavy lands, with cistus, olive groves, and 6 km through cultivated fields and pastures diverse cultures, but always with dominant until we reach the village of Fornalhas Velhas, cork oak forest. Here and there other hills, a in the municipality of Odemira. dam, horses, cattle, and in 7.5 km we reach the village of Elvas. Time for a coffee and We enter through Rua 25 de Abril directly to we continue up the hill towards Monte do the crossroad where we find Café O Jorge, and Cerro, from where you can enjoy a beautiful ask for the installations of the Centro Sócioview over the green valleys, created by the cultural or for Monte do Marmeleirinho, the streams descending from the plateau. We will only places with accommodation prepared follow this descent and then pass over the for travelers.

surprised by the silhouette of an old building of great dimensions, surrounded by several We leave Messejana through the back of others of farm and housing use. This estate

> riverbed, which we cross to the other bank, cross using the viaduct. Soon after, we enter, on the right, on a side road and walk about

TIPS

Always carry water, supplies, sunscreen, a hat, waterproof, comfortable shoes, and a map.

PUBLIC ENTITIES



Vale Santiago Parish Council +351 283 691 327

SUPPORT



Herdade do Marmeleiro +351 934 533 485

USEFUL CONTACTS

WARNINGS

For questions related to accommodation, please contact the parish council.

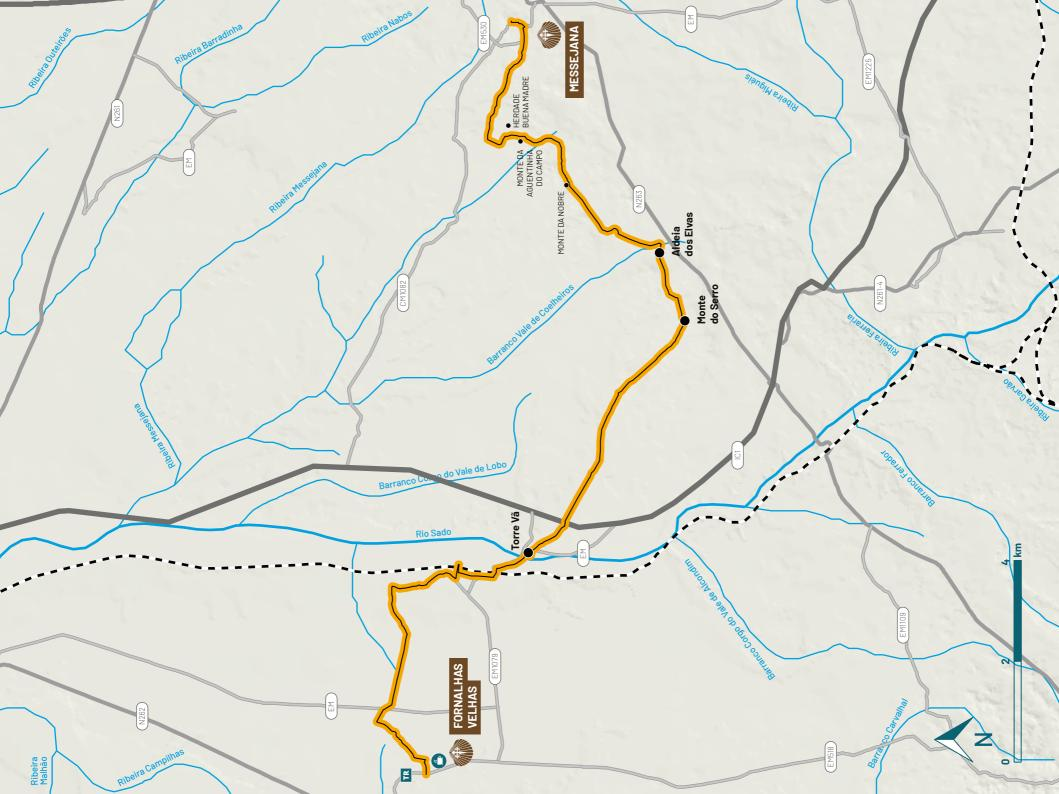
www.visitalentejo.pt www.visitribateio.pt www.caminhosdesantiagoalentejoribatejo.pt



CODE OF CONDUCT

Do not leave the marked and signaled route. Do not approach cliffs. Pay attention to the markings. Do not dispose of organic or inorganic waste during the trail, take a bag for this purpose. If you see garbage, collect it, help us to keep the Paths clean. Beware of livestock, don't bother the animals. Leave Nature intact. Do not collect plants, animals or rocks. Avoid making noise. Respect private property, close gates and barriers. Don't light fires and be careful with cigarettes. Do not vandalize the Paths signage.





Fornalhas Velhas O São Domingos

stage

We evoke the history of Vale de Santiago, which tells us that during the crisis of 1918, the rural workers of the region united in rebellion and began the first anarchist commune there. They became vegetarians and naturists, devoted to agriculture and shoemaking. However, it didn't last long, as they were subjected to police persecution and repression, and accused of encouraging the rural strikes that occurred after that

Much older is the parish church of São Domingos, built in the late Middle Age, when the village was a chaplaincy of the Order of Santiago, but preserving still a holy water sink from the Manueline era. A simple temple, typical of rural and peripheral territory, its construction was determined by functional values, enriched in the 17th and 18th centuries with altars and devotional images, and later, a bell tower in the 20th century.

As it suggests, São Domingos got its name from a saint. An old legend tells that some local inhabitants used to worship an image of St Dominic, in an undetermined place on the south side of São Domingos stream. As they wanted to build a chapel on the opposite side of the margin, they would bring the image to the desired place, but the next morning the image insisted on miraculously appearing in the original place. That's why both



the church and the village have which ceased activity in 1982. (Flour Museum), which opened the present implantation.

After a period of decadence, the monumental ensemble was much of the industrial material In São Domingos there is also used for local accommodation. previously used in the factory. the old grinding mill of José Part of the project was converted Mateus Vilhena, built in 1925, into the Museu da Farinha

its doors in 2014 and restores



Fonte Cerne Dam (Serne)

With an area of 105 hectares, the dam of Fonte Cerne was designed in 1973 and built in 1977, to exploit the flow of the Vale Diogo stream. The embankment wall has a height of 18 meters. It is a secondary dam, with a local irrigation system, although today it is more suited for leisure zone.

and also...

Farinha Museum

element of the rural and industrial heritage that is striking for the Alentejo region. It is located in the old Grinding Factory, which worked until 1982 and where

Opened in 2014, the Flour Museum presents an you can see part of its equipment, most of it built in wood. From the harvest to the bread, this museum depicts the cycle of this food, which is part of the base of the Portuguese diet.

CENTRAL PATH stage

Fornalhas Velhas O São Domingos



Distance 20 km Maximum altitude 110 m **Cumulative increase** 214 m Cumulative descent -223 m **Duration** 5h00m

Difficulty (0-5) 3



We proceed until the end of Rua 25 de Abril road a little further on, as soon as we enter and continue straight ahead, on a dirt track the municipality of Santiago do Cacém. flanked by eucalyptus trees that ensure the shade. Following the signs, we enter through The large road allows us to have good a metallic gate in the beautiful property of panoramic views of the entire surrounding Monte Novo das Fornalhas and go down region, particularly when we approach the the hill overlooking a dam on the right side. Monte dos Alhos dam, where we watch the We pass over a stream and do not give in to virtuous aerial dances of thousands of birds the immense mud that accumulates next to from different species. On the north side of the ETAR (Wastewater Treatment Plant). Less the dam, there is also a vast plantation of than 1 km later, between flocks of sheep and stone pines on a bright green carpet, which cultivated plots, we arrive at a road (N262).

uncharacteristic place of Castelo Velho, installations of Monte dos Alhos, on which location of ancient fortified prehistoric we take the route on the left. After 2.5 kms, settlements, where later was installed a small we turn left again to follow through Foros rural castle of the Islamic Period, which the da Casa Nova. We take a break at the coffee Order of Santiago took advantage of. Towers, shop A Paragem, the only one in the village hills and castles were very common in the that also prepares lunches, which comes in territory of Odemira, for defense during the handy!... endless wars and alternate conquests of bastions, from the 8th to the 12th century, With the stomach ready for the last effort in this border area between the territories until São Domingos, we enter through lands of Portuguese Muslims and Christians. Once where the agricultural activity has lost space, again we curve to the right, to another mainly giving place to the eucalyptus, cork asphalted branch, which passes the macadam oak, and holm oak forests, more or less

adds a beautiful frame to this unexpected corner. We pass over the dam wall and find We turn left and then right, pass the a curve on an asphalt road, surrounding the

organized, along the 6 km that separate us from Museum), located at Rua 1° de Maio. Situated the stage end. We cross the village towards the in an old milling factory, it exposes most of the Junta de Freguesia (Parish Council), located in the industrial material used in the factory, which same square, Largo 25 de Abril, as the old and closed in 1982. In the main church, built when simple church that exists there, and where we the town belonged to the Order of Santiago, we consider today's route to be finished. Here, in São discovered a Manueline baptismal font. Domingos, we visit the Museu da Farinha (Flour

TIPS

Always carry water, supplies, sunscreen, a hat, waterproof, comfortable shoes, and a map.

PUBLIC ENTITIES

São Domingos and Vale de Água Parish Councils +351 269 903 158

SUPPORT

- Bank/Cash Dispenser
- São Domingos Post Office
- Papelaria Joaninha (stationery shop)
- Supermarket
- Public Shower
- Monte da Garrocheirinha +351 269 909 213/+351 937 755 990
- Monte Xisto Hotel Rural **** +351 269 900 040/+351 939 221 386

POINTS OF INTEREST

- Campilhas Dam
- **1** São Domingos Church
- M Flour Museum

USEFUL CONTACTS

WARNINGS

For guestions related to accommodation, please contact the parish council.

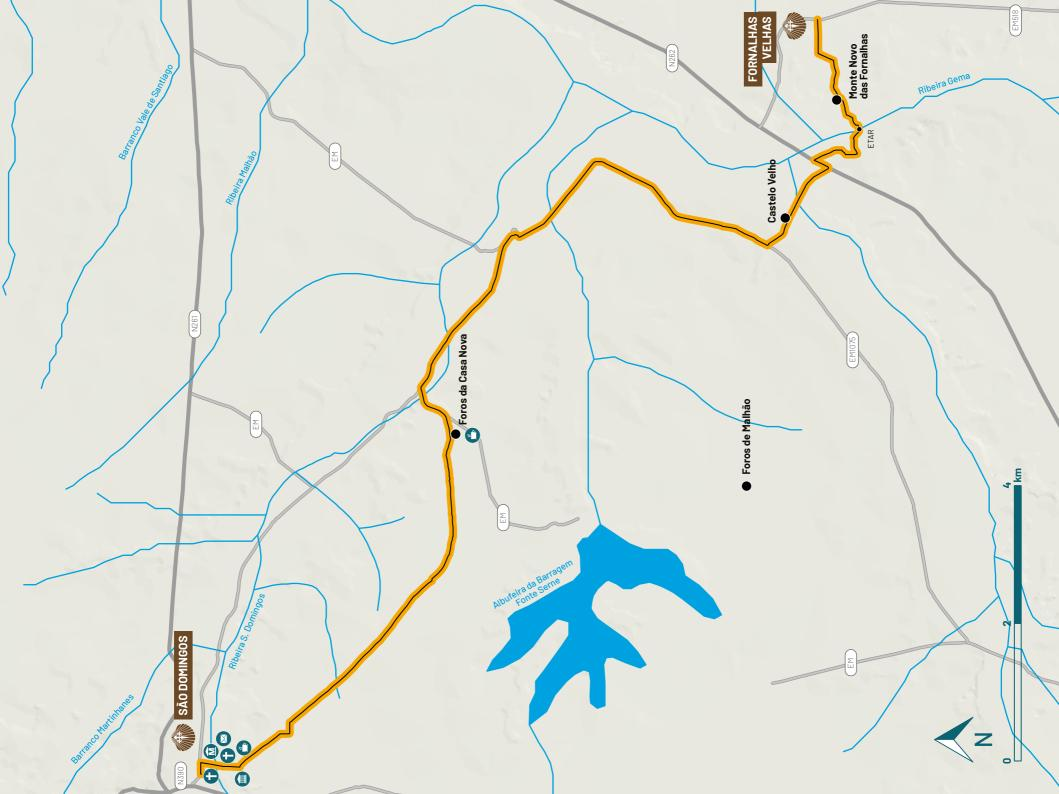
www.visitalentejo.pt www.visitribatejo.pt www.caminhosdesantiagoalentejoribatejo.pt



CODE OF CONDUCT

Do not leave the marked and signaled route. Do not approach cliffs. Pay attention to the markings. Do not dispose of organic or inorganic waste during the trail, take a bag for this purpose. If you see garbage, collect it, help us to keep the Paths clean. Beware of livestock, don't bother the animals. Leave Nature intact. Do not collect plants, animals or rocks. Avoid making noise. Respect private property, close gates and barriers. Don't light fires and be careful with cigarettes. Do not vandalize the Paths signage.





São Domingos 🖸 Santiago do Cacém

7

stage

Donated to the Order of Santiago by D. Sancho I, in 1186, Santiago do Cacém was the first advanced point of the Spatharii in the south of the country, at the time when the castle of Palmela was the headquarters of the Order. The village, which had been conquered in 1158, fell into Muslim hands at the end of the 12th century. It only became Portuguese definitive possession in 1217, after the conquest of Alcácer do Sal. In 1310, the village was donated to a handmaiden of the gueen D. Isabel of Aragon, Vataça Lascaris, a Byzantine princess exiled in Aragon. She accompanied the queen to Portugal when she married D. Dinis. Already widowed, D. Vataça lived in Santiago do

Cacém between 1317 and 1332.

The ruins of her former palace are still visible inside the castle, but it is in the main church that remains the most important vestiges of her action as a donator of a village that had strong devotional connections to the apostle Santiago. In the lower zone of the village, there was a hospital of the Espírito Santo that served travelers and pilgrims who made a stop in the village.

The main church of Santiago do Cacém was quite modified by an intervention carried out between 1796 and 1830, following the damage caused by the earthquake of 1755. Despite that, it conserves

a considerable part of the medieval work commissioned by D. Vataça de Lascaris, around 1315. A monumental temple, with three naves and an old staggered chevet, the main entrance was initially turned inwards the castle, functioning as a private chapel of the village grantees, who had their palace in the fortress. It was only at the beginning of the 19th century that the main façade of the old chapel have been implanted. This reinforced the status of the temple as the village's parish church, more easily connected to the population center that was developing on the slopes of the castle. Among the many subjects of interest of this construction is the representation, in a column,



of a human figure who seems to represent the apostle with staff, while a bust drinking from a gourd, symbol of the Jacobean pilgrims, remains apart.

In this church, we can also find the Panel of Santiago Matamouros. Greatest of the medieval art and one of the oldest representations of St James the Moor-slayer in Portuguese art, this grandiose altarpiece must have been commissioned around 1330 by D. Vataça de Lascaris, for the main chapel of the parish church of Santiago do Cacém. The apostle, with the standard of the Order of Santiago, rides triumphantly over a host of Muslims. Some are crushed. others try to flee, others still draft a defensive attempt, unbelieving at the supremacy of such a valiant Christian warrior. There is also a medieval relic of Santo Lenho, brought by D. Vataça of Lascaris from her Byzantine domains. There are reports that other relics in possession of that princess would have been deposited under the pillars as the church was being built.

Before 1755, the church had already been greatly benefited.

By 1530, under the patronage of Alonso Peres Pantoja, at the time alcalde of Santiago do Cacém, the chapel had been covered with a stone vault, whose keystones were decorated with scallops, crosses of the Order of Santiago and cross-shaped staves. Four of these keystones were preserved in the post-earthquake campaign of 1755 and are now applied to the churchyard walls and the staircase giving access to the temple.



Roman ruins of Miróbriga

Interpreted by some as a shrine, identified by others as an urban center, it is known that Miróbriga was inhabited since at least the Iron Age until the 4th century AD. C., increasing more during the Roman period. Located in an area of enhanced visibility, it allowed the control of a vast region and its wealth, namely agricultural and mineral resources. About 1 km away from the archaeological site are the ruins of the racecourse, which was used for car races pulled by two or four horses. Currently, the site has a Reception and Interpretation Center, where there is a permanent exhibition about this place, classified as Property of Public Interest since 1940.

and also...

Monte Fair – August/September Santiagro, Agribusiness and Horse Fair – May Santiago Cake and Santiaguinhos

In its genesis, the Cake of Santiago is a convent dessert of Galicia (Spain) which presumably was disseminated over time by the Ways that, since the Middle Ages, linked the pilgrims to Santiago de Compostela to venerate the Apostle St James. It maintains in its base the use of eggs and almond, however, it suffers (in this region) small changes, namely the use of pumpkin-Gila jam and, depending on the taste the person who does it, the use of cocoa/chocolate in its confection.

CENTRAL PATH stage

S. Domingos O Santiago do Cacém



Distance 24 km Maximum altitude 261 m **Cumulative increase** 483 m Cumulative descent -363m **Duration** 6h45m Difficulty (0-5) 4



technical difficulty, but for the simple fact majestic Iberian lynx, some say. that it has to be walked in total isolation, without any support resource for almost 21 We head towards Aldeia de Chãos, a little km, until we reach Aldeia dos Chãos. In spite over 3 km away, where we enter the main of this, the Path remains always parallel and street and finally stop for some refreshing at a comfortable distance from the national moments, but without cooling down, as road N261 (about 2 km), which allows an Santiago do Cacém is already nearby. From "escape" in case of any difficulty. In case of Aldeia dos Chãos we leave by dirt road to need, we can also approach some inhabited the N261 and, already at the roundabout, we hills, such as Taboeira or the hamlets of Paiol choose to go straight ahead, walking down de Santiago.

The exit from São Domingos is initially made We meet the national road N120 in the next by road, walking down to the intersection roundabout and continue straight ahead with the national road N261. We walk on it through the main axis of the city until we about 500 meters before deviating to the find the City Council building, on the left. The left, to the sand trail that will accompany, stage ends in the municipal garden in front for 4 km, the irrigation channel winding, of it. In Santiago do Cacém, twinned with parallel to São Domingos stream bed. After Santiago de Compostela, the Order and the deviating from the canal, through hills and "matamouros" apostle are omnipresent in the valleys, almost always in the domain of the city's past. The tourism services will provide holm oak and cork oak forests, we continue several references for your visit, so it is not through the middle of nature. We will finally necessary to mention them here. However,

We are about to face one of the most of Paiol de Santiago, after covering 17km of demanding stages of the Path, not only for today's stage. This is the refuge of the wild its total length (24 km) or for any special boar, the common genet and even the

to the village entrance. Here, we pass very close to the Roman village of Miróbriga ruins. see somebody when we pass by the hamlets we cannot fail to highlight the impact of the the main church, representing Saint-James the and riding over a host of Muslims.

contemplation of the stone panel displayed in Moor-Slayer holding the standard of the Order

TIPS

Always carry water, supplies, sunscreen, a hat, waterproof, comfortable shoes, and a map.

PUBLIC ENTITIES

- São Francisco da Serra Parish Council +351 269 471 126
- Santiago do Cacém, Santa Cruz and São Bartolomeu da Serra Parish Councils +351 269 818 740

SUPPORT

- CTT Post Office
- Bank/Cash Dispenser
- Quinta do Chafariz Tourism Office +351 269 826 696
- Historic Center Tourism Office +351 269 825 382

POINTS OF INTEREST

- Civil parish of Santiago do Cacém
- ← São Bartolomeu Church
- Santiago do Cacém Main Church (National Monument)

- Santiago do Cacém Castle
- Quintinha Municipal Mill
- Altura do Chapéu Fora
- Santiago do Cacém Castle
- Convent Loreto Convent
- m Miróbriga Roman Ruins
- Ruins of Convent Nossa Senhora do Loreto
- Santiago do Cacém Municipal Museum
- Natural Reserve of Lagoa de Santo André
- Sado river

HEALTH

Pharmacy

USEFUL CONTACTS

Santiago do Cacém Fire Department:

+351 269 810 490

GNR - Santiago do Cacém Territorial Station:

+351 269 249 200

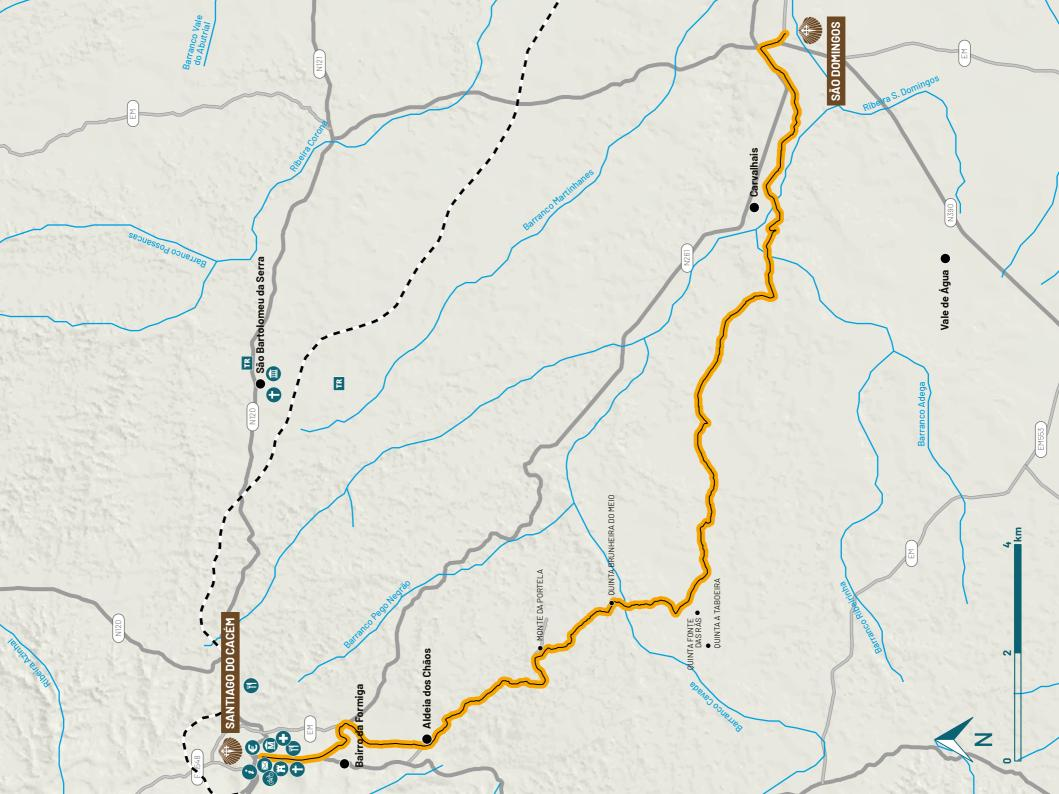
www.visitalentejo.pt www.visitribatejo.pt www.caminhosdesantiagoalentejoribatejo.pt



CODE OF CONDUCT

Do not leave the marked and signaled route. Do not approach cliffs. Pay attention to the markings. Do not dispose of organic or inorganic waste during the trail, take a bag for this purpose. If you see garbage, collect it, help us to keep the Paths clean. Beware of livestock, don't bother the animals. Leave Nature intact. Do not collect plants, animals or rocks. Avoid making noise. Respect private property, close gates and barriers. Don't light fires and be careful with cigarettes. Do not vandalize the Paths signage.







Currently belonging to the civil parish of S. Francisco da Serra, the settlement of the village of Roncão, and all the parish dates back to the medieval period and is due to the Order of Santiago de Espada (St James with Sword). The Igreja de São Bartolomeu da Serra church lies nearby, built in the 14th century and greatly restored at the end of the 18th century, as attested by an inscription engraved on a column pinnacle. At that time, the local parish priest ordered the drafting of a new chancel, a new altarpiece, and a bell tower. The origin of the temple



of D. Pedro I, a monarch who had St Bartholomew as patron

of Sines, in whose municipality there is also a church of São saint. He was also connected to Bartolomeu. From the temple must coincide with the reign the construction of the castle subsists the gothic image of



the apostle Bartholomew in limestone, probably from the region of Évora. Here, André Luís Beltrão, a friar of Santiago who died in 1649, was buried in a shallow grave. The churchyard wayside cross still preserves a scallop, symbol of the tutelage of this locality by the Order of Santiago.

The railway station of São Bartolomeu da Serra is also worth visiting. From the 19th century onwards, the construction of an extension between Sines and the

Cruz de João Mendes

Land of cork production, the locality is implanted on the road that linked Santiago do Cacém and Grândola, almost halfway. It is possible that its foundation is associated with a way cross, in a route heading to the highest point of Serra de Grândola, that didn't cross the locality near São Francisco da Serra.

southern line (along the Sado river valley) was planned. The works started in 1919, but the first section was only completed in 1927 when the station of São Bartolomeu da Serra was

inaugurated. The railway arrived in Santiago do Cacém in 1934 and in Sines two years later. The station was disabled for passengers in 1990.

Santiago do Cacém O Ronção



stage



Distance 22 km Maximum altitude 270 m **Cumulative increase** 567 m Cumulative descent -500 m **Duration** 6h15m Difficulty (0-5) 4



The route between Santiago do Cacém and Further on, we travel a short stretch of 400 provides.

Council building, we head to the city's exit, line. passing Largo 25 de Abril and going up Rua de Lisboa until the next roundabout. There. we find a yellow building crossed by a tunnel showing a pedestrian path. We find out it's the old Estrada Real (Royal Road) that gives access right, we find the beautiful train station of São to the top of the Ermida de S. Sebastião (St Sebastian's Hermitage). We admire the view tones and decorated with azulejo tiles. In S. for a moment and descend again to the Path Bartolomeu we replenish our energy, with to discover "Delícias para Ti" (Delicacies for two grocery stores and two coffee shops to You)!.... In this traditional atelier of cakes and biscuits, the artisan Cristina Gomes produces visit the church of São Bartolomeu da Serra. the famous cake "Bolo de Santiago".

Grândola proposed by the GR11-E9 is based meters on the busy N120 national road, from on an itinerary with an extension of about which we turn right on the only dirt road, 40 km, mostly on road and without any with the mountain ranges of Grândola and intermediate support until Santa Margarida Cercal on the horizon. After 1.5 km, we find da Serra. It might be acceptable for those who a geodesic marker and turn left for a steep travel by mountain bike but not advisable for descent to the tight valley of a stream, on hikers. This is, therefore, a stage that starts as whose banks we will follow another 1.5 km. It a "recourse" for walking travelers but ends is an area of dense cork and holm oak forest, up being frankly more interesting in terms very fresh and of great natural beauty. We of landscape, experiences, and comfort it will end up deviating to the left, going up the hill and reaching a macadam road, which will take us through ridges and valleys of a Once we start the stage in front of the City pleasant rural atmosphere until the railway

> Crossing it on the existing pedestrian walkway, we quickly reach the village of S. Bartolomeu da Serra through Avenida 25 de Abril. On the Bartolomeu da Serra, from 1932, with yellow choose from, and we take the opportunity to where we can see an image of the apostle

until the end of the stage in Roncão (almost 11 we turn left and continue to follow it until we are km), we will not find any other point of support forced to pass it by ford, after which, at the fork, on the Path, except for an emergency, at the we choose the path to the right. Hotel Rural do Monte da Ameira.

local Rancho Folclórico Ninho de Uma Aldeia.

cross with a wide road that we'll follow to the left, excellent conditions of Monte da Ameira. going down to the beautiful valley of the Ribeira

Saint Bartholomew. It is worth remembering that, de Corona. Passing the stream by a recent bridge,

In the middle of abandoned hills and narrow Every year in mid-July, the village becomes leafy valleys, we continue along the marked enlivened with the organization the Festival trail, totally immersed in nature, until we reach Nacional de Folclore, with ethnographic parades the village of Roncão, where we meet the N120 and the participation of various Portuguese choirs national road. We turn left, walking a few meters and "ranchos" (folkloric groups), among them the along the road, and we finish the stage in front of Solar dos Leitões. In this manor, as in the whole We head north and quickly exit the N121 national village, the "Leitão Assado" (roasted suckling pig) road, turning left on the dirt track, next to a is a central dish. We spend the night in one of white house with an interesting "algarvian" style the existing local accommodations, in case you chimney. We pass a rural tourism center and haven't preferred to stay in the field, enjoying the

TIPS

Always carry water, supplies, sunscreen, a hat, waterproof, comfortable shoes, and a map.

PUBLIC ENTITIES

Santiago do Cacém, Santa Cruz and São Bartolomeu da Serra Parish Councils +351 269 818 740

SUPPORT

Solar dos Leitões

Vivenda Palheiras +351 917 225 150

Monte Nature +351 968 094 007

POINTS OF INTEREST

São Bartolomeu Church

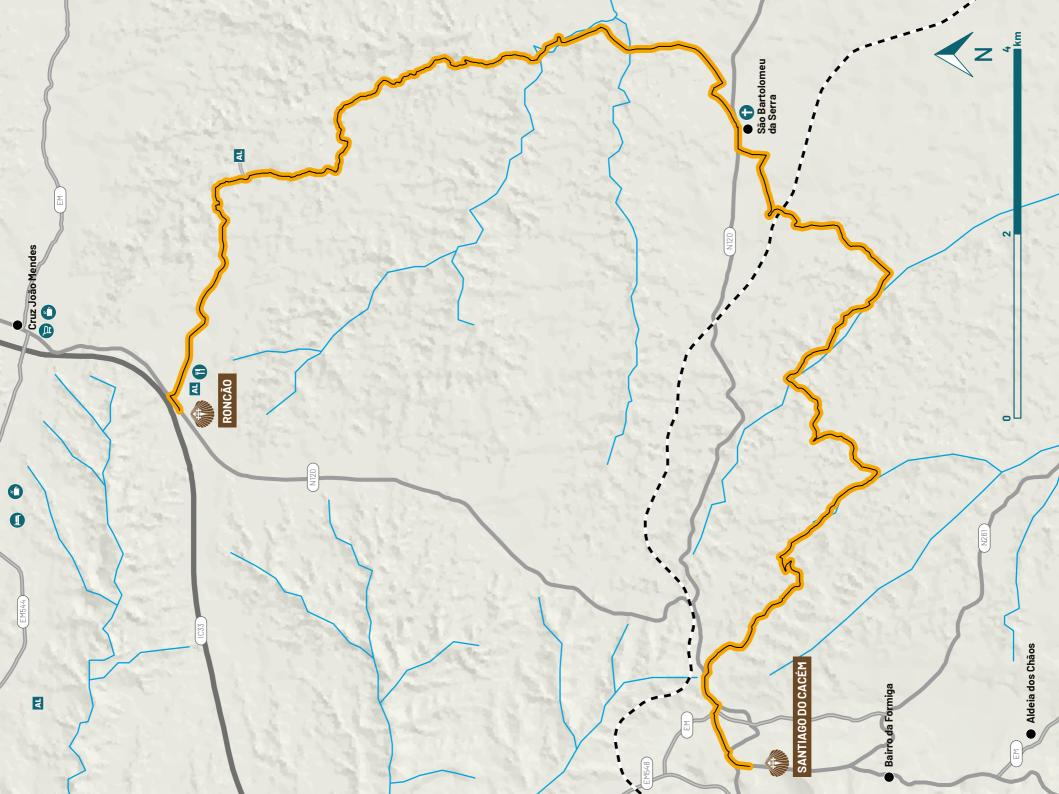
www.visitalentejo.pt www.visitribatejo.pt www.caminhosdesantiagoalentejoribatejo.pt



CODE OF CONDUCT

Do not leave the marked and signaled route. Do not approach cliffs. Pay attention to the markings. Do not dispose of organic or inorganic waste during the trail, take a bag for this purpose. If you see garbage, collect it, help us to keep the Paths clean. Beware of livestock, don't bother the animals. Leave Nature intact. Do not collect plants, animals or rocks. Avoid making noise. Respect private property, close gates and barriers. Don't light fires and be careful with cigarettes. Do not vandalize the Paths signage.





Ronção O Grândola

stage



In this village, immortalized by the poet and singer Zeca Afonso in the song Grândola Vila Morena, which served as a symbolic hymn during the revolution of April 25, 1974, we can still visit the main church. But, if the weather is good, the best will be to enjoy and take a leap down to the Atlantic coast for a refreshing dip, a fantastic sunset and a nice meal of fresh fish

Otherwise, you can still enjoy the gastronomic offer of the village, whose regional sweets include the Bolo das Rosas (Roses Cake) and the Alcomonias. Amazing delights! At the end of August, the village hosts the great Feira de Agosto, the largest fair in the coast of Alentejo, with handicrafts, small taverns and a festival dedicated to horse riding. On the side of the Tourism Office building, a sculpture evokes D. Jorge de Lencastre, Prince of the Kingdom and Master of the Order of Santiago, who assigned a charter to Grândola in the 16th century. He is using a coat of arms that, besides the spatharii cross of the Order. bears the boar which is at the origin of the legend of the village name's foundation, originally "Grandolha".

In the village, the main church is also worth visiting. It was built in the first decades of the 16th century, after a visit to the village by D. Jorge de Lencastre, at the time master and visitor of the In 1513, the same D. Jorge de Order of Santiago. The interior was enriched in the baroque period with gilded wood altarpieces of remarkable quality, and the Order of Santiago's cross is displayed on the triumphal arch.

Lencastre, master of the Order of Santiago, visited the Igreja de Santa Margarida da Serra, which he found very damaged. The temple as it is known today is the result of a great reform

Fountain of Santa Margarida da Serra

Built in 1843, as indicated by the inscription on the pediment, this fountain was an essential point of support for travelers between Grândola and Santiago do Cacém, through Grândola mountain range.



accomplished in the 17th century, which privileged an austere and simple logic. Its porch certainly housed some travelers in transit through Grândola mountain range. Inside, the pulpit main face was decorated with the cross of the Order.

Built in the 18th century, the building of the former Pacos do Concelho de Grândola (Town Hall) is a typical local civilian equipment of that period, composed of two floors with a bell tower. Two prisons were operating on the lower floor; while the conference rooms of the county council and court were on the upper floor. Deactivated in the 20th century, it serves other purposes today but remains as a patrimonial piece of greater autarchic relevance to the village. Grândola has, of course, its Praca da Liberdade (Square of Liberty). Inaugurated on April 25, 2012, it illustrates the importance of the village in the Revolution of April 25, 1974, also called "Carnation Revolution". which ended the authoritarian regime of the Estado Novo. It also paved the way for the end of the colonial war and the establishment of a transition period for a democratic regime. In the square stands a memorial by the artist Bartolomeu Cid dos

Santos that includes a pavement with the shape of a carnation. In the memorial are also inscribed the verses of the song *Grândola Vila Morena*, by Zeca Afonso, which soon became one of the hymns of the Revolution and the following period.

Pego da Moura Dam

Recognized at the beginning of the 20th century as a Roman dam, it must have been built in two phases, between the 1st and 3rd centuries AD. C. The retaining wall is about 40 meters long, by almost 3 meters wide, which allowed to define a dam with a capacity of more than 2 km.



and also...

August Fair – August **Freedom Race** – April

Festivities in Honnor of Nossa Sr.ª da Penha – May April 25th Memorial

Composed of an elliptical wall, a large blue carnation, whose stem goes to the base of the monument, as if it was breaking through the soil, is painted in the central circle. At the bottom of the circle is a rectangle with the names of many of the Captains of April who participated in the Revolution, while on the sidewalls you can see the music score and lyrics of *Grândola*, *Vila Morena* song.



Ronção O Grândola



Distance 23 km Maximum altitude 287 m **Cumulative increase** 471 m Cumulative descent -635 m **Duration** 6h30m Difficulty (0-5) 4



We escape the national road N120, looking for With our backpack heavier with some Grândola mountain range.

We walk isolated in the middle of nature, village and the mountains. between the vegetation that thickens and where the cork oak dominates, although Next to the coffee shop Triunfo, we follow the true genocide that is reaching this the road that gives access to several farms emblematic tree becomes evident. With and rural tourism at km 2. But it is another redoubled attention to signage, so that we kilometer ahead, right in front of an inhabited don't get lost, we end up on a hill that, further hill, that we must pay attention to curve to ahead, where it crosses the road, is identified the right, descending an inclined path, with by a sign as Corte Esporão. We continue to poor condition, through dense vegetation, the left, on the road, until we find the N120 that accompanies the valley formed by the road, which "picks us up" again there. Several water line. signs indicate the directions of the pedestrian routes and the GR11-E9, but it is the workshop We are once again immersed in the bucolic of the locksmith Frank Peters, right in front, scenery of Grândola mountain range and, that attracts our attention.

a passage on the right under the motorway iron items, we re-enter the N120 for a few IC33, on a side street that will take us to moments until entering the village of Santa the village of Cruz de João Mendes. We pass Maria da Serra. We look for lunch and, to through the center of the village and look "digest", we visit the village, starting with the for the exit through the wide macadam road House Museum Manuel Chainho. Then, the of Rua da Eira, which follows the unfinished church of Santa Margarida da Serra renovated work of a motorway. We leave this road 2.5 in the 20th century but already described as km later, turning left into an abandoned "badly damaged and in such a way that no concrete tunnel, seeping into the heart of the mass should be said in it" in 1513. Next to the church, we climb the viewpoint staircase, which offers us a magnificent view of the

after many curves and counter-curves, we

Grândola stream, which we follow until the N120 Tourism Office is located.

arrive at the Sanctuary of Nossa Senhora da blocks our passage. We climb the pedestrian Penha de França, at the top of an elevation. We aerial passage to overcome the IC1 and enter reject the road leading there and we go down the in Grândola, first by Rua das Pontes and then by trail on the left, which leads us to the valley of Rua Vasco da Gama, until the square where the

TIPS

stage

Always carry water, supplies, sunscreen, a hat, waterproof, comfortable shoes, and a map.

PUBLIC ENTITIES

City Council +351 269 750 429

SUPPORT

- CTT Post Office
- Bank/Cash Dispenser
- 7 Tourism Office +351 269 750 429

POINTS OF INTEREST

- Nossa Senhora da Penha Hermitage
- Main Church
- ♠ São Sebastião Church (Sacred Art Museum)
- Museum Nucleus of São Pedro Church and Collection
- Sacred Art Museum
- D. Jorge Square

- Frayões Metello House
- Monument to Liberty
- Pego da Moura Dam
- Eco-park Montinho da Ribeira

HEALTH

- Grândola Health Center +351 269 450 200
- Pharmacy

USEFUL CONTACTS

Grândola Fire department:

+351 269 498 450 GNR - National Republican Guard:

+351 269 242 600

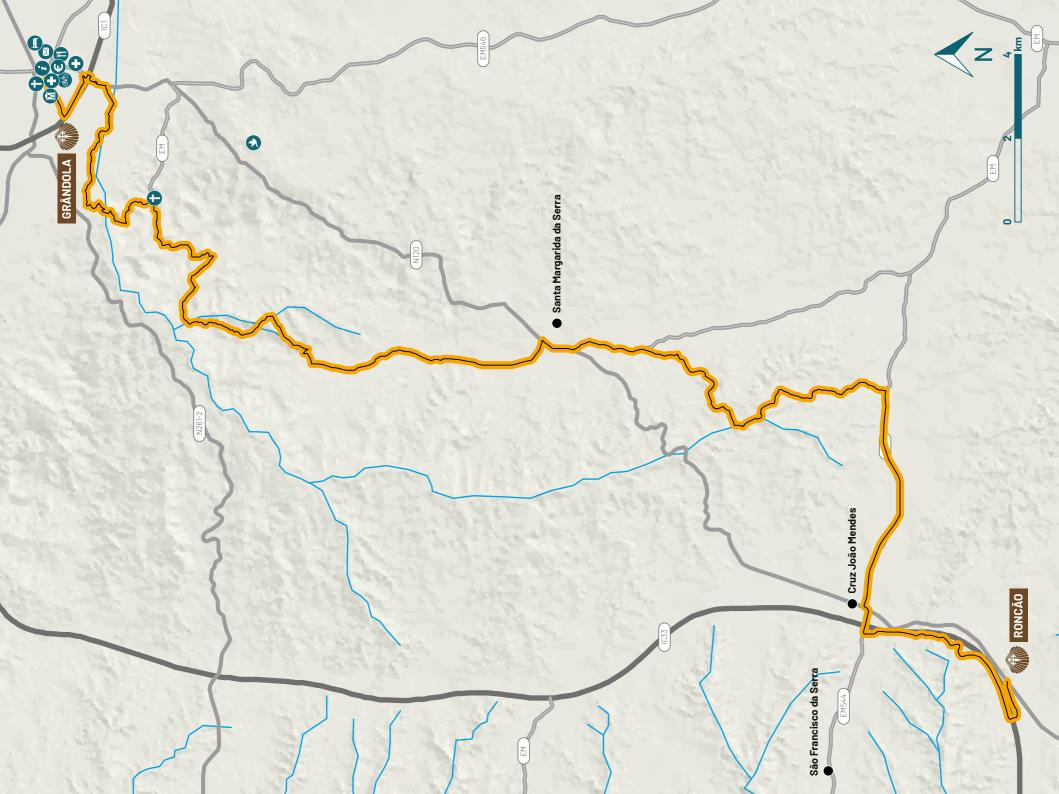
www.visitalentejo.pt www.visitribatejo.pt www.caminhosdesantiagoalentejoribatejo.pt



CODE OF CONDUCT

Do not leave the marked and signaled route. Do not approach cliffs. Pay attention to the markings. Do not dispose of organic or inorganic waste during the trail, take a bag for this purpose. If you see garbage, collect it, help us to keep the Paths clean. Beware of livestock, don't bother the animals. Leave Nature intact. Do not collect plants, animals or rocks. Avoid making noise. Respect private property, close gates and barriers. Don't light fires and be careful with cigarettes. Do not vandalize the Paths signage.





Grândola O Alcácer do Sal

10

stage

After crossing the river Sado by boat, travelers arriving in Alcácer do Sal would face the narrow line of land between the river and the castle. The strategic relevance of Alcácer's cliff led to the submission of the locality to the Order of Santiago before 1172 and again in 1217, after the definitive conquest by the Portuguese troops. Between that date and 1235, Alcácer do Sal became the headquarters of the santiaguists in Portugal and, in the following centuries, it was the headquarters structure of the Portuguese spatharii.

In Alcácer do Sal, much of the rich patrimony is associated with this presence as is the case of the friars of Santiago convent,

Main Church of Alcácer do Sal

Built in the 13th century, it is the oldest church of Alcácer do Sal, and its portals are still connoted with Romanesque aesthetics. The main façade also preserves an insignia of the Order of Santiago, made up of the spatharian cross accompanied by two scallops, the gourd, and the staff, symbols of the Jacobean pilgrims. In the interior, the late Gothic image of the apostle is preserved, offered to the chapel of Santiago of the friars of Santiago's palace, by master D. Jorge de Lencastre, after 1512.

known as meysom d'alcaçar. It was built and benefited in the medieval period and then totally refurbished from 1573, the year in which the structure was adapted to another convent, this time of Aracoeli. The spatharii house had a dormitory, a palace for the knights, a nursing ward, a registry office, a hostel, a cloister and a large zone of silos, in addition

to numerous domestic and support areas. There was also a chapel dedicated to St James, a religious space that also served for the friars' meetings. It still exists, integrated into Pousada de Alcácer hotel

The most monumental church of Alcácer do Sal, Igreja de Santiago, was built by D. João V at the



height of Baroque times. In the interior, we are impressed by the blue and white azulejos covering the nave walls, dating from the 20s and 30s of the 18th century and attributed to António de Oliveira Bernardes. There are 14 panels that constitute the most complete Jacobean cycle in tiles, portraying scenes of St James' apostolic mission in the Iberian Peninsula. In the 80s of the 18th century, the main chapel walls also received azulejo panels illustrating three scenes of the earth and celestial life of Order of Santiago's friars. In the first panel, Christ gives the spatharii habit to a knight, represented with some companions, preparing to fight the infidels. The third panel reveals this same knight, already deceased, to be received by the Holy Trinity. The altarpiece also contains a representation of Santiago Matamouros, an 18thcentury painting attributed to Pedro Alexandrino, in which the apostle crushes his enemies under the admired gaze of two Christian soldiers.

Another church, of Nosso Senhor dos Mártires (Our Lord of Martyrs), was of great importance to the



Jacobean friars. Probably built in the 13th century, several private funeral chapels were associated with it in the following times. The oldest is the one of the treasury, annexed to the main chapel. but the most monumental date from the 30s and is known as the Capela dos Mestres (Masters Chapel) because it was designed to receive the masters of the Order of Santiago's burials. The most recent date from the 15th century and is known as Capela de Maria de Resende. The church also exhibits a very deteriorated mural painting with the representation of Santiago Matamouros and the shrine's backyard, a rural area for vines cultivation, locally known as "A Peregrina" (The Pilgrim). The church was the object of important pilgrimages, to the point of having houses for pilgrims, who still exist on the southern side of the temple.

and also...

October's New Fair – October Senhor dos Mártires Festival – September Sado Flavours Festival

In July, Alcácer do Sal is the scene of the Sado Flavours Festival festival that combines gastronomy with a pilgrimage and procession on the river Sado, in honor of Nossa Senhora do Castelo. Maritime delicacies, river shrimp sale, concerts, and dances on the southern shore, delight the visitors.

Grândola Alcácer do Sal



stage

CASEBRES 23 km ALCÁCER DO SAL 33 km GRÂNDOLA

Distance 33 km Maximum altitude 107 m **Cumulative increase 307 m** Cumulative descent -412 m **Duration** 8h15m Difficulty (0-5) 3



Today we will perform the most extensive after 5.5 km. The vegetation thickens with stage of the Central Path in Alentejo and the accompaniment of successive streams Ribatejo, 33 km, but the previous days have and the trail becomes less monotonous, but already prepared us for this challenge. In even so, there are no major reasons worth any case, you will always have the option of mentioning, with the exception of the sand interrupting the trip in the village of Vale de that hampers our progress. We can enjoy Guiso, after traveling 21 km from Grândola. watching the birds among the riparian However, we advise you to call in advance vegetation until we see the small village of the Baracinha establishment, the only one Vale do Guiso, where we are welcomed by in that village that can give you the support the isolated and grandiose Igreja de Nossa you need, as well as guaranteeing you the Senhora do Monte. We enter this 16thshort river crossing of the Sado river, which century baroque church, to admire the is essential to continue the route to Alcácer carvings, paintings and the work of blue do Sal

We leave Grândola by going down the long scare away some storks as we climb the Avenida Jorge Nunes to the railway station stairs of the bell tower. The eyes explore the and, crossing the line, we turn left towards landscape over the village of Arêz and the Aldeia do Futuro. We pass the small village famous rice paddies that accompany the and we continue along long stretches of road river Sado. that becomes more and more sandy, with Vale do Guiso as destination. The landscape, We go down to the river and have lunch just first a rural mosaic of small farms with diverse nearby, where we consider continuing to cultures, changes to a typical pastureland hill Alcácer do Sal or staying at this same place accompanied by some pine forests. We cross in Guiso... Deciding to continue the Path, we the first stream at the on a small weir, before ask Mr. Baracinha to transport us on the short

and white azulejos, portraying the life of Our Lady. With an adventurous spirit, we

crossing the viaduct over the A2 motorway river crossing. On the other side of the bank,

WARNINGS



Before leaving Grândola, we advise you to call the establishment Baracinha, the only in the village that can guarantee the short river crossing of the river Sado, indispensable to continue the Path until Alcácer do Sal.

For an alternative passage see www.caminhosdesantiagoalentejoribatejo.pt

Sal along the N5 national road, passing under inhabitants of Alcácer since 1945.

between the rice paddies, mountains and dams, the A2 motorway viaduct and, through Rua da we follow 8.5 km until we reach the premises Foz, we continue along the marginal road until of Herdade da Barrosinha. This estate produces Largo Luís de Camões. There, we find the kiosk good wines and olive oils, and through its land, where is installed the local Tourism Office, to we find wild boars, woodcocks and partridges, help us in what we need for today. Just next door which can be served to us in the property's we can find the metal bridge over the Sado, a restaurant. We leave Barrosinha to Alcácer do copy of Gustave Eiffel's style that has served the

TIPS

Always carry water, supplies, sunscreen, a hat, waterproof, comfortable shoes, and a map.

PUBLIC ENTITIES

Alcácer do Sal City Council +351 265 601 040

SUPPORT

- Bank/Cash Dispenser
- Supermarket
- O Baracinha +351 265 637 158

POINTS OF INTEREST

- Santo António Church and 11 Mil Virgens Chapel
- Senhor dos Mártires Sanctuary

Santiago Church

- Santa Maria do Castelo Church
- Nossa Senhora de Aracoelli Convent and Church
- Alcácer do Sal Castle

HEALTH

- Alcácer do Sal Health Center +351 265 610 500
- Pharmacy

USEFUL CONTACTS

Grândola Fire department: +351 269 498 450

GNR - National Republican Guard: +351 269 242 600

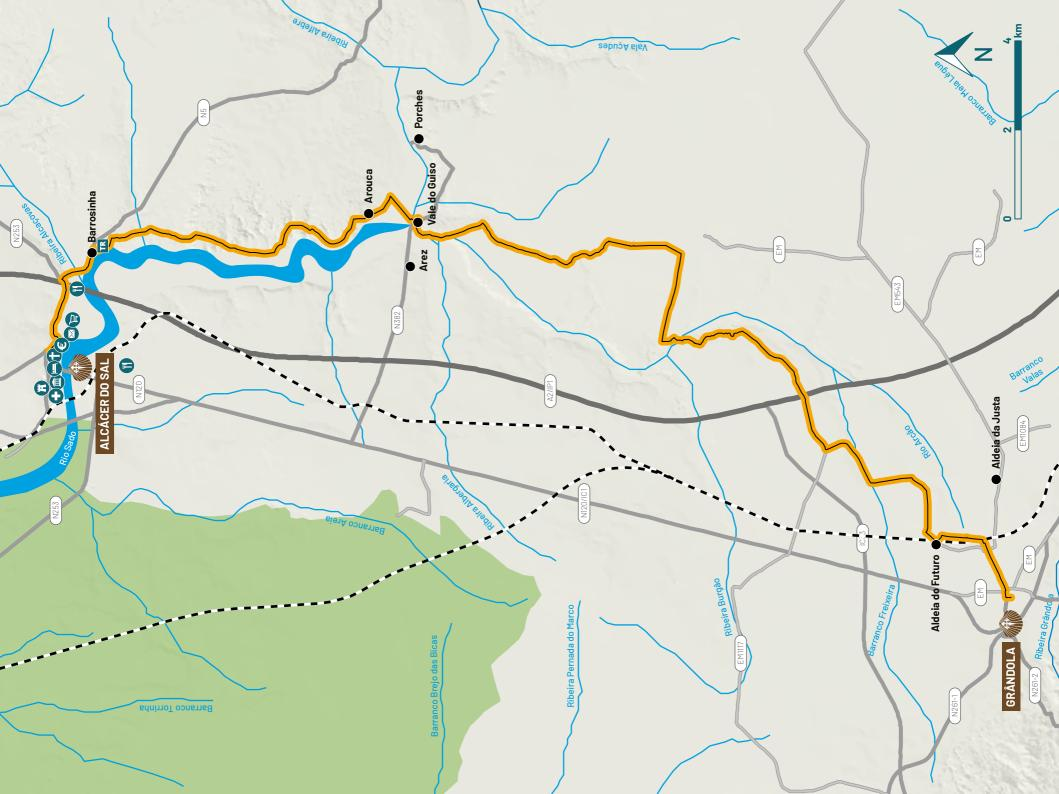
www.visitalentejo.pt www.visitribateio.pt www.caminhosdesantiagoalentejoribatejo.pt



CODE OF CONDUCT

Do not leave the marked and signaled route. Do not approach cliffs. Pay attention to the markings. Do not dispose of organic or inorganic waste during the trail, take a bag for this purpose. If you see garbage, collect it, help us to keep the Paths clean. Beware of livestock, don't bother the animals. Leave Nature intact. Do not collect plants, animals or rocks. Avoid making noise. Respect private property, close gates and barriers. Don't light fires and be careful with cigarettes. Do not vandalize the Paths signage.





Alcácer do Sal O Casebres





The human presence in the area that today composes the civil parish of São Martinho, whose headquarters is today located in the village of Casebres, dates back to the mid- Prehistory.

However, it was only after the final conquest of Alcácer do Sal that the region and the most important toponyms began to appear in the historical documentation. serving nowadays as a reference and geographical orientation for those living in and visiting this territory.

In a brief chronological overview, considering that during the millennia of the Pre Protohistory a large part of the population was reduced and

mostly nomadic, it is only since the Roman Period, or in the last 2000 years, that we have witnessed a more consistent human setting in this region, defines which the extending north of Alcácer do Sal

At that time, this vast territory belonged to the Roman city of Salácia (current Alcácer do Sal). administrative practice and cultural bond that would remain during the five centuries of the following period, that correspond to the Islamic occupation of this region of Baixo (Low) Sado.

By the time of the war to reconquest this territory to the kingdom of Portugal, almost always under the initiative of the powerful Order of Santiago, king D. Sancho II gave autonomy to Cabrela, until then one of the castles Alcácer municipality, in the 20s of the 13th century.

Despite this creation of a new centrality at the expense Alcácer do Sal. continued municipalities belong to the powerful Order of Santiago at the administrative level, having to share, in the spiritual level, some aspects and tithes with the Bishopric and Archbishopric of Évora.

In terms of documentary records, we have in the 13th century, in a period of a few decades after the definitive conquest of Alcácer (1217), the existence of Comenda de Bemposta. It was donated by the Order of Santiago to Maria Martins Navarra and yielded 100 pounds.

Shortly afterward, appears the reference to St Martin, patron saint and toponym of the commune and the river that crosses its territory.

For centuries, the main church was located on the site called "Freguesia" (Parish) and is today, by virtue of the administrative arrangements of the 19th century, in the nearby town of Montemor-o-Novo. The earliest parish books date from 1651.

As a final note, some elements of historical nature regarding the church, hermitage, and hospice of Nossa Senhora da Serrinha. which is nowadays the most important religious monument of the commune. It is the only known hermitage that the Order of the Calced Carmelites had in the municipality of Alcácer do Sal, as well as in the territory of the Order of Santiago. There are some documental evidences that suggest the existence of this hermitage in 1594. Although, we only have certainties for 1729, at which time this hermitage is referred for the first time, based on known documents.

The current church, hospice and attached houses, whose works began in 1739, were born of the pious initiative of Francisco de Matos, from Alcácer, and his family.

All this religious space was ceded to a religious community of the Order of the Calced Carmelites and Third Parties. The Main Church of São Martinho was deactivated at a date, still undetermined, in the mid-19th or 20th century.

On December 8, 1966, the headquarters of São Martinho's parish moved to the village of Casebres.

In Casebres, as in the rest of the Alentejo, the occupations are essentially agricultural, such as cork harvesting, tomato and pine nuts collection, eucalyptus planting and cutting, tree extraction, among other agricultural and forestry works.

Some of the older people, especially men, perform work related to livestock, shepherding,

milking and shearing. A small percentage of the population works in factories or in services existing in the adjacent municipalities.

This area's gastronomy benefits from the richness of the Alentejo cuisine condiments. The Ensopado de Borrego (Lamb stew), the Açorda de Alho (Garlic bread soup), and the Migas (Breadcrumbs) with entrecote are particularly appreciated. The artisanal confectionery, such as the *pinhoadas*, the pine and honey cakes, the pine cups, and the honey cakes, is based on the ingredients offered by the region.

Although there are no organized touristic structures, this civil parish gathers tourists in its outdoor events, balls and popular festivals. Also of tourist interest, we suggest the reservoirs of Bemposta and Azenha Pintada, perfect for fishing and picnics lovers

The village of Casebres, within its quietness and typical Alentejo characteristics, is an ideal location for those who seek this region's calm and serenity.

and also...

Religious festivities in honnor of São Martinho – May São João Festivities – June Joy Festival – August

Christmas "midnight"

On this "Midnight" of Christmas, young people leave their home and occupy the abandoned hills, taking with them turkey, drinks, and seasonings to make a recipe. The tradition, unique in the country, is repeated in Casebres every year.

Alcácer do Sal O Casebres





Distance 23 km Maximum altitude 86 km Cumulative increase 342 km Cumulative descent -304 km **Duration** 5h45m Difficulty (0-5) 3



Even so, the defined itinerary minimizes those impacts. It begins with the crossing of Avenida dos Aviadores (N5) to the east, Bairro do Venâncio. At the end of the avenue, traffic, with biodiversity as a company. we detour to the left, to a dirt track, until the next intersection.

land in front, where the progression will be notice the calm and serenity of this village hampered by the amount of loose sand. We typical of Alentejo. The inhabitants subsist follow the fence on the right until we find the on the cattle, cork harvesting, tomato and viaduct passing over the A2.

reach the entrance gate of Herdade de Vale works. In November, Saint Martin's Day is de Reis, with a large photoelectric power celebrated with dances, roasted chestnuts station on our right side.

The exit of Alcácer do Sal towards north After passing the wicket door, we walk seems a difficult task for those who travel by straight ahead until we find on the left the foot or bicycle. "Surrounded" by a motorway descent to the facilities of the estate, a future (A2) and a highway (IC1), on which the north rural hotel just over 1 km away. From here we exit's road (N5) converges, and enclosed climb the church hill, bypassing it on the left. by extensive private properties that fill the We continue through the dense and beautiful spaces between these roads, there are no safe cork oak forest for 5.5 km, to the wicket mobility solutions for the more sustainable door that allows us to leave the estate and forms of travel, which are walking and cycling. access the municipal road that will lead us to Casebres.

From now on, we face the remaining 7.5 km with tranquility and without much effort, continuing through Avenida dos Clérigos until along a road practically flat and without

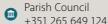
We advance between the Jardim Municipal (Municipal Garden) tables and benches and We open and close the access gate to the continue through the Largo José Afonso. We pine cone harvesting, eucalyptus plantation We get into the cork and holm oak forest, to and cutting, among other agricultural and "água-pé" (piquette). We also visit

the parish church of São Martinho, Priory of agricultural estate here. They are waiting for us the Order of Santiago, which established an in the Parish Council...

TIPS

Always carry water, supplies, sunscreen, a hat, waterproof, comfortable shoes, and a map.

PUBLIC ENTITIES



SUPPORT

- Bank/Cash Dispenser
- Café Batista
- Café/Restaurante Sabores d'Campo

USEFUL CONTACTS

WARNINGS

please contact the parish council.

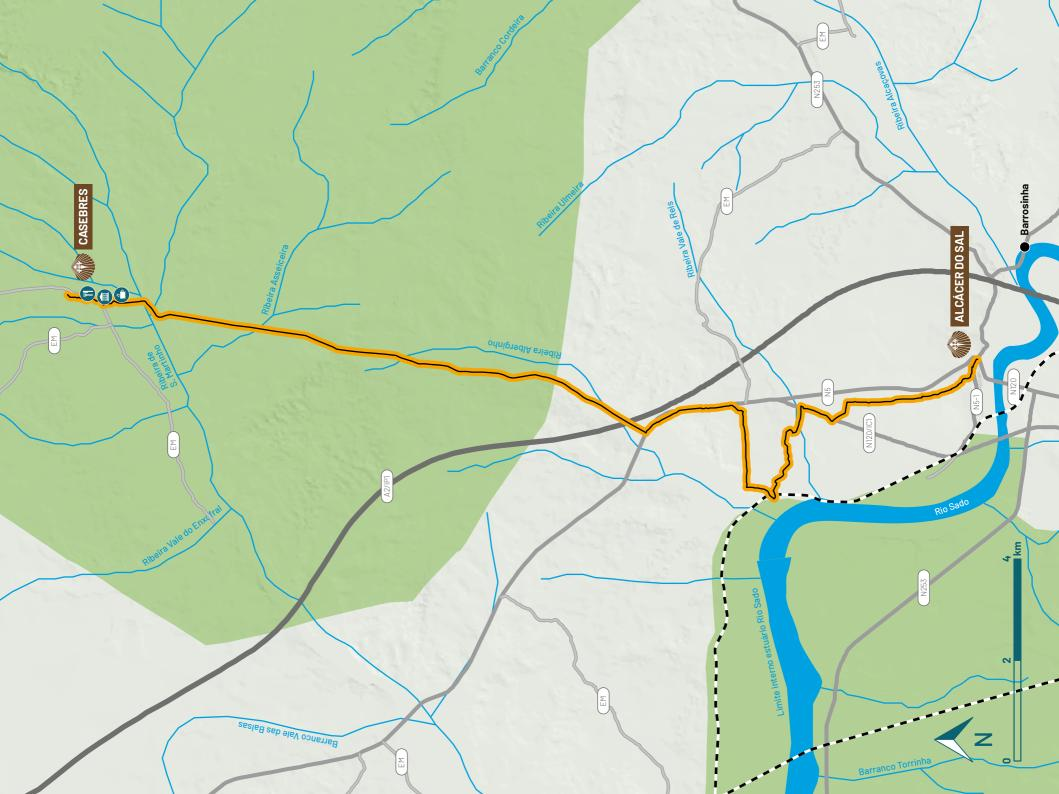
www.visitalentejo.pt www.visitribatejo.pt www.caminhosdesantiagoalentejoribatejo.pt



CODE OF CONDUCT

Do not leave the marked and signaled route. Do not approach cliffs. Pay attention to the markings. Do not dispose of organic or inorganic waste during the trail, take a bag for this purpose. If you see garbage, collect it, help us to keep the Paths clean. Beware of livestock, don't bother the animals. Leave Nature intact. Do not collect plants, animals or rocks. Avoid making noise. Respect private property, close gates and barriers. Don't light fires and be careful with cigarettes. Do not vandalize the Paths signage.





Casebres O Vendas Novas

With Vendas Novas as destination, the Way leads us to cross Cabrela. Because of its strategic relevance, was donated to the Order of Santiago before 1220, to be an intermediate post between the peninsula of Setúbal and Alenteio. We can find there the main church, whose current configuration is the result of a 17th-century construction that replaced the temple of medieval origin, presumably located in a nearby site known as Outeiro da Igreja. In the main façade, a discrete artistic composition integrates the Order of Santiago cross and the door bears the year of 1704, possibly the date in which the works were finalized. In the interior, stands the late-

baroque altarpiece of gilded wood carvings, from c. 1790, as well as two Gothic images of St Margaret and St Sebastian, coming from ancient village chapels.

Vendas Novas Municipality

In 1526, D. João III ordered the opening of a road between Aldeia Galega do Ribatejo (now Montijo) and Montemor-o-Novo, to serve the postal mail. A hostel was built in the place where Vendas Novas came to be born. The royal fountain occupies a peripheral area of Vendas Nova's urban perimeter

and was commissioned by King D. João V in 1728 to serve the workers who built the royal palace, as it appears that the ephemeral quarter where these workers lived was structured in its surroundings. One of its tanks served as a public washhouse.

The name of the city probably finds its origin on the structures built there, inns or "Vendas" (shops) that were called "Novas" (new) for being of recent construction.

In Vendas Novas, you can find the Palácio das Passagens. As the name implies, it was built in record time to house King João V and its extensive court for only two nights, on their "passage" to



the border of Caia to exchange the princesses. D. Bárbara would meet the future husband, the Spanish King Fernando VI, while D. Mariana Vitória, the bride of Prince José, would enter the country. The place chosen had already a small palace, ordered

in the 16th century, but it was considered too small and unworthy of a royal entourage. In less than a year, 2000 workers built the new palace, which had three bodies, organized from a central royal entrance with a staircase. On top were the

king and queen chambers, and there was still a chapel, now transformed into a worship place of the infantry military regiment. This military unit was installed in the ancient palace from 1857.





Royal Chapel of Palácio das Passagens

The Palace of Passages' Royal Chapel was built by D. João V in 1728 to offer spiritual comfort to the royal family and guests during their stay in Palácio das Passagens. The Royal Chapel, now Capela da Escola Práctica de Artilharia (Chapel of the Artillery Academy), presents a simple layout, who is thought to be of the architect Custódio Vieira. The main façade reveals a small niche with an image of St Anthony composed in the interior of a single nave, a baptistery, a royal oratory, the sacristy, and the main altar, with João V style paintings in the background. In the altar, the image of Our Lady of Conception, from the end of the 17th century, stands side by side with that of St Barbara, brought when the chapel was passed to the army's dominance.

and also...

Bifana Fair – May

Municipality Festivities – September

Bifanas from Vendas Novas

These marinated pork sandwiches are the gastronomic ex-libris of the area, a brand image that puts together all the Alentejo cuisine rooted in the municipality but stands out for its special recipe, with a secret sauce.





Casebres Vendas Novas

stage



Distance 22 km Maximum altitude 150 km **Cumulative increase** 409 km Cumulative descent -295 km **Duration** 5h30m Difficulty (0-5) 3



From Largo da Igreja we cross Casebres Before returning to the Path, we learn a bit until Rua da Maforinha, which takes us to more about Cabrela's past, as we discover the village periphery. Along 3.5 km we walk on the mother church's main façade a through a dense eucalyptus plantation, small image of the spatharios cross, also cyclically devastated for paper pulp evident in the locality's blazon. We return production, so we can both walk under good to the entrance of the Herdade da Palhavã shade or a blazing sun.

We then enter into extensive pine forest some creeks and herds pastures. We leave where in some times of the year we can Herdade da Palhavã through another gate see groups of people collecting pine cones on the opposite side, and after 5.5 km we to remove the pine nuts, and other resins, cross the viaduct over the A6 motorway and with multiple industrial and consumer sight Vendas Novas already nearby. applications. We access the road to pass the bridge over the Marateca stream and we We walk another 3 km in macadam until we don't come back to the forest. The missing reach Estrada da Afeiteira, which leads us to 3 km are completed through an almost the urban nucleus of Vendas Novas through deserted road until we enter Herdade da Avenida 25 de Abril. We pass a replica of a Palhavã, which we'll cross to reach Vendas windmill that should house the Tourism Novas town. However, considering the Office but, once it is closed, we continue to fatigue and time of the day, we decide to the City Council, in Avenida da República, via continue straight ahead another 1 km until Rua António Coelho de Oliveira, where we Cabrela for a break and a "bifana" (pork finished today's stage. sandwich)! We complement it with a Filhós de Cabrela, a traditional sweet from the Vendas Novas is a young and "practical" city, village, nowadays appreciated in all coastal with no great traces of beauty or patrimonial Alentejo.

and follow a 3 km stretch of trodden sand, crossing cork and holm oak forests,

wealth. In the 18th century, it was still a mere

hamlet originated by a "Venda" (Sale), i.e., a small To accompany, the wines produced in the area of commerce for muleteers and travelers, region, which are gaining space and recognition, which was only significantly boosted by effect of so it is worth to visit a winery and be inebriated the Palácio das Passagens construction (where with their particular aromas. In Vendas Novas we were based the Artillery's Militar Regiment No. also take the opportunity to visit the Queijaria 5 and the Museum of Artillery Academy No. 5). das Romãs, with a long history of artisan

to the high proportion of the military population Alentejo product, resulting from the whey curd and industrial workers, it is focused on the of sheep cheese. famous Bifanas de Vendas Novas (sandwiches of pork meat) and various soups.

production of fresh cheese, cottage cheese and, Its gastronomy is also "practical" as, perhaps due for connoisseurs, the "almece", a traditional

TIPS

Always carry water, supplies, sunscreen, a hat, waterproof, comfortable shoes, and a map.

PUBLIC ENTITIES

Vendas Novas City Council +351 265 807 700

SUPPORT

- CTT Post Office
- Bank/Cash Dispenser
- Vendas Novas Tourism Office
- Supermarket

HEALTH

- Vendas Novas Health Center +351 265 809 000
- Pharmacy

USEFUL CONTACTS

Fire department: +351 265 807 170 GNR – Vendas Novas Territorial Station: +351 265 809 780

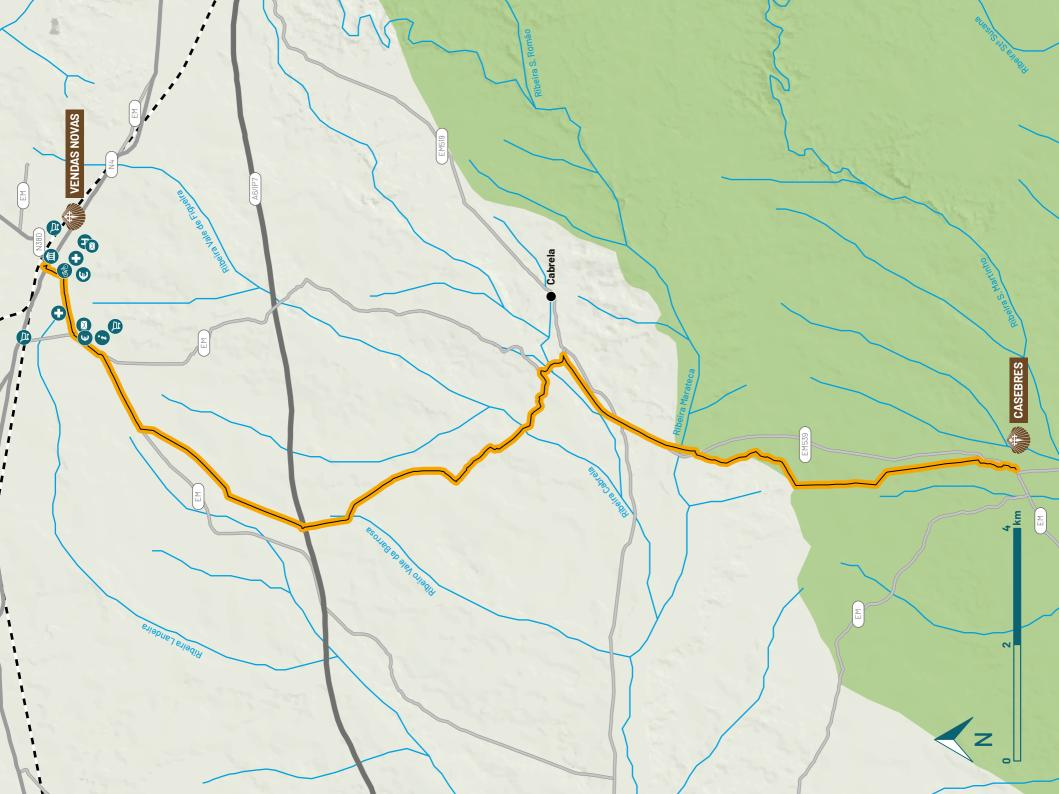
www.visitalentejo.pt www.visitribatejo.pt www.caminhosdesantiagoalentejoribatejo.pt



CODE OF CONDUCT

Do not leave the marked and signaled route. Do not approach cliffs. Pay attention to the markings. Do not dispose of organic or inorganic waste during the trail, take a bag for this purpose. If you see garbage, collect it, help us to keep the Paths clean. Beware of livestock, don't bother the animals. Leave Nature intact. Do not collect plants, animals or rocks. Avoid making noise. Respect private property, close gates and barriers. Don't light fires and be careful with cigarettes. Do not vandalize the Paths signage.





Vendas Novas D Branca

B

stage



The village of Branca belongs to the municipality of Coruche, the tenth-largest in the country, calling itself the "World Capital of Cork". It is from here that 10% of Portugal's cork is extracted and 5 million cork stoppers leave every day. More than half of Coruche is a mixed forest of cork oak and pine trees, ensuring not only the quality of cork, timber and pine nuts but also the ecosystem and pastures suitable for wild cattle farms

Branca's toponym is related to a lady named Branca (White) who owned a farmstead in this zone. This estate, formed by bush and grove, was sold by forums, and each plot was measured 11,150 m2, and the payment of

the parcels was made in crops produced there.


The village has grown with agricultural works on the plain, near a road and close to the place where there was an hostel. In the immediate vicinity, Herdade das Figueiras estate was one of the largest rural employers of the 19th century.

Branca's settlement developed rapidly, giving rise to a dense cluster, at the time where the settlement model used to include a road close to a hostel.

Here, we find the Apeadeiro de Lavre, built between 1902 and 1904. This railway halt served the line of Vendas Novas, by the time the monarch D. Carlos I ordered the building of Vidigal palace. In 2012, the line ceased passenger transport.

We also find the Igreja de Nossa Senhora da Conceição de Branca, a small church of recent construction with a single nave, practically in the center of the locality.

One of the many attractions of this commune is the Herdade das Figueiras property and its chapel. In 1949, Gustavo Matos Sequeira included it in the Artistic Inventory of Portugal: "A rustic house and property, in Coruche moorland, belonged to Mr. Jorge Machado Castelo Branco (Figueira). Center of a typical



cluster, in the style of the regional housing centers. Next to the Herdade is a hermitage dedicated to St Mary."

Long before the commune's creation in 1984, the greatest efforts were made in this direction, as there was already a very important population core

in the mid-20th century. Several important farming estates are located in Branca, of which stand out: Herdade das Figueiras, Monte da Pestana, Monte dos Pelados, Monte da Torre, Monte da Água Boa, Monte das Mestras, Monte da Abrunheira, and Monte do Trozoito.

Tourism

Branca is a place to feel. It is not enough to talk about it, tell its history or describe its landscape. A mystery surrounds the landscape, the land's cultivation and the secular wisdom of inhabitants. hospitality and sympathy recognized. From gastronomy to handicraft, as well as the strong rooting of its traditions, are many of the reasons to delight us with a walk on this land.

The civil parish of Branca enjoys a privileged location in terms of tourist attractions, due to its natural landscapes, its fauna and flora, and to the fact that it is very close to the Sorraia River.

It enjoys a rich traditional culture, transmitted orally through generations and diverging through the ages. Branca's civil parish is very proud of its architectural heritage, namely the main church, venerating Our Lady of the Conception, the private Chapel of Herdade das Figueiras, as well as several manor houses.

and also...

Branca's Culture and Sports Week – April

Festival in Honnor of Nossa Senhora da Conceição – August



Vendas Novas O Branca

stage



Distance 33 km Maximum altitude 150 km Cumulative increase 430 km Cumulative descent -488 km **Duration** 8h15m Difficulty (0-5) 3



The Alentejo song says: "I just came back from visitors. A few kilometers further on, next to first supplying ourselves with an appetizing Monte da Sesmaria Nova. bifana for noon, as we won't find any restaurant in today's stage until the village of We follow the Path towards Monte de Frades, Branca. If we come in November, with some a farm in the valley of Ribeira de Lavre. We luck we'll be able to see the Mostra das Sopas cross the estate through the middle of the (Soups Show), and add to our backpack a rice fields to the bridge leading us to the typical Alentejo "sopa de entulho"(meat and other bank of the stream, where we detour vegetable waste soup) or a homemade broth. to the left.

From where we are, we follow Avenida da We go around an airstrip, hidden within the República (coincident with the national forest, for 6 km on a sandy path between road N4), to the west and, at the second pine and cork oak forest, crossing once roundabout, we turn right under the railway again the railway line at the Lavre's train line, and at the next roundabout to the left, halt, closed to passengers since 2012. We to Estrada de Canha. A long stretch of road continue along the Herdade do Aszeiro road, awaits us along the N251-1, almost 9 km, passing through the middle of Monte da through an authentic avenue of wild pine Torre, following the Lavre stream to Monte trees that accompany us along the entire de Pelados. Here we move away from the length of the route. We pass Palácio do Vidigal Ribeira towards the north, in the direction of on the left, ordered by the king D. Carlos I, Branca civil parish, along the Caminho dos which is now a private property closed to Pelados.

the fields, I've already eaten/Today I'm going for the white gate with a yellow stripe, we turn a walk/I'm going to the "sale", I have a drink/I right onto the sand path and cross the Ribeira come back early in the morning". And we also de Canha stream. We continue 5 kms up a came to Vendas Novas, and now return to the slight hill, through a cork oak forest, until we Path early in the morning! But not without pass the train line very carefully, next to the

We cross the road (EN251) and enter an area of Branca, on the Estrada dos Alemães road, of plotted land, with many villas preceding the in front of the Parish Council, where today's arrival to the main cluster of the small village journey ends.

TIPS

Always carry water, supplies, sunscreen, a hat, waterproof, comfortable shoes, and a map.

PUBLIC ENTITIES

Branca Parish Council +351 243 606 116

SUPPORT

- CTT Post Office
- Bank/Cash Dispenser
- Coruche Tourism Office +351 243 619 072
- Nossa Senhora da Conceição da Branca Parish Social Center
- Tasca das Madrinhas
- Café Restaurant O Pintor
- Desigual Café/Pastry/Ice cream store

POINTS OF INTEREST

Nossa Senhora da Conceição Church

HEALTH

- Health Center +351 243 610 500
- Pharmacy

USEFUL CONTACTS

Canha Fire Department: +351 265 897 117 GNR Canha - National Republican Guard: +351 265 897 860

WARNINGS

For guestions related to accommodation, please contact the parish council.

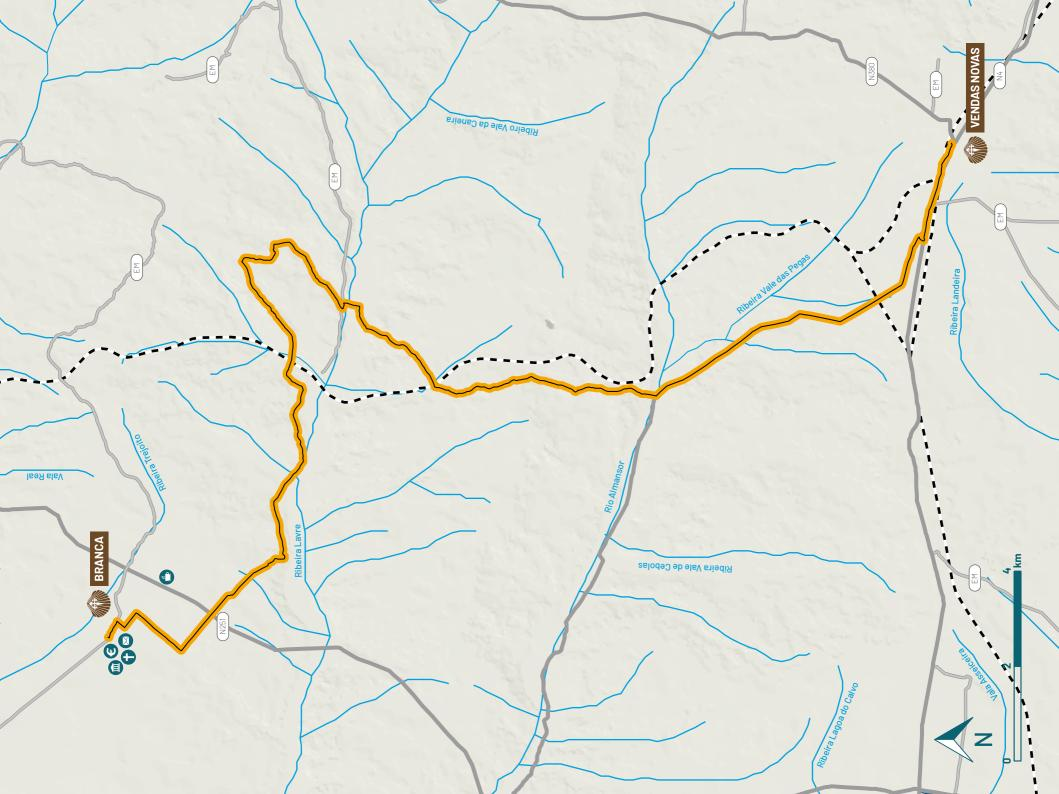
www.visitalentejo.pt www.visitribatejo.pt www.caminhosdesantiagoalentejoribatejo.pt



CODE OF CONDUCT

Do not leave the marked and signaled route. Do not approach cliffs. Pay attention to the markings. Do not dispose of organic or inorganic waste during the trail, take a bag for this purpose. If you see garbage, collect it, help us to keep the Paths clean. Beware of livestock, don't bother the animals. Leave Nature intact. Do not collect plants, animals or rocks. Avoid making noise. Respect private property, close gates and barriers. Don't light fires and be careful with cigarettes. Do not vandalize the Paths signage.





Branca O Santo Estêvão





Santo Estevão is rural commune located 16 km from Benavente (County seat), with a total area of 62.41 km2 and around 2000 inhabitants. according to the 2011 Census. The territory, besides the urban agglomerate, comprises many areas of cultivation and pasture and is located on the right bank of the river Almansor. The site of Foros de Almada, an integral part of the commune, is 5 km from the village.

Known over the years not only by the current toponym but also by Santo Estevão da Ribeira and Aldeia de Santo Estevão da Ribeira de Canha, it owes these names to the proximity of the river Almansor also called, at this crossing point, Ribeira de Santo Estevão or Ribeira de Canha.

Several archaeological finds, discovered in the area delimited

by the parish, point to the human presence in this region since prehistoric times. However, the earliest reference to this small urban center dates back to the 14th century:

The Inventário dos bens móveis e imóveis da Ordem de Avis (Inventory of movable and immovable property of the Order of Avis) dated 1364, refers to the herdades of Ribeira de Canha, among which the following is designated: "Item outra coirela acima de San Stevã que parte co Roi Gil e co Domingos Bugalho e seus ereos". Therefore, in this year there was already a chapel with Saint Stephen as a patron, although without certainties on its pastor. In the text of the Torre do Tombo of the same Order, made in 1561. one may conclude that, by this time, the hermitage already had its own pastor and "eighteen patrons".

Saint Stephen is the patron saint of the parish, which adopted the same toponym. Stephen, a Jewish deacon who spoke Greek, was the first Christian martyr. Excellent preacher, he was the object of great opposition and hostility, being at the end denounced and accused of blasphemy in the Sanhedrin (the supreme assembly of Jerusalem). He was taken out of the city and stoned to death

The village

A moorland area composed of hills and valleys, some farms and an enviable forest mantle rich in cork oak. But, it's in its population that lies the greatest wealth. Simple, honest and hardworking people who, for generations, dedicated themselves to work in the fields, on behalf of the considerable agricultural and livestock farms in the region. Monte do Zambujeiro, Monte dos Condes, Monte de Almada, Mata do Duque (Cadaval), Monte da Quinta and Monte do Termo should have a particular highlight. Rich in crop fields mainly of wheat and rice, and pastures dominated by cattle, horses, and pigs. Casa Cadaval, Manuel Luís Anastácio, and Anacleto de Moura were dedicated to the creation of brave cattle, also used in agricultural works.

At the beginning of the 60s of the 20th century, the Equipagem de Santo Huberto (Saint Hubert's Crew), dedicated to equestrian activities, settled in the village with a particular interest in fox hunting on horseback, with packs of trained dogs. The excellent natural conditions for the exercise of this sport brought to the region many national and foreign practitioners, enthusiasts of this modality.

The village is rich in biodiversity and stands out for the abundance of storks. It is integrated (together with the municipalities of Benavente and Samora Correia) in the Natural Reserve of Tejo's Estuary, one of

the wetlands of excellence for the stationing of migratory birds from Europe.

Over the years, the people of Santo Estevão have always been party lovers, whether it is religious or profane. The processions in honor of Our Lady of Conception and Saint Stephen, patron saint of the parish, outstand. The annual calendar is generous in cultural,

sporting and recreational activities, which involve not only its inhabitants but many visitors from the nearest localities.

The municipality is equipped with several collective facilities, namely: a community meeting house, a daycare center for the elderly with home support, a gymnastic sports pavilion, a kindergarten, pre-school and 1st Cycle, among others.



Parisch Church

Overlooking the river Almansor (also known as Ribeira de Santo Estêvão), the Parish Church must have its origins in the 14th century, when the locality is mentioned for the first time. In the 18th century, the parish priest was a member of the Order of São Bento de Avis (St Benedict of Avis), an institution that held rights over the locality since, at least, the 16th century. The church is a simple temple of a single nave that evokes the antiquity and relevance of the locality in this interior territory stretch.

and also...

Santo Estêvão Festivities – August Special Protection Area for the Birdlife of Ribeira de Santo Estevão

Covering the entire river valley, which includes the Site of Ornithological Interest, the Special Protection Area for the Birdlife of Ribeira de Santo Estevão is an area of alluvial soils, occupied by rice fields, a network

of channels skirted by tábua, surrounded by an area covered with cork oak, together with meadow pine. There also subsists a small palustrine area of the paul type, composed of a dense patch of willows and tábua. Vulnerable biotope (paul), important feeding area for Limosa limosa during winter (rice fields).

Branca O Santo Estêvão





Distance 17 km Maximum altitude 96 km **Cumulative increase** 156 km Cumulative descent -233 km **Duration** 4h00m Difficulty (0-5) 2



Some important agricultural properties are luxurious villas have been installed. At the end (sweet rice).

succeed each other on both sides of the road. with extensive forestry explorations of little violent death, just outside the village. landscape interest. The route can become a bit tedious, but the fire prevention and Full of history and traces of ancient defensive traveler's safety require it.

we enter into Mata do Duque forest, where necessary information for our stay.

located on this moorland in Coruche, where of the road, we turn right to the tarmac road, the origin of the most Portuguese dish, and further on we cross the N119, next to Cozido à Portuguesa, is legitimately claimed. Almansor riverbed. After 1.3 km, through the A place where different cabbages, sausages cultivated moorland and pastures, we come and vegetables are produced, the ingredients across Lusitano crossbreed horses, from of this wonderful stew. At the end we can't Herdade do Zambujeiro. In the Coudelaria forgetting the typical desert Arroz Doce António Guerriero's equestrian training center, there are coupling classes with sport horses.

From the asphalt of Estrada dos Alemães, We follow 2,7 km till the center of Santo we head to Branca's exit. After 3.5 km, the Estêvão civil parish, near the municipal road bifurcates and becomes now a sandy market. The name of this locality comes from macadam, which we follow in the right lane. the first Christian martyr, the Jewish deacon Stephen. With convicted opinions and Over the next 7 km, large enclosed estates attempts to convert to Christianity, he was accused of blasphemy and sentenced to a

fortifications, possibly from Roman times, this village belonged to the Order of Avis 500 m before we reach the N119 road, we in the 16th century. As usual, we go to the turn left and proceed, still by macadam, until local parish council in order to collect the

TIPS

Always carry water, supplies, sunscreen, a hat, waterproof, comfortable shoes, and a map.

PUBLIC ENTITIES

Santo Estêvão Parish Council +351 263 949 216

SUPPORT

- CTT Post Office
- Bank/Cash Dispenser
- Supermarket
- TAXI Santo Estêvão +351 917 323 679
- Monte de São José
- AL Hospedaria
- Monte dos Duques Hotel

POINTS OF INTEREST

- ← Santo Estêvão Church
- R Santo Estêvão Village
- Ribeira de Santo Estêvão Special Protection Area for the Birds

HEALTH

Pharmacy

USEFUL CONTACTS

Benavente Fire Department (Santo Estêvão section): +351 263 516 122

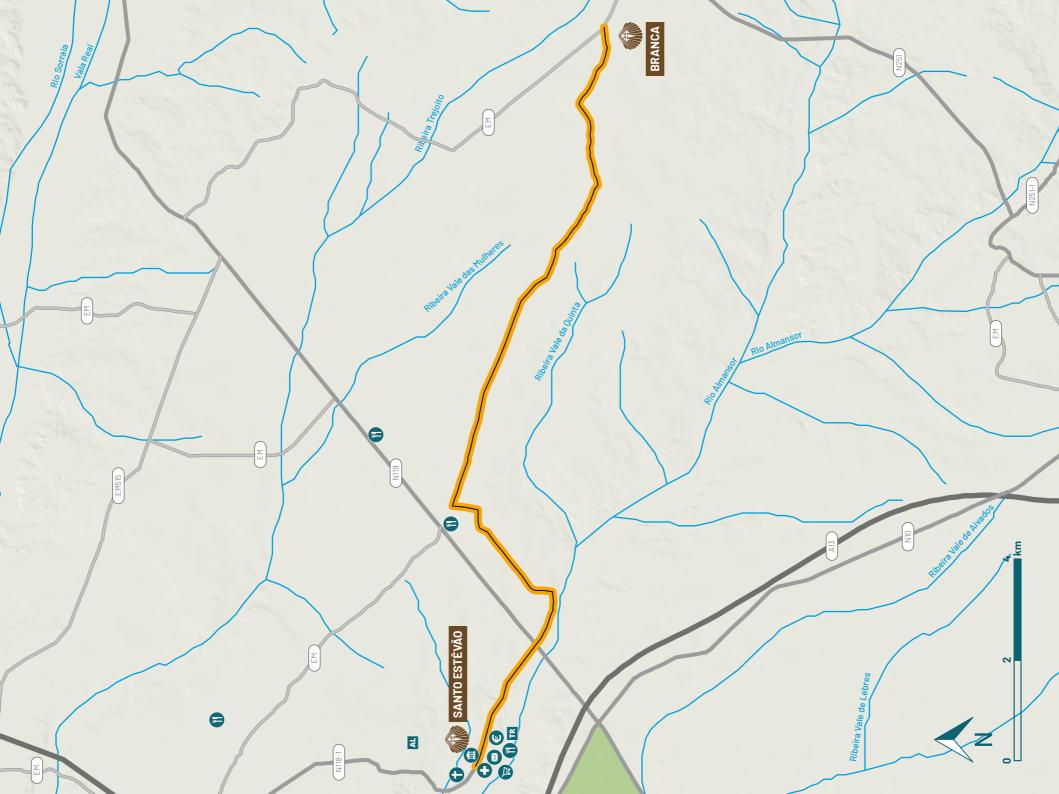
www.visitalentejo.pt www.visitribatejo.pt www.caminhosdesantiagoalentejoribatejo.pt



CODE OF CONDUCT

Do not leave the marked and signaled route. Do not approach cliffs. Pay attention to the markings. Do not dispose of organic or inorganic waste during the trail, take a bag for this purpose. If you see garbage, collect it, help us to keep the Paths clean. Beware of livestock, don't bother the animals. Leave Nature intact. Do not collect plants, animals or rocks. Avoid making noise. Respect private property, close gates and barriers. Don't light fires and be careful with cigarettes. Do not vandalize the Paths signage.







Samora Correia owes its name to D. Paio Peres Correia, conqueror of much of southern Portugal in the first half of the 13th century and Grand Master of the Order of Santiago.

The locality was a Santiago commendation since, at least, 1270. The configuration of the main church is the result of a great reconstruction campaign, begun in 1718 and completed very quickly. The interior was coated with azulejos dated from c. 1724 and attributed to the Lisbon Master PMP These tiles are one of the most complete iconographic projects dedicated to the life and apostolic legend of St lames in the Iberian Peninsula. pilgrim and preacher who baptized his tormentor Josiah, converted Hermogenes, defeated a group of masons who built a church (probably a pagan temple) contrary to the Church norms.

fountain of Santiago evokes the vanished Igreja de Santiago church, destroyed by the earthquake of 1909, that used to mark the village riverside front for centuries. The fountain was built in 1967 and has a niche with an image of St lames on the main face, and the rear face is decorated with a commemorative inscription of the building and a cross of the Order of Santiago.



Municipality Fountain

Possibly dating from the time of the village foundation, this fountain of Medieval construction was the object of several renovations. Despite that, it still preserves its original pointed arch that used to give access to a vaulted brick construction. In the 18th century, it was said that its waters were indicated for eye treatments.

In the village, there is also the Misericórdia de Samora Correia, which originates from an ancient chapel of Espírito Santo (Holy Spirit), possibly built in the transition to the 16th century. The church's current feature is the result of a deep reconstructive campaign completed in the 18th century. The main altarpiece dates from this period, integrating a painting with the theme of the Visitation of the Blessed Virgin to St Elizabeth (because visiting the sick is a mercy work), the throne of the Confraria do Espírito Santo's brothers, who continued

to manage the institution, and wooden sculpture of Our Lady of Mercy. The Misericórdia had an attached hospital, which is still recognizable in the surrounding architectural complex, and used to serve as a support for travelers passing by the village.



Municipal Museum of Benavente

Gathering a range of reference collections in the area of agricultural machinery, costume, photography, ceramics, and traditional crafts, the Municipal Museum was inaugurated in July 1980, housing a vast ethnographic collection gathered over some 40 years. It is housed in a former 18th century dwelling house and has a museological archive of twenty thousand pieces.

and also...

Procession to São Baco, Convent of Jericó – May Coutada Velha's Festival – June Festival in Honnor of N.ª Sr.ª da Paz – August Annual Fair and "Taverns" – September "Carolino" Rice Festival

In May, Benavente celebrates the "carolino" rice of Ribatejo marchlands, in a festival where the

gastronomy has, of course, a prominent place. At Praça do Arroz you can attend showcookings and tastings, and try out the many different dishes that share the main ingredient: the rice. Apart from the festival area, there are several restaurants that include at least one dish with "carolino" rice on the menu.



CENTRAL PATH

Santo Estêvão O Samora Correia Benavente



MUGE BENAVENTE SAMORA CORREIA Distance 26 km Maximum altitude 22 km Cumulative increase 211 km Cumulative descent -209 km **Duration** 6h30m Difficulty (0-5) 3



middle of the endless marsh of the Almansor 1207. river. If a hot day is foreseeable, it is advisable to do this stage in the early morning. The Finally, the marsh curves to the right and the under which we'll have to pass.

giving access to the domains of Companhia museum and library. das Lezírias. From here there is no doubt. We must continue straight ahead on the main We leave the city through Rua do Povo road, through the middle of the partially Livre and, in the end, we continue on the flooded marsh, with the exclusive company left until we reach the Sorraia riverbank, of flocks of a diversity of birds. Somewhere, which we'll follow until Benavente, arriving

We finish reinforcing our supplies in the hidden in the middle of the vegetation of a small Mercado de Santo Estevão market, in strategic hill on the left bank, is the Fortim the central street, as we have ahead a quest de S. João Baptista de Belmonte blockhouse, of 15 km until Samora Correia, through the an outpost of the Knights of Santiago, dated

temperature can reach unbearable levels, Path too, going straight to the street that and the only shadow we will find will be accesses the suburbs of Samora Correia, the one projected by the motorway viaduct an old and prosperous village and hunting area for the nobility, dedicated to D. Paio Peres Correia, Grand Master of the Order of At the end of the street is the old church Santiago. We walk along the Estrada do Brejo Igreja de Santo Estevão. Before arriving there, and, after Rua do Trabalho, we find the Igreja next to the wall of a white and blue manor de Nossa Senhora da Oliveira church, where house, we cross the indicated door and we admire the iconography, the frescoes access the dirt track of Monte Novo de Santo and azulejo panels dedicated to Saint Estevão property, crossing the river. We James' life in Portugal. In the same square follow the Path to the right, passing through of Portuguese cobbled pavement is the old the estate's agricultural facilities, until we Palácio do Infantado, from the 17th century find a wicket door on the property's fence, which, after being burnt, was adapted into a

Cabral Calheiros. On the left, we discover traces Santiago and the Order's Cross, in the Fountain of the walls that used to protect the village of Santiago. We finish this stage in the square of from the river floods, and the Cruz do Calvário the Municipality of Benavente, next to which are (Calvary's Cross), from 1644. A few meters the Tourism services.

by the north entrance, at Rua Dr. Manuel Velho ahead, we discover a niche with the image of

TIPS

Always carry water, supplies, sunscreen, a hat, waterproof, comfortable shoes, and a map.

PUBLIC ENTITIES

Benavente City Council +351 263 519 600

SUPPORT

- CTT Post Office
- Bank/Cash Dispenser
- TAXI Samora Correia +351 963 053 622
- TAXI Benavente +351 963 050 030
- Supermarket
- Restaurant Boa Viagem, Samora Correia
- Restaurant O Lagar, Samora Correia
- Restaurant Montagreste, Benavente

POINTS OF INTEREST

- Samora Correia Main Church
- Misericórdia de Benavente church
- lericó Convent, Benavente

- Infantado Palace, Samora Correia
- Concelho Fountain, Samora Correia
- Calvary Wayside Cross, Benavente
- R Benavente Pillory
- Benavente Agricultural Museum Nucleus
- Fields/Wheat Fields Biotope
- Montados de Quercíneas (Plantations)
- Alluvial Valleys
- Stone Pine Zones

HEALTH

- Benavente Health Center +351 263 516 775
- Pharmacy

USEFUL CONTACTS

Benavente Fire Department:

+351 263 519 790

Samora Correia Fire Department:

+351 263 651 122

GNR Samora Correia – National Republican

Guard: +351 263 650 020

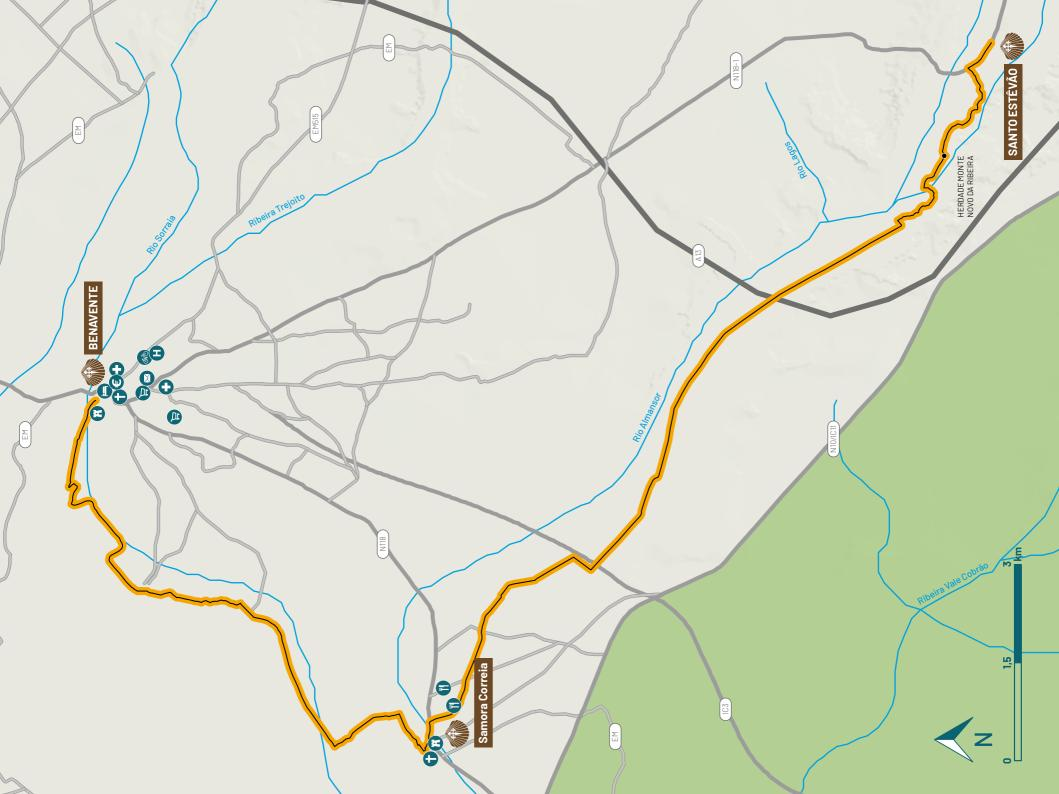
www.visitalentejo.pt www.visitribatejo.pt www.caminhosdesantiagoalentejoribatejo.pt



CODE OF CONDUCT

Do not leave the marked and signaled route. Do not approach cliffs. Pay attention to the markings. Do not dispose of organic or inorganic waste during the trail, take a bag for this purpose. If you see garbage, collect it, help us to keep the Paths clean. Beware of livestock, don't bother the animals. Leave Nature intact. Do not collect plants, animals or rocks. Avoid making noise. Respect private property, close gates and barriers. Don't light fires and be careful with cigarettes. Do not vandalize the Paths signage.





Benavente O Muge

16

stage



The Way to Muge passes through Salvaterra de Magos where, among the obligations of its new residents, awarded with a charter by D. Dinis in 1295. was to build a main church. The building was the object of several modernizing campaigns, one of which was in the 16th century, period to which belongs the baptismal font. Damaged by the earthquake of 1755, the reconstruction project of Igreja Matriz de São Paulo integrated tiles from azuleio Lisbon workshops and paintings by the artist Bento Coelho da Silveira. It is a monumental church whose facade was designed to contain

two towers that were never built. The tube organ, authored by the most famous organ builder of the time, António Machado and Cerveira, dates from 1825.

Here you can also find the royal palace, of medieval origin, whose Hall was known to have hosted the ceremony of the marriage contract signature between the Infanta D. Beatriz, daughter of D. Fernando I, and King D. João I of Castile, an event that precipitated the revolution of 1383–85. The whole was rebuilt at the beginning of the 16th century by Prince D. Luís, who is credited with the patronage of

the Renaissance palatine chapel, enlarged by Filipe I and D. João V. Fairly damaged by fires and demolitions in the 19th century, there only remains a pale image of the splendor the palace used to have, especially in the height of baroque time, when he had an opera house where many shows were performed.

Muge was an important site during the Roman period, mainly because of the proximity of Sabugueiro fluvial port, to which a uilla was associated.

The bridge is composed of a large, perfectly round arch, joined

by two other arches, probably built in medieval times. It was an important point of passage for those who were going to the province capital, Scallabis (Santarém).

It was in Paço de Muge that King D. Manuel, in 1496, decreed the expulsion edict of Jewish and Muslim minorities. A locality that belonged to the Dukes of Cadaval, where they build their palace. We can also find here the main church, built at the end of the 13th century by the patron saint of Salvaterra de Magos, and held for centuries by the monastery of Alcobaça. The ensemble evolved into a Baroque temple,

as the local Council obliged the monastery to rebuild the building from 1712 presenting a ruin menace. It is a temple of notable urbanistic impact, with a large and monumental façade, to which corresponds an interior of a single nave with two side chapels, where the altarpieces in Joanine wood carving stand out.





Escaroupim

A fishing village by excellence, it was formed in the 30s of the 20th century by fishermen from Vieira beach in Marinha Grande, who took advantage of winter to transfer the fishing activity to the river Tejo. With seasonal use, the village is made up of rudimentary wooden constructions settled in stakes on the river, which guaranteed them protection against floods. Beyond these constructive aspects, the village is distinguished by the gaudy color of the boats and houses.

and also...

Festivities in Honnor of Mártir São Sebastião – August Muge's Pottery

Archaeological excavations have discovered traces of a Roman pottery furnace in Muge. Since then, the potter's wheel didn't stop. In the typical Muge pottery, everything is executed as in the past: the potter hands knead the clay which, after being molded, is dried and cooked in a wood-fired oven.

Sometimes the potters paint the pottery pieces, but the most common in Muge is the glazed clay. Pieces such as water containers, vases, pots, jars, and jugs emerge from the potter's wheel. In spite of its antiquity, the pottery of Muge continues to develop thanks to the potters' effort and commitment, contributing to the maintenance of the clay work tradition with their art.

Benavente • Muge

stage



Distance 19 km Maximum altitude 19 km **Cumulative increase** 182 km Cumulative descent -185 km **Duration** 4h30m

Difficulty (0-5) 2



We return to Praça do Município to begin that take place regularly. Continuing along riverbanks. We cross the river over the white renovation works during the Rococo period. pedestrian bridge, on the right, and continue along the trail in the strip that separates the We pass the bridge over the Vala Real (Royal cultivated lands. We pass under the viaduct of Valley), which was used to the transport of the N118 national road and continue the path goods and for the royal family's boat when through the fields.

the road. In any case, 1 km ahead we'll have original state for the tourists. to do it, in a dangerous intersection, following on the left through the secondary road to We leave Escaroupim still on Rua do Tejo, Salvaterra de Magos. If we would choose the which bifurcates a little further on. We follow right we would find Aldeia do Peixe, about 5 km beside the Sorraia river, a place with many campsite and continues on a pleasant and records of the "avieiros" fishermen culture.

enter the village through Rua do Tejo where, could go to Ponte Rainha D. Amélia bridge right at the entrance, we find the Falcoaria over the Tejo and, from there, intersect with Real (Royal Falconry). If you have time, watch the Path to Santiago coming from Lisbon, by a demonstration of this art, in the sessions the Tejo river northern bank.

today's stage and head towards the river Rua do Tejo, we observe a small "marina" on Rua Dr. Ruy Azevedo, along the pleasant and, on the right, we also find the Capela Real garden Jardim da Fateixa, on the Sorraia (Royal Chapel), from the 17th century, with

they visited this locality. Soon we arrive at the junction that indicates the picturesque village Still avoiding the busy and narrow N118 road, of Escaroupim to the left. Here, we take a we get into the side fields, which may be break to visit the museum, the stilts port and submerged, thus forcing us to go up back to the old "avieira" houses, preserved in their

the road on the left that takes us to the fresh path for 4 km through the Escaroupim Forest until a level crossing. Shortly after, we At the end of the Estrada do Convento, we arrive at a crossroad where, turning left, we abundant around here. As we explore the village, history. we can find the Roman bridge of Muge in the

Since this is not our option, we move on to the north, with 400 m of extension, which served entrance of Muge, looking for the Parish Council part of the Roman road that used to connect the street, where we rush to ask for directions about Alentejo to Santarém. Before the day ends, we the available accommodation, which is not rest at Casa Cadaval, an estate with 400 years of

TIPS

Always carry water, supplies, sunscreen, a hat, waterproof, comfortable shoes, and a map.

PUBLIC ENTITIES

Muge Parish Council +351 243 581 130

SUPPORT

- CTT Post Office
- Bank/Cash Dispenser
- **Escaroupim Camping**

POINTS OF INTEREST

- 1 Nossa Senhora da Conceição Church
- 1 Nossa Senhora da Glória Chapel
- Muge Roman Bridge

- Duke's Palace Cadaval House
- Muge Shell-middens
- Rainha D. Amélia Railway Bridge
- Muge Pottery

USEFUL CONTACTS

WARNINGS

For guestions related to accommodation, please contact the parish council.

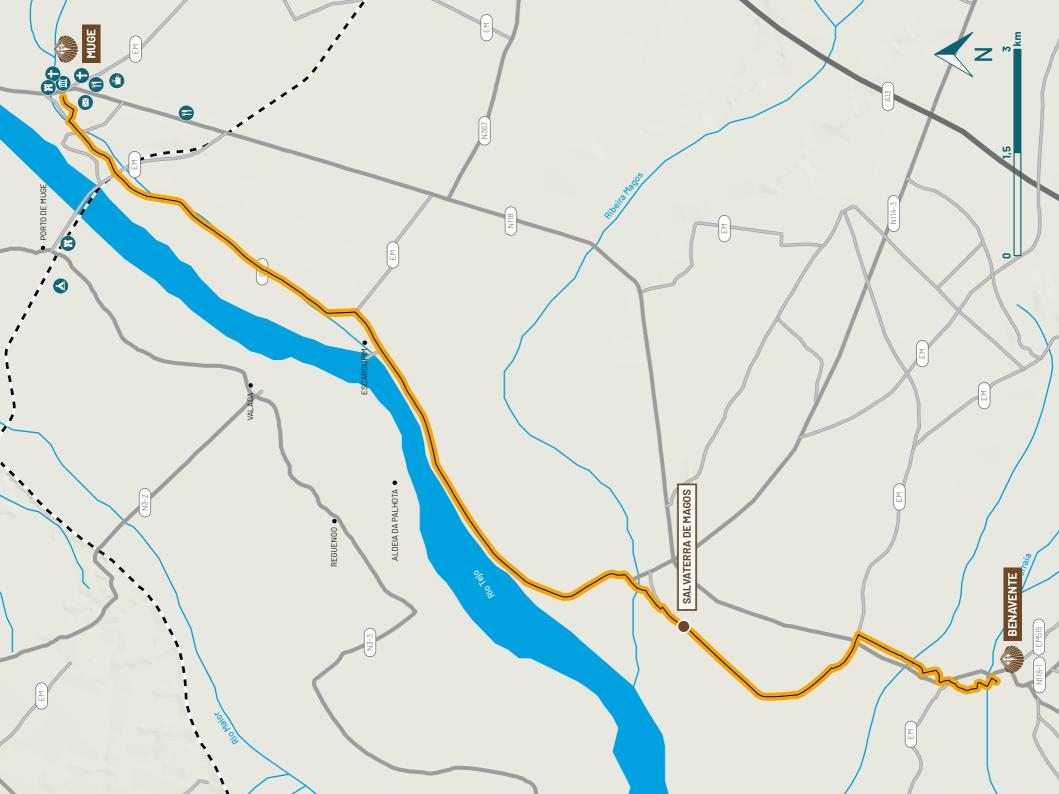
www.visitalentejo.pt www.visitribatejo.pt www.caminhosdesantiagoalentejoribatejo.pt



CODE OF CONDUCT

Do not leave the marked and signaled route. Do not approach cliffs. Pay attention to the markings. Do not dispose of organic or inorganic waste during the trail, take a bag for this purpose. If you see garbage, collect it, help us to keep the Paths clean. Beware of livestock, don't bother the animals. Leave Nature intact. Do not collect plants, animals or rocks. Avoid making noise. Respect private property, close gates and barriers. Don't light fires and be careful with cigarettes. Do not vandalize the Paths signage.





Muge O Santarém









In the commune of Almeirim, before arriving at Ribeira de Santarém, the Igreja de Santa Marta, in Benfica do Ribatejo, inspires a visit. It was built in the 18th century as a chapel of Quinta de Santa Marta, an extensive agricultural estate that dominated the region since the late Middle Ages. The ensemble was fully restored in the late 20th century, as attested by the commemorative inscription placed on the main façade.

Gate of Santiago

It was the main door of Santarém castle, for that reason called "Porta da Alcáçova", whose first mention dates from 1249. The present designation derives from the invocation of the church where the sidewalk connecting the plateau's spur of the plateau to the river used to pass. Until the 16th century, it also served as access to the village, through a way considered unrecoverable in 1797. In it, one can see a "Fernandinos de Portugal" coat of arms that documents the town walls reinforcement. There is also no memory remain of the Hospital de Jesus Cristo, which was located in this pathway and allowed the support of pilgrims and travelers who came to the city. It is currently crossed by the numerous pilgrims of the Way to Santiago.



Alcorce Brigde

Built between the end of the 19th century and the first half of the14th century, the Alcorce bridge was the main city exit to the north, towards Tomar and Coimbra, crossing the Vala de Alcorce or Palhais, a small affluent of Tagus river. Endowed with four round arches, it also exhibits a structure with two rampant hauls, as was frequent in the Romanesque bridges. In front of the bridge, on the side of Ribeira de Santarém, is the fountain of Palhais, the last source for those who left Santarém towards north.





Church of Santa Maria da Alcáçova

This church, the religious seat of the power established by the Order of the Temple in the city after the conquest of 1147, was built around 1154 and instituted as a royal chapel by D. Afonso Henriques. Three years later, it was constituted as collegiate and enjoyed of ample protagonism in Middle Age. The current church, where Roman capitals have been reused as a mark of the temple's prestige and antiquity, is the result of a campaign of the first decades of the 18th century. The campaign was sponsored by D. Rodrigo Teles de Meneses, descending from a family with great tradition in the city.

and also...

Santarém Municipal Festivities – March
Santarém's National Gastronomy Festival –
October

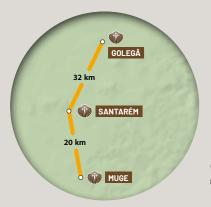
Agriculture National Fair/Ribatejo's Fair

It is the biggest tourist attraction in the country, considered one of the most important of Europe, in

the agriculture area, and takes place during the month of June. It is known for its rich ethnographic values, patented at the International Folkloric Festival, bull races, *campinos* (cattle herders) races, halter games, bullfights, equestrian competitions, and horse raids, among others.

Muge O Santarém





Distance 20 km Maximum altitude 37 km **Cumulative increase** 127 km Cumulative descent -123 km **Duration** 4h30m Difficulty (0-5) 2



bridge in front of us, but we don't cross it, quality. continuing instead to the right under the viaduct of the N114 national road, until we We enter Rua Direita towards the village find another bridge over which we cross the center, former land of fishermen, now "just" Muge stream.

Sebastião, for example, we can find traces appropriate setting. of circular huts of logs and clay, silos on the ground to preserve food, and graves ritualized After 3.5 km, we enter the village of Tapada. with ochre and stones under their heads.

through a narrow rural road, we advance was the third largest bridge in Europe. On through the immense cultivated or fallow the opposite bank, on the right, we head to areas that lead to Benfica do Ribatejo. Nearby, Santarém stream, to avoid walking up to the the vineyard becomes predominant, in a city now, which we'll try to visit later.

Leaving from the Parish Council, we turn left region whose wines have been increasingly to Rua Almirante Reis, accompanying the recognized and the main wineries (to visit!) building of Casa Cadaval. We have the Roman already assume high levels of production and

of "campinos" (bull herdsmen), full of courage and dressed up, with the red hat, while Archaeological sites with large accumulations dancing the Ribatejo fandango. We leave of shells, animal remains and hundreds of the village also through Rua Direita again. At human skeletons of a species not yet fully the crossroad to Cortiçóis we turn left and identified, which have lived here for about 5 continue along the Vala de Alpiarça. We pass thousand years, the Concheiros de Muge, were under the motorway viaduct and turn left discovered along this stream. These are the again to cross Quinta do Casal Monteiro. We most famous and rich places of Portuguese take the opportunity to have lunch and enjoy prehistory. At the Concheiro da Moita do a degustation of the region's wines with an

By asphalt, we follow and climb a path to meet the N114 again. We now cross the Through a path of fine sand, first, and then Ponte D. Luís over the Tejo, which in 1881

We enter this old port of fluvial commerce century, that used to serve the local population, following the road N365 sidewalk, crossing which grew a lot between 1218 and 1260. At that the railway line and finishing the stage in the time, the bustling village was a building site to local Parish Council, which is eager to welcome support the construction of large monasteries in us. Behind us, we leave Igreja de Santa Cruz, a the region. beautiful Gothic church from the mid-19th

TIPS

Always carry water, supplies, sunscreen, a hat, waterproof, comfortable shoes, and a map.

PUBLIC ENTITIES

Câmara Municipal de Santarém, Divisão de Turismo +351 243 304 258

SUPPORT

- CTT Post Office
- Bank/Cash Dispenser
- Tourism Office +351 243 304 437

POINTS OF INTEREST

- Alcáçova Church
- Vale Figueira Main Church
- Misericórdia Church
- Santa Maria de Marvila Church
- Santarém Cathedral
- Diocesano Museum of Santarém

- Junqueira Fountain
- Alcorce Bridge
- São Tiago Gate
- Cabacas Tower
- Portas do Sol Belvedere Garden

HEALTH

- Santarém Hospital + 351 243 300 200
- Pharmacy

USEFUL CONTACTS

Santarém Fire Department:

+351 243 377 900

+351 243 333 122

GNR - Santarém Territorial Station:

+351 243 300 070

PSP - Public Security Polic: +351 243 322 022

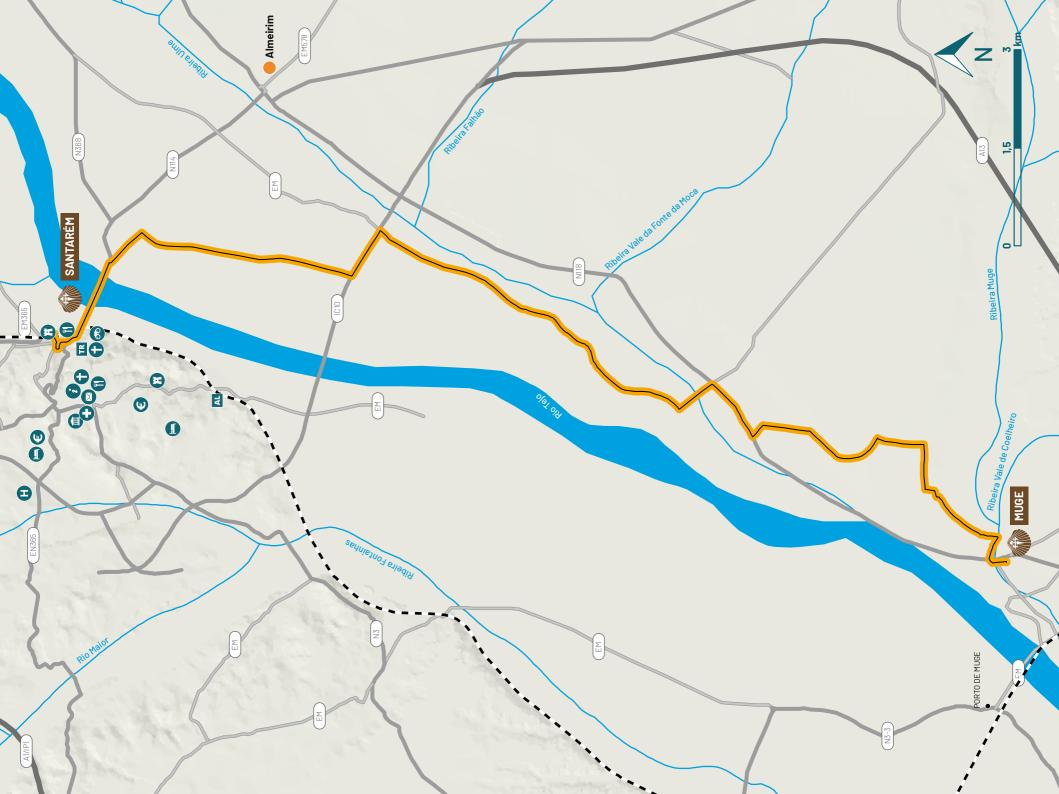
www.visitalentejo.pt www.visitribatejo.pt www.caminhosdesantiagoalentejoribatejo.pt



CODE OF CONDUCT

Do not leave the marked and signaled route. Do not approach cliffs. Pay attention to the markings. Do not dispose of organic or inorganic waste during the trail, take a bag for this purpose. If you see garbage, collect it, help us to keep the Paths clean. Beware of livestock, don't bother the animals. Leave Nature intact. Do not collect plants, animals or rocks. Avoid making noise. Respect private property, close gates and barriers. Don't light fires and be careful with cigarettes. Do not vandalize the Paths signage.





Santarém O Golegã

stage



after losé Saramago, the journey that gave origin to the work Viagem a Portugal, said that "the end of one trip is just the beginning of another. It is necessary to see what has not been seen, to see again what has already been seen, to see in spring what was seen in summer, to see by day what was seen at night ... We must return to the steps that were given, to repeat them, and to chart new ways". He would speak in a figurative sense and it would seem to refer to the Ways of Santiago. There are no records that he has followed it but that coincidentally, the Way crosses Azinhaga, the village where José Saramago was born in 1922.

Azinhaga

"In the midst of night peace, among the high branches of the tree, a star appeared to me, and then, slowly, it was hiding behind a leaf, and, while I was looking in another direction, like a river running silently through the sky concave, came the opalescent clarity of the Milky Way, the Way of Santiago, as we still called it in the village."

Signed by the sculptor Arnaldo Ferreira and dated 2009, the bronze statue of José Saramago evokes the figure of the only Portuguese writer to win the Nobel Prize for Literature (1998), who was born in Azinhaga and

spent part of his youth there. In the central square of the village, José Saramago (1922-2010) is sitting on a bench, as if observing the life of the locality that unfolds under his watchful eye.

The passage through Azinhaga can be enriched with the visit to the ruins of Capela de S. Sebastião. In 1570, raging the plague, the

inhabitants of Azinhaga erected a chapel dedicated to São Sebastião, patron saint against that epidemic. Much modified in the 19th century, it is currently in ruins. The Capela de São José, dated from the 17th century, has the peculiarity of keeping its original bell, bearing the name of its promoter (Gaspar Serrão, 1634), possibly an important



inhabitant of Azinhaga who lived in the palace fronting the temple, known today as Solar da Família Serrão de Faria. Also, the Igreia de Nossa Senhora da Conceição, the main church of Azinhaga, is a place of obligatory visit. Documented since 1297, church the still preserves the medieval coverings of the apse. At the end of the 16th century, the temple was transformed substantially by the Order of Christ, who established a commendation here. The building has gained monumentality, as well as the elegant interior with thin arches in the naves and a coffered cover in the main chapel. Until the end of the 18th century, the church was enriched with artistic and devotional elements. of which the polychrome carved altarpieces stand out.

Golegã

An obligatory point of passage for those who crossed the north of the Lezíria Ribatejana (Ribatejo marshland). An ancient tradition admits that the origin of Golegã was an hostel for travelers and pilgrims, served by the chapel dedicated to Our Lady of Albergaria. In the 17th century,

the local Misericórdia heritage was built around a hostel that existed in the vicinity of St Joseph's church. The Igreja Matriz da Golegã is one of the most important Manueline churches and seat of the Order of Christ local Commendation. Golegã's main church was built after 1501, probably by the architect Boytac (Boitaca), the first author

of the Mosteiro dos Jerónimos in Lisbon. The current feature of the temple is the result of a profound restoration carried out in the 20th century, when gilded woodwork altarpieces were removed, which had enriched the church in baroque times, and azulejo panels from the Convento da Graça, in Santarém, were introduced.



House-Studio of José Relvas

This chalet was the residence, laboratory, and studio of photographer José Relvas, built between 1871 and 1875, and completely restored between 2002 and 2007. It is a singular house-museum that evokes the importance of the photographic work of its promoter, but also his eclectic postmedieval and "postmanueline" taste. On the second floor, the photography studio privileged the use of iron and glass, whose light was controlled by mechanical processes for window darkening.

and also...

Expo Égua – May Olé Golegã – September

National Horse Fair

Feira da Golegã was born in the middle of the 18th century, known until 1972 as Feira de S. Martinho, date from which it became the National Horse Fair. Here,

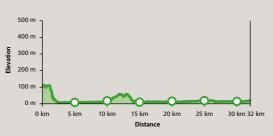
all the breeders are introduced and the best-thoroughbred horses are sold to the whole world. Golegā has long become the Capital of the Horse. In November it presents, through rallies, raids, equestrian games and exhibitions, exemplars of one of the most beautiful animals in the world: the horse.

Santarém O Golegã

stage

TOMAR GOLEGÃ 32 km SANTARÉM

Distance 32 km Maximum altitude 111 km Cumulative increase 204 km Cumulative descent -287 km **Duration** 8h00m Difficulty (0-5) 3



Before heading to the next stage of the (Sale) in the place where the village was born, Paths of Santiago, Golegã, we must convince and the name Golegã resulted from "Venda ourselves to leave behind the beautiful the viewpoint integrated into the old walls of Santarém, facing the river Tejo and the vast Roman road that connected Lisbon to Braga, fields of Ribatejo.

We proceed to the hidden Porta de Santiago gate, near the Igreja da Alcácova church, and descend the slope towards the Tejo, along the Santiago sidewalk, with some degree of difficulty. In the riverside neighborhood of Ribeira de Santarém, where the railway station is located, we find the Igreja de Santa Iria church, which displays a wooden The stage ends next to the Main Church, sculpture of a black Christ crucified but only adorned with a richly sculpted Manueline nailed to the cross by one arm.

of Alcorce, we meet again the fertile fields of Tejo's marshlands, in a succession of extensive farms, ditches and streams that lend a bucolic and muddy rural scenery to our accommodation units specially prepared for progress along the Path.

the previous one, with no difficulties worthy Azinhaga villages. "Galega" (Galician) would be the name given to an existing "Venda" Center Equuspolis, where it's all about horses.

da Galega" (Galician Sale). At that time, the panoramic balcony of the Portas do Sol, with site was highly frequented by travelers going from Santarém to the north, namely by the through Tomar. Maybe that's why the horse has assumed a central role, along with the wine and the bulls.

> In November, the most important National Horse Fair in the country attracts thousands of visitors who come to toast to São Martinho with chestnuts and "água-pé" (Piquette).

doorway, in front of which the old Estrada Real (Royal Road) between Lisbon and Porto used After crossing the small medieval bridge to pass. Behind it is the Tourism Office, where you can find out about the various options for your stay, which are expanded every year with new offers of hostels and other pilgrims and travelers to Compostela.

It is an equally extensive and flat stage, like If you feel like, don't miss to visit the Photography Museum Casa José Relvas, with of note, that crosses the Vale de Figueira and a studio unique in the world, from the very beginning of image capture, and the Cultural

TIPS

Always carry water, supplies, sunscreen, a hat, waterproof, comfortable shoes, and a map.

PUBLIC ENTITIES

- Golegã City Council +351 249 979 050
- Azinhaga Parish Council +351 249 957 140
- Golegã Parish Council +351 249 976 279
- Pombalinho Parish Council +351 249 459 401
- Pombalinho Community Meeting House +351 243 459 120
- Azinhaga Holy House of Mercy +351 249 957 129
- Golegã Holy House of Mercy +351 249 979 110

SUPPORT

- CTT Post Office
- Bank/Cash Dispenser
- Golegã Tourism Office
- TAXI Táxis Golegã +351 249 976 459
- ▲ Golegã Camping

POINTS OF INTEREST

- São José Chapel
- Azinhaga Main Church
- Golegã Main Church Nossa Senhora da Conceição
- Pombalinho Main Church
- Paul do Boquilobo Biosphere Reserve
- Quinta da Cardiga
- Carlos Relvas Studio-House
- EquusPolis Martins Correia Municipal Museum
- Typewriter Municipal Museum
- Rural Museum
- Museological Nucleus of the Portuguese Centre for Geo-History and Prehistory

HEALTH

- Golegã Health Center +351 249 979 180
- Pharmacy

USEFUL CONTACTS

Golegã Fire Department: +351 249 979 070 GNR - National Republican Guard: +351 249 979 030

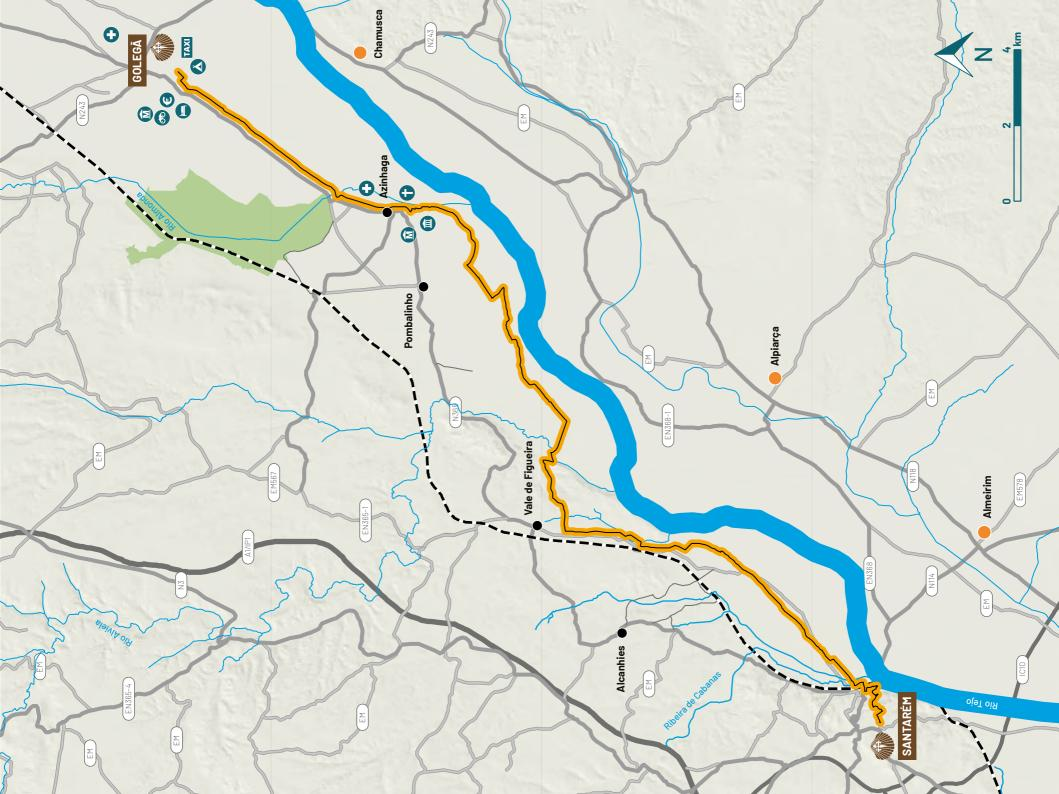
www.visitalentejo.pt www.visitribatejo.pt www.caminhosdesantiagoalentejoribatejo.pt



CODE OF CONDUCT

Do not leave the marked and signaled route. Do not approach cliffs. Pay attention to the markings. Do not dispose of organic or inorganic waste during the trail, take a bag for this purpose. If you see garbage, collect it, help us to keep the Paths clean. Beware of livestock, don't bother the animals. Leave Nature intact. Do not collect plants, animals or rocks. Avoid making noise. Respect private property, close gates and barriers. Don't light fires and be careful with cigarettes. Do not vandalize the Paths signage.






Golegã O Tomar (Center)



Golegã is a village of the Way, not only in the literal sense but mainly because, everywhere we look, we find evidence of the presence and passage of the travelers going to Santiago de Compostela. Being a smaller and quieter village than Santarém, it facilitates the relations between people of different nationalities and generations who arrive at a continuous rhythm, so services targeted to pilgrims appeared. Additionally, the rural picturesque atmosphere, the friendliness of the people and, of course, the good gastronomic offer. We feel good in Golegã!

Integrated on D. Afonso Henriques' donations to the Order of the Temple in 1169, Quinta da Cardiga had its own commander since the 14th century, which confirms the locality importance as part of the possessions of the Order of Christ. The current configuration of the palace dates back to a profound renovation carried out by Friar António de Lisboa, that preserved the tower of the

old Templar castle. The works 1617, in the time of his nephew, continued between 1592 and Friar Pedro Moniz.



e também...

Templar Festival – July

Visitable Collection - Museum of Matches

The Museum of Matches is a collection of 60,000 an Americal boxes, labels, and matchboxes, donated by Aquiles to London da Mota to the Council in 1980, conserved in the coronation.

Convento de S. Francisco. The collection was born with an exchange of boxes between Mota Lima and an American lady during a sea voyage, on their way to London for the ceremony of Queen Elizabeth II's



Golegã O Tomar (Center)

stage



Distance 29 km Maximum altitude 150 m **Cumulative increase** 389 m Cumulative descent -355 m **Duration** 7h15m Difficulty (0-5) 3



Today's stage is a "frontier" one, which the possession of the Order of Christ, the means that it connects the Ribatejo region historic Quinta da Cardiga still belongs to the with the central region of Portugal, ending imaginary of the population and those who in the city of Tomar, after about 30 km of visit it, with a halo of a certain mysticism. It is journey. Leaving the natural border of the one of the most impressive properties in the Tejo river in Vila Nova da Barquinha, almost country, unfortunately in an advanced state everything is gradually changing, but that's of degradation. However we can still see already another part of the Path...

rural road. We turn left and face a few flat place for the Knights Templar. kilometers flanked by extensive cornfields and plantations that take advantage of the We cross the leafy avenue that follows fertile land on this Tejo riverbank.

small village of São Caetano welcomes us north, to the village of Pedregoso, the final with some places that deserve our brief point of the Caminho de Santiago Central in passage, including a hostel for pilgrims the Alentejo and Ribatejo. Next, we enter the and the Ermida de São Caetano hermitage. municipality of Vila Nova da Barquinha and Donated to the Order of the Knights Templar the central region of Portugal. Have a good by D. Afonso Henriques, later transferred to Path!

the gardens and horticultural gardens, the palace, the chapel and the cloister, the barn To leave Golegã, we cross the village along and stables and even an old press. We can Rua D. Afonso Henriques, followed by Rua Dr. also admire the Christ's Cross on the façade Branco, to the outskirts of the city. We cross of the main house and the tower of the old the national road N243 and take the sand Templar castle. It was one of the guard posts path straight ahead until it ends in a narrow of the Order's militia, and a vital strategic

the palace façade to a small bridge over a polluted stream, where the asphalt ends. Before arriving to Quinta da Cardiga, the From now on, we continue the Path to the

TIPS

Always carry water, supplies, sunscreen, a hat, waterproof, comfortable shoes, and a map.

PUBLIC ENTITIES



Tomar City Council +351 249 329 800

SUPPORT



7 Tourism Office +351 249 329 823

HEALTH

Hospital +351 249 320 100



Pharmacy

USEFUL CONTACTS

Tomar Fire Department: +351 249 329 140

GNR – Tomar Territorial Station:

+351 249 320 060

PSP Tomar - Public Security Police:

+351 249 328 040

Tomar Civil Protection: +351 249 324 030

www.visitalentejo.pt www.visitribatejo.pt www.caminhosdesantiagoalentejoribatejo.pt



CODE OF CONDUCT

Do not leave the marked and signaled route. Do not approach cliffs. Pay attention to the markings. Do not dispose of organic or inorganic waste during the trail, take a bag for this purpose. If you see garbage, collect it, help us to keep the Paths clean. Beware of livestock, don't bother the animals. Leave Nature intact. Do not collect plants, animals or rocks. Avoid making noise. Respect private property, close gates and barriers. Don't light fires and be careful with cigarettes. Do not vandalize the Paths signage.





WAYS GUIDE

Caminhos de Santiago

Alentejo e Ribatejo

Central – via Tagus Way **Eastern** Way





Vila Franca de Xira (Lisboa) • Azambuja

1

stage

The origin of Azambuja possibly dates back to the 3rd century BC, when the Romans invaded the Iberian Peninsula. At the time, they called it *Oleastrum* (olive tree oil), probably for being very rich in olive oil and having a strong production of it.

Later, inhabited by the Arabs, it was named Azzabuja, meaning wild olive grove, which leads us to think that perhaps the "Roman" olive trees no longer existed.

1147. Azambuia was reconquered to the Arabs by D. Afonso Henriques, who gave it to D. Childre Rolim as a reward for his heroism and for deviating himself from the Crusade to the Holy Land to help him in the Siege of Lisbon. D. Childre Rolim populated it and named it Vila Franca, However, the village lost its name after a short time. D. Childre or D. Xira (as he was also known) was later the founder of Vila Franca de Xira and, after moving to the new site, with the purpose of construction and settlement, the village had to resort to the old name attributed by the Arabs, becoming known as Azambuja.

The village of Azambuja was granted a charter by D. Sancho I in 1200, confirmed by D. Afonso II in 1218. In 1513 it had a new charter passed by D. Manuel.



Main Church of Azambuja

The church was built in the middle of the 16th century, a period to which correspond the main and lateral portals, both Mannerists. The main chapel, especially its vault, still recalls Manueline influences, with broad ribs and keystones. The church has the particularity of having the south lateral portal more monumental than the western since it's the one facing the main square of the village. The essence of its filling dates from a period of about 100 years, between the end of the 16th century and the end of the following century. The Tree of Jesse, placed in the altarpiece of Our Lady of the Rosary, dates from 1595. The canvas referring to the Calvário (Calvary) is attributed to the workshop of the painter André Reinoso. Also worthy of note is the 17th-century azulejo flooring and the proto-baroque altarpiece dating from 1686 and done by the engraver Manuel da Fonseca.

Since the beginning of your journey, in Vila Nova da Rainha, you must have noticed a profusion of blue arrows alongside the yellow ones that signal the Caminho de Santiago. And, when you find the first signpost of the Way you will notice that there is also another mark, the Caminho de Fátima, here the one of Tejo. In fact, up to Santarém, the pilgrims' journey to the Santuário de Fátima coincides with the one to Santiago. So, you will certainly have fellow Way travelers, particularly in May and October, during which, on the 13th of each of these months, the most important celebrations take place.

In 1531, due to an earthquake of great magnitude, Vila de Azambuja was badly damaged. Azambuja is connected to the Tejo by means of the so-called Vala Real de Azambuja, a ditch which comprises an extension of 26 km, built by Marquês de Pombal in 1748 with the purpose of irrigating fields.

In the south, the countryside is characterized by the fertile and verdant plains of the Lezírias (marshlands), by the horses and herds of wild cattle, which leads Azambuja to be closely linked to the world of bullfighting - the "Festa Brava". In the north, the dominant economic activity is agriculture: intensive and familyoriented polyculture.

addition to the great importance of the primary sector in the commune's development of the county, Azambuja has become heavily industrialized. Benefiting from its exceptional location and excellent accessibility, namely the A1 and the railways, it has attracted investment from accredited companies, both nationally and internationally, which foster the economic and mainly through job creation.

social development of the region,



Parisch Church of Santa Marta - Vila Nova da Rainha

The legend says that it was in this church that D. Nuno Álvares Pereira married Leonor de Alvim on August 15, 1376. The church must date from the 13th century, at the time in which the village began to gain importance in the royal itineraries from Lisbon to the north. The current temple is the result of a reconstruction carried out in the Baroque period, possibly following the earthquake of 1755, as the main façade denounces. In the interior, the long blue and white azulejo cycle, from the second half of the 18h century, depicting scenes from the life and legend of Santa Marta, stands out.

and also...

ÁVINHO - Wine and Taverns Festival - April **Snail Festival** – June

Centennial May Fair

The May Fair is the great banner of Azambuja's identity and visibility. Fruit of a persistent socioeconomic rebirth and a constant socio-cultural re-creation, the Fair is recognized as the most popular of Ribatejo for

its popular involvement.

The event is the cultural celebration of a community and people who has Tauromachy inscribed in its identity and cultural matrix. It is now a place and moment of conviviality and sociability, annually shared by Azambuja with thousands of visitors.

Vila Franca de Xira (Lisboa) 🔾 Azambuja





Distance 26 km Maximum altitude 22 km Cumulative increase 211 km Cumulative descent -209 km **Duration** 6h30m Difficulty (0-5) 3



Raposo, "Ribatejo")

do Tejo (Tagus marshlands) to the small town Atlantic to Brazil! of Vila Nova da Rainha, which is "da Rainha" (of the Queen) because it was in Santa Marta Main After the railway station, with the city of Countable, who was largely responsible for the married in the 14th century.

We pass the only bridge over two rivers (Ota The trail that takes us to Azambuja ends by and Alenquer) in Portugal and enter the village at lunchtime, where the perfect symbiosis return to the N3 road, arriving right at the between the marshland and the Tejo river southern entrance of Azambuja, a city with takes the form of a typical "Caldeirada à centuries of history. Turn left at the intersection Fragateiro" (fish dish), accompanied by good and follow Avenida de Valverde. bread and wine. But we mainly remember produced nearby in the village of Maçussa!

N3 towards the railway halt and, following the Paraíso church, in 1555.

"The Tejo unites different feelings, as if it wanted Avenida Gago Coutinho, we see on the left to be the elder of a large family that everyone the wide terrain where the national aviation admires and respects." (Francisco Hipólito cradle was once located, inaugurated in 1915. In this Aviation School of Vila Nova da Rainha. Sacadura Cabral was a pilot instructor and The Tejo is also the link that unites the regions of later, in 1922 together with Gago Coutinho, he Lisbon and Ribatejo, guiding us along the Lezírias would make the first air crossing of the South

Church that king D. Nuno Álvares Pereira, the Azambuja on the horizon, we follow the railway line, an occasion to enjoy the Tejo alluvial independence of the Portuguese Kingdom, got valleys, and the abundant bird life with the Stork and the famous Royal Heron well represented.

passing under the railway viaduct and we

a surprising and unique Chèvre cheese, It was here that the Comendadeira do Mosteiro (Monastery Commander) de Santos da Ordem de Santiago da Espada, built the We leave the village crossing the busy road Igreja da Confraria de Nossa Senhora do

This stage finishes in the Praça do Município, an saint Nossa Senhora da Assunção, where the ample square topped by the church of the patron most diverse local festivities take place.

TIPS

Always carry water, supplies, sunscreen, a hat, waterproof, comfortable shoes, and a map.

PUBLIC ENTITIES

- Azambuja City Council +351 263 400 400
- Azambuja Parish Council +351 263 402 647
- Vila Nova da Rainha Parish Council +351 263 853 360
- Santa Casa da Misericórdia de Azambuja +351 263 418 602

SUPPORT

- CTT Post Office
- Bank/Cash Dispenser
- Tourism Office +351 263 400 476
- TAXI Táxis

POINTS OF INTEREST

- ♠ São Sebastião Chapel
- Senhor Jesus da Misericórdia Church
- Santa Maria das Virtudes Church and Convent

- Nossa Senhora da Assunção de Azambuja Main Church
- Sebastião Mateus Arenque Municipal Museum
- R Azambuja Library
- Industrial Chimney in the Urban Garden
- Aviation Panels, Vila Nova da Rainha
- Azambuja Pillory
- Azambuja Landmark
- Lezíria Ribatejana (Marshland)
- Tagus River
- Vala Real

HEALTH

- Azambuja Health Center +351 263 407 600
- Pharmacy

USEFUL CONTACTS

Azambuja Fire Department:

+351 263 401 144

GNR - Azambuja Territorial Station:

+351 263 418 841

Vila Nova da Rainha Civil Protection:

+351 263 403 720

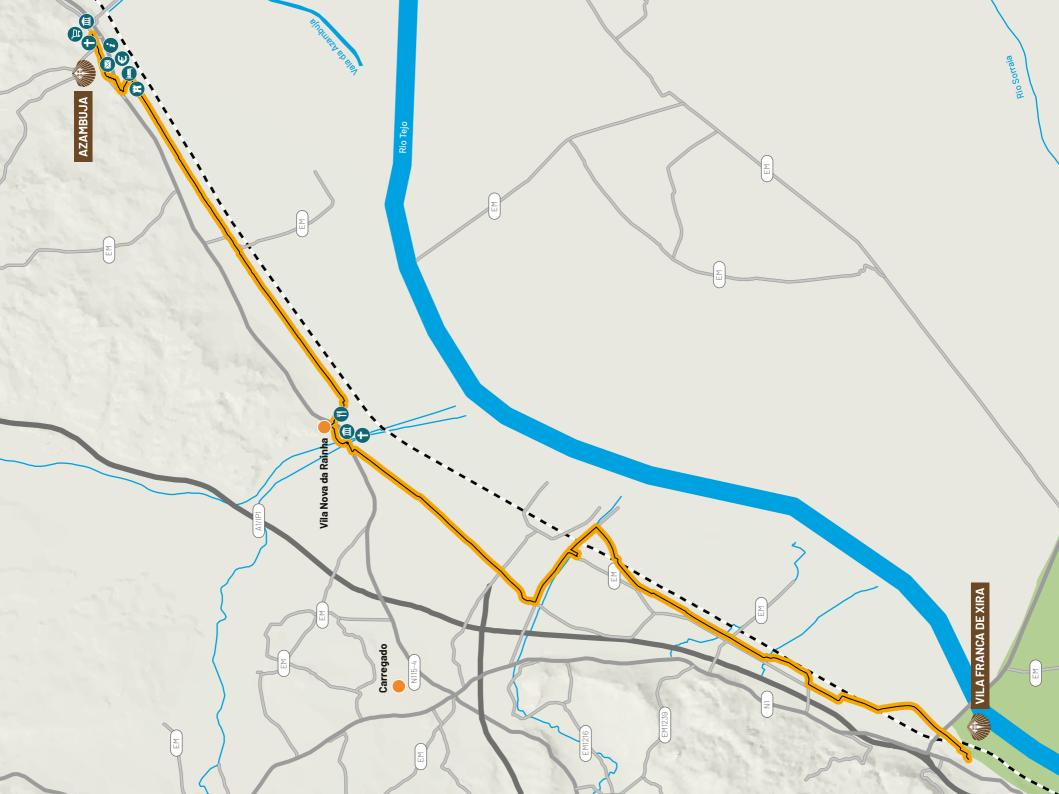
www.visitalentejo.pt www.visitribatejo.pt www.caminhosdesantiagoalentejoribatejo.pt



CODE OF CONDUCT

Do not leave the marked and signaled route. Do not approach cliffs. Pay attention to the markings. Do not dispose of organic or inorganic waste during the trail, take a bag for this purpose. If you see garbage, collect it, help us to keep the Paths clean. Beware of livestock, don't bother the animals. Leave Nature intact. Do not collect plants, animals or rocks. Avoid making noise. Respect private property, close gates and barriers. Don't light fires and be careful with cigarettes. Do not vandalize the Paths signage.





Azambuja O Santarém



stage

In Santarém, a city of great importance to the Order of Santiago, you must visit the Marvila Church, built by the Templars in 1147, with rents offered by the Bishop of Lisbon. Enriched in the 17th century by D. Manuel, its walls are a testimonial of azulejo panels decorative art. Take time to admire the symbolic-cultural richness, the armillary sphere, the Christ cross, the fleurs-de-lys, and the heraldic weapons.

On the way to the top of the hill, we enter the citadel protected by the Muralha (Wall), through Porta de Santiago (Santiago Gate), used by thousands of pilgrims. Here you can observe the "Fernandinos of Portugal" coat of arms, which documents the reinforcement of the village walls. Already at the top, visit the

"Avieira" Culture

In the middle of the 19th century, fishermen from the north fled the harsh conditions of the sea and moved to the Tejo and Sado areas, settling on their riverbanks, which provided them with fish all year round. The particular way of life of these populations, the palafitte houses and docks, and the typical boats, the bateiras, are testimonies that you can still find and visit in this part of the Way, first in Avieira Porto da Palha village, and more to the north, 1 km after the entrance of Reguengo, in the village of Palhota.

Igreja de Santa Maria da Alcáçova church which, after the conquest of Santarém to the Moors by D. Afonso Henriques, was founded by the Templar Knights, masters of Santarém's ecclesiastic, in 1154.

Finally, stop to visit the museum of Torre do Relógio (Clock Tower) and discover the 8 calabashes, or gourds, associated with the

king's legend. By necessity, the village asked the king a Clock Tower. During its construction, the king, who already suspected that public monies were being mismanaged, was very displeased during his visit. Thus it is said that the king had eight calabashes placed, symbolizing the hollow head of the work's architects, to the shame of the village.





Azambuja O Santarém

stage



Distance 33 km Maximum altitude 110 m **Cumulative increase** 262 m Cumulative descent -162 m **Duration** 8h00m

Difficulty (0-5) 3



To leave Azambuja, we overcome again the which we follow, among cultivated fields to unavoidable barrier of the railway line. We lose sight, until Aldeia do Reguengo. get immediately into the immensity of the marshland, following the road for 1.5 km until As a curiosity, we suggest here a detour of we reach Vala Real, where we deviate to the 1 km towards the river Tejo, to the site of left and follow the main canal, and then a Palhota, where there are important records of secondary canal, on your right.

If you come with time, in the place before the road exit follow instead the detour From Reguengo to Valada, we walk 2 km to the right through the cultivated fields, and discover this section of Vala Real until its mouth (about 3.5 km), a canal with a total length of 26 km built at the behest of Marquês de Pombal, in the 18th century. Near Head to Rua da Cova da Onça, along the dyke the mouth, be sure to appreciate the natural charm of the surrounding flora and fauna and find the Palácio da Rainha. Although it is have the option to take the additional 2.5 km in an advanced state of degradation, it was road to Muge and pass over the century-old a landmark at the end of the 18th century, Rainha D. Amélia bridge over the Tejo. functioning as a warehouse and hostel to support the group of steam boats that Before proceeding to Santarém, make sure circulated in the Tejo.

again the almost deserted road, through of dirt track ahead, before reaching the tarmac

the so-called "Avieira Culture", candidate for National Heritage (see box).

without history, but we advise you to stop and recover your energy in this small but typical Ribatejo village.

on the Tejo riverbanks until Porto de Muge, an old resort in Roman times. From here you

you have all the supplies and water needed, because you won't find other support points We come back to the previous point and, until the end of this stage. Entering through at the end of the secondary canal, we reach Rua do Sabugueiro, you now have about 10 km

road that passes under a viaduct and flanks the of a fountain in the middle of the arduous climb. airfield, then passing through the village of Onias, The water is unsuitable for drinking, but the tanks already in the city vicinity. On your left you will refresh our sore feet and soul... now have to face the final ascent of the Calcada We finally enter Santarém and head for Largo da Junqueira sidewalk which, on hot days, turns Cândido dos Reis square. In front of the mall you out to be a real ordeal! Maybe that's why, almost will find an interpretative panel that marks the 200 years ago, someone wanted to ease the place where the Paths of Santiago and Fátima pilgrims suffering and ordered the construction split.

TIPS

Always carry water, supplies, sunscreen, a hat, waterproof, comfortable shoes, and a map.

PUBLIC ENTITIES

Câmara Municipal de Santarém, Divisão de Turismo +351 243 304 258

SUPPORT

- CTT Post Office
- Bank/Cash Dispenser
- 7 Tourism Office +351 243 304 437

POINTS OF INTEREST

- Alcáçova Church
- ♠ Vale Figueira Main Church
- Misericórdia Church
- Santa Maria de Marvila Church
- Santarém Cathedral
- Diocesano Museum of Santarém

- M Junqueira Fountain
- Alcorce Bridge
- São Tiago Gate
- Cabaças Tower
- Portas do Sol Belvedere Garden

HEALTH

- Santarém Hospital + 351 243 300 200
- Pharmacy

USEFUL CONTACTS

Santarém Fire Department:

+351 243 377 900

Santarém Fire Department:

+351 243 333 122

GNR - Santarém Territorial Station:

+351 243 300 070

PSP – Public Security Polic: +351 243 322 022

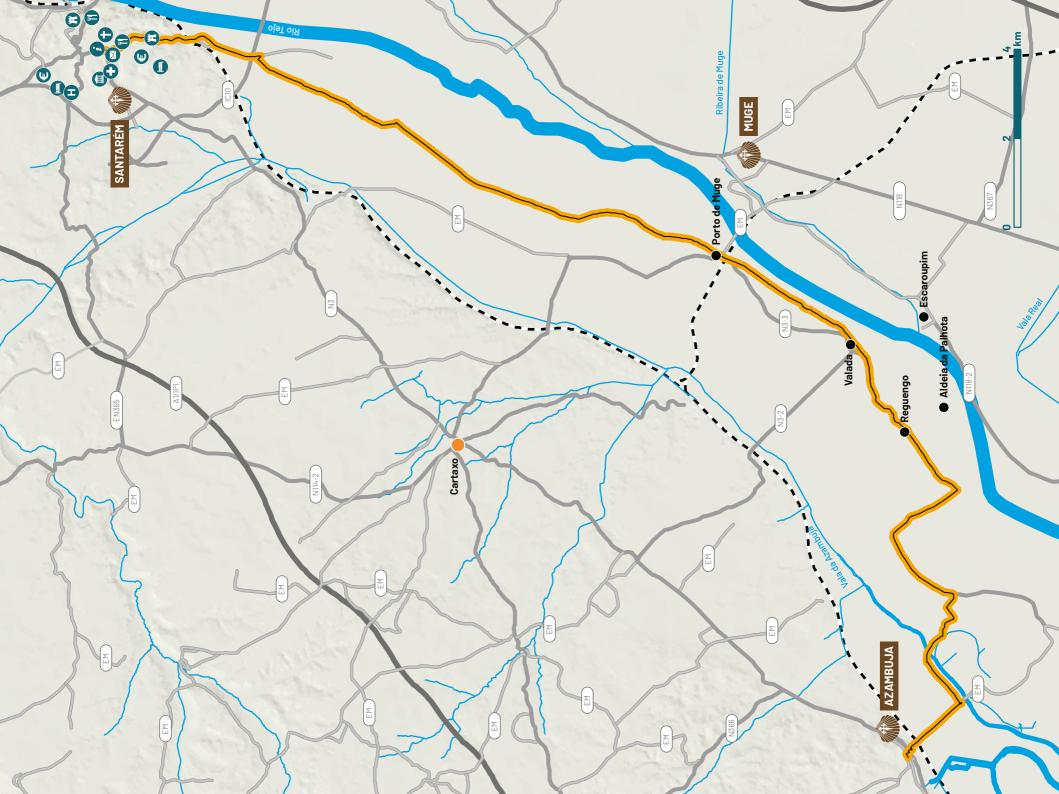
www.visitalentejo.pt www.visitribatejo.pt www.caminhosdesantiagoalentejoribatejo.pt



CODE OF CONDUCT

Do not leave the marked and signaled route. Do not approach cliffs. Pay attention to the markings. Do not dispose of organic or inorganic waste during the trail, take a bag for this purpose. If you see garbage, collect it, help us to keep the Paths clean. Beware of livestock, don't bother the animals. Leave Nature intact. Do not collect plants, animals or rocks. Avoid making noise. Respect private property, close gates and barriers. Don't light fires and be careful with cigarettes. Do not vandalize the Paths signage.





WAYS GUIDE

Caminhos de Santiago

Alentejo e Ribatejo

Way

Central Eastern Way





Alcoutim (Algarve) • Mesquita

1

stage



Coming from Alcoutim, we "navigate" the Guadiana river always along the Portuguese margin, following the signs of route GR15, until we reach the stream Ribeira do Vascão, already with the accumulated fatigue of some kilometers through the Algarve mountains. The passage of Vascão Stream is made in the marked area, assuming that the water level is shallow, as it almost always is, except in the periods of heavy rains.

River of Vascão

The Ribeira do Vascão is an affluent of the Guadiana river and is one of the few watercourses still practically wild in the south of the country. It ranges about 70 Kms in schistous terrain, from Cerro do Zebro, at more than 500 m of altitude, to Guadiana's mouth, at 10 m altitude. It is possible that the name comes from the Arabic word basqa, which means "stony zone".

Mesquita

Mesquita is located at a strategic point, a natural access road to the Guadiana river. There used to be one of the main natural barriers to larger boats, which at that time moored at the local port and made their trade.

Different people and different products were found here, making the river a great highway of commercial traffic at that time.



Hermitage of Nossa Senhora das Neves

In the locality of Mesquita, municipality of Mértola, this hermitage of Our Lady of the Snow rises on top of a hill whose construction dates back to the time before the reconquest. From the 8th and 9th centuries onward, the first signs of sacralization are evident. A marble column on the site shows the date of its construction. Despite its sacralization, there are archaeological remains in Mértola's archaeological field that point out that this place would also have been a Paleo-Christian mosque at the time. The first information dates back to 1515, by a visitor from the Order of Santiago. This church, which had some importance in terms of its assets, was not known until today. It is known from its description that there were three altars, one dedicated to S. Bento (St Benedict), another dedicated to S. Bartolomeu (St Bartholomew) and the main altar dedicated to Nossa Senhora das Flores (Our Lady of the Flowers), the patron saint of the hermitage. Later, this church would be consecrated to Nossa Senhora das Neves (Our Lady of the Snow), and even today we can see its image in the center of the main altar, dated from the 19th century.

EASTERN PATH

Alcoutim (Algarve) • Mesquita

stage



Distance 14 km Maximum altitude 134 m **Cumulative increase** 658 m Cumulative descent -536 m **Duration** 3h30m

Difficulty (0-5) 3



spread to lose sight.

occupation.

Nossa Senhora das Neves chapel, on a small has united and worked for your comfort and ridge on the right and, soon after, the old and support on the Path. Well done!

Already on the Alentejo side, we are greeted genuine village of Mesquita. In this picture sque with a very steep ascent, inevitable to village, the few dozens of residents, united conquer the deep stream valley, until we around a project of common interest, have reach the plateau. We stop there to observe a taken up the challenge of rehabilitating beautiful 360° panoramic view, covering the several houses and establishments, with the undulating landscape of successive hills that sole aim of providing support and shelter to future travellers on the Path to Santiago.

The trail to the village of Mesquita continues Mesquita is, in the Caminho de Santiago through multicoloured fields, flanked by Nascente do Alentejo (Alentejo Eastern Path ancient walls and circular stone fences that to Santiago), the emblematic example of the testify to the activity of grazing or ancient strength and hope that the Path to Santiago undetermined occupations. We are in the is capable of instilling in people, removing extreme southwest of the territory, in a them from isolation and promoting local deserted area where, even today, little development. When you arrive at the new is known about the history of its human tavern of the town square (which should already be functioning), or the building of the Sociedade Recreativa Mesquitense, drink About 2 km later, we glimpse the Ermida de to the health of this small community that

TIPS

Always carry water, supplies, sunscreen, a hat, waterproof, comfortable shoes, and a map.

PUBLIC ENTITIES

- Mértola City Council +351 286 610 109
- Espírito Santo Parish Council +351 286 675 250

SUPPORT

- TAXI Táxis
- Pilgrim Public Showers +351 964 879 133
- Camping +351 964 879 133
- Hostel Nossa Senhora das Neves +351 964 879 133
- Snack Bar Valadas

USEFUL CONTACTS

Mértola Fire Department: +351 286 610 010

GNR - National Republican Guard:

+351 286 612 127

Mértola Civil Protection: +351 286 610 100

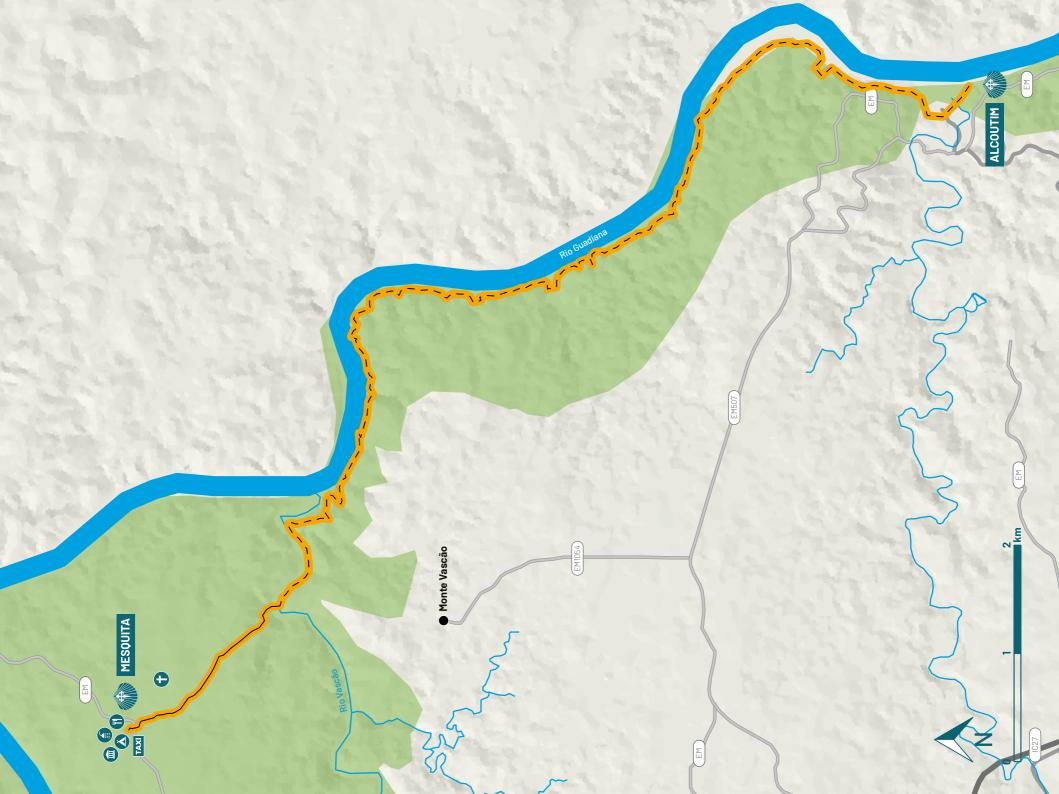
www.visitalentejo.pt www.visitribateio.pt www.caminhosdesantiagoalentejoribatejo.pt



CODE OF CONDUCT

Do not leave the marked and signaled route. Do not approach cliffs. Pay attention to the markings. Do not dispose of organic or inorganic waste during the trail, take a bag for this purpose. If you see garbage, collect it, help us to keep the Paths clean. Beware of livestock, don't bother the animals. Leave Nature intact. Do not collect plants, animals or rocks. Avoid making noise. Respect private property, close gates and barriers. Don't light fires and be careful with cigarettes. Do not vandalize the Paths signage.





We leave the village within the ancient stone walls that already then led people to Mértola. We enter the protected area of the Natural Park of Vale do Guadiana and, further away from the Algarve, we follow the Way to the north, towards the

deep Alentejo. Here, the green of the juniper scrublands and the singular holm oak forest are worth notice. In spring, the centenary blossomed tamarisk trees add some yellow and pink to it. We breathe the fresh air and go on our way!



Main Church of Mértola

The former mosque of Mértola is the most relevant monument of the locality. It dates back to the second half of the 19th century and was built using Roman and later elements. Even today, two Islamic capitals from the 19th century are still preserved, reused from another mosque that existed in the city. In the origin, the mosque was bigger than the current temple, and still preserves four horseshoe arches and the mihrab, a niche oriented to Mecca to where the believers direct their prayers. With the conquest by the order of Santiago, the new lords transformed the mosque into a church and imposed its symbol on the façade. Inside, the current appearance of the roof, in a vault dates back to the Manueline era, replacing the previous wooden solution. The temple was then reduced to four sections instead of the original six. A new main portal was built, already Renaissance and designed by the sculptor André Pilarte, at the time established in the eastern Algarve. The promoter of these works was the commander D. João de Mascarenhas, whose memory was immortalized in a corbel of the interior, which contains a human bust and the inscription "IOANE".

Mértola

Mértola was the Portuguese headquarters of the Order of Santiago since 1248 (ten years after the conquest of the city by the spatharii and 1482. In fact, it enjoyed the status of seat only until 1316, as after the conquest of the Algarve, the Santiagan preferred to reinforce the heritage they held in Alcácer do Sal, although the "capital" was still in Mértola. The Order left deep marks on the city's history and heritage, with special mention to the construction of the church of Santiago (today the sacred art nucleus of the municipal museum) and the artistic patronage of the Mascarenhas family, the town's spathari commanders.

The portal of the church of Misericórdia/Núcleo de Arte Sacra (former Igreja de Santiago) dates back to 1558, the approximate period of temple's construction and for the creation of the Misericórdia de Mértola. The church has, however, a previous origin. A visit that took place in 1565 clarifies that it had been dedicated to Santiago until the residents instituted the Misericórdia there. It was the closest church to the city's medieval port, which was accessed through the Porta da Ribeira gate. The current feature of the temple dates back to a renovation carried out in the 16th century and its adaptation to the museum



Castle of Mértola

Enjoying a privileged strategic position, at the confluence of the Oeiras stream with the Guadiana river, the castle of Mértola played an essential role in the Middle Ages, both on the Muslim and Christian sides. The origins, however, seem to be Roman, when a first defensive stronghold was defined. In Islamic times, the city was the most important river port of the Guadiana, where men and cargoes between Mérida and the Atlantic Ocean, used to pass. The Islamic occupation was growing from the 19th century onwards to the point where Mértola was the capital of a small independent kingdom in the 30s and 40s of the 11th century and again in the mid 12th century. Integrated into the Almohad block at the end of that century, it was subject to great improvements, as shown by the elbow entry of the fortress, typical of Muslim defensive systems. The city was conquered by the Knights of the Order of Santiago in 1238. Soon after, recognizing the relevance of the city as a point of support for the conquests of the Algarve, the spathari installed here its seat, a statute that lasted until 1316. D. Paio Peres Correia, master of the Order of Santiago, passed a charter to the town in 1254. And it was another master, D. João Fernandes, who, around 1292, promoted the construction of the castle's keep, still remaining today and rising to almost 30 meters high.

nucleus of sacred art occurred in the 90s of the 20th century when the multi-centered museum of Mértola was established.

The former church of Santiago's altarpiece,, dated from the end of the 19th century and attributed to the painter Iúlio Dinis de Carvo, is another work of art that evokes the figure of Santiago as Matamouros (The Moor-slayer). The apostle is mounted on a white horse and has his sword drawn, while he holds the Order of Santiago's banner with his other hand, in a composition model that is often repeated. Commander D. Ioão Mascarenhas commissioned a large altarpiece for the main church in 1532. The works took a long time and, in 1554, it was already placed on the north side of the church, but still lacked the color application. The main panel is dedicated to the Calvário (Calvary), but the predella contains the representation of Matamouros, again Santiago on horseback with sword and banner of the Order in his hands. attacking a group of infidels, one of them wearing a turban. The second panel of this altarpiece is also preserved, dedicated to the Pentecost, and where the figure of Santiago also stands out, with the pilgrim's attributes.

and also...

Islamic Festival – May

Mértola Municipality Festivities – June

Hunting Fair – October

Birdwatching

The Natural Park of Vale do Guadiana/Casa (House) do Lanternim is the local entity responsible for the

management of the Natural Park area, providing binding opinions on many aspects of tourist activity. Its headquarters are also an important source of information on the nature tourism activities and territory natural resources/values.

stage

Mesquita O Mértola



AMENDOEIRA 29 km MÉRTOLA MESOUITA #

Distance 25 km Maximum altitude 182 m **Cumulative increase** 636 m Cumulative descent -724 m **Duration** 6h15m Difficulty (0-5) 3



After Mesquita, we follow the tarmac road of vineyards, always bordering the Guadiana. for 4 km, towards the Colgadeiros site. We Already outside the Herdade, we continue continue to the right through the fields, to follow the river, in a path also marked where we are accompanied by countless with the pedestrian trail "PR1" signs, then partridges in dizzy runs.

direction of Roncão de Cima. The path gates of this town-museum of Mértola. continues for 2.5 km to the center of Lombardos, a village with some support. We cross the bridge, where the currents of facilities.

track to a wide viewpoint over the majestic the fortification. Guadiana river. We walk down a steep stream to the banks of "Rio dos Patos" (Duck River) Almost in the centre of the village, we head and, if we go carefully, apart from those we down an alley, on the left, to the Tourism see a whole universe of birds that make the Office. Here, it is imperative to seek all delights of birdwatching lovers. We are at available information, as you will not want the mouth of a stream whose flows rise and to follow the Path without having the fall daily, according to the Guadiana tides. opportunity to know in depth all that this On the left, we find a bridge and a dam that ancient Order of Santiago seat has to reveal allow us to cross it and access Herdade da and can't be described here. In Mértola you Bombeira. We follow the path along 18 ha will feel well and be well served.

climbing between hills to reach Poço dos Dois Irmãos well, just before the junction After almost 5 km, with the village of with the tarmac road (IC27). We continue Roncanito on the right, we put our energy along the IC27 with some caution, because back into a cozy coffee shop in Boavista, the traffic here is already significant, and the which we leave on beaten earth, in the berms are narrow. After 1.7 km, we are at the

the Ribeira de Oeiras stream bubble up. We go up the slope on the right, along the south From Lombardos we travel 1,5 km by dirt wall, bypassing the protected citadel inside

TIPS

Always carry water, supplies, sunscreen, a hat, waterproof, comfortable shoes, and a map.

PUBLIC ENTITIES

- Mértola City Council+351 286 610 109
- Mértola Parish Council +351 286 612 420
- Espírito Santo Parish Council +351 286 675 250

SUPPORT

- CTT Post Office
- Bank/Cash Dispenser
- Mértola Tourism Info Point +351 286 610 109
- TAXI Táxis

POINTS OF INTEREST

- São Miguel do Pinheiro Parish Council
- **f** Espírito Santo Parish Council
- Heritage circuit and Mértola Museum
- Mértola Historic and Cultural Heritage: Order of Santiago
- Salvador Hermitage, Mosteiro Museological Nucleus

- ICNF Natural Park of Vale do Guadiana/ Casa do Lanternim Seat of PNVG
- Vale do Guadiana Natural Park
- Pulo do lobo
- Guadiana River

HEALTH

- Mértola Health Center +351 286 610 900
- Pharmacy

USEFUL CONTACTS

Mértola Fire Department: +351 286 610 010

GNR - National Republican Guard:

+351 286 612 127

Mértola Civil Protection: +351 286 610 100

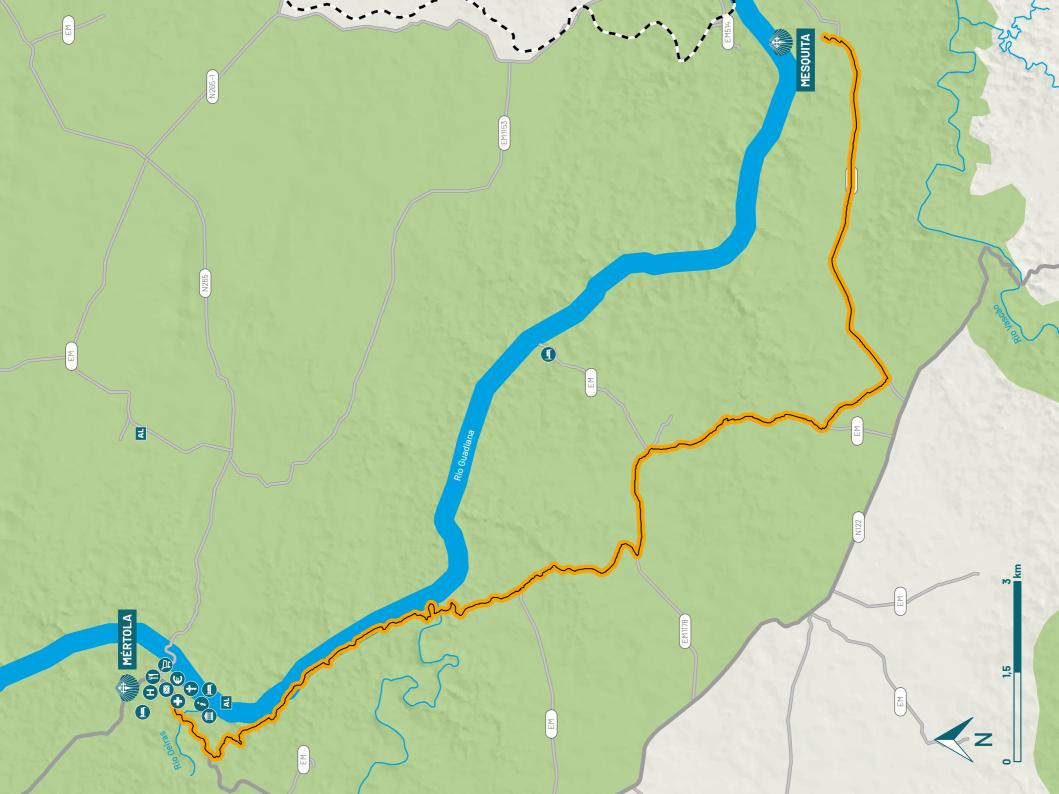
www.visitalentejo.pt www.visitribateio.pt www.caminhosdesantiagoalentejoribatejo.pt



CODE OF CONDUCT

Do not leave the marked and signaled route. Do not approach cliffs. Pay attention to the markings. Do not dispose of organic or inorganic waste during the trail, take a bag for this purpose. If you see garbage, collect it, help us to keep the Paths clean. Beware of livestock, don't bother the animals. Leave Nature intact. Do not collect plants, animals or rocks. Avoid making noise. Respect private property, close gates and barriers. Don't light fires and be careful with cigarettes. Do not vandalize the Paths signage.







In a region where hunting is the dominant activity with centuries of history, as in the entire municipality of Mértola, the wealth of fauna resources in Amendoeira da Serra is great. This is particularly emphasized during the Feira da Caça (Hunting Fair), in October,

Here, we breathe history and, on the way there, we go through the Via Romana XXII (Roman Road), through the forest of stone pines that accompany us. The Road belonged to the

Church of Mosteiro

Occupied since the Roman era, this small town preserves one of the oldest churches in the country, built in the Visigothic period to house a family-type monastery. It also preserves the essential part of the temple, with a vaulted main chapel and a unique nave. More recently, the complex has been adapted to residential and agricultural functions, which is why its transformation into a museum has privileged a collection of agricultural tools rescued in the locality.

Itinerarium Antonini Augusti, the register of the Roman Empire stations and roads. Although it has progressively lost its route original sections.

in successive private game reserves, from time to time it is still possible to discover some

The Municipality of Mértola is one of the main territories of Portugal's hunting activity, and the one, among all through which the Way passes, where hunting takes prominence at all levels. Whenever you observe a signboard with the sign reproduced here (regardless of the text written on it), you will be in a hunting zone. In the period between the beginning of October and the end of December (or until the end of February, in some cases), you will often hear shots along the Way. This has led to the need to adapt the route in order to ensure the safety of travelers at any time of the year, requiring a greater length of road travel than it would be desirable. That's why we highlight the need not to make detours or other incursions into hunting grounds during the period mentioned above.

The Iberian lynx is the most threatened carnivorous mammal in Europe and the most threatened feline in the world, due to the small number of animals and populations existing in nature and its limited area of distribution. The reintroduction of the Iberian lynx into Portugal began in 2015, and between 2015 and 2017, 27 animals were released in Vale do Guadiana as part of the LIFE Iberlince project, whose goal is to recover the historical distribution of the species. The harmonious coexistence of human activities and the viability of this wild cat in the Natural Park of Vale do Guadiana has not been easy, with frequent reports of road kills and other causes. Knowing and respecting the Iberian lynx and its habitat is, therefore, an essential aspect for environmental citizenship and an important contribution to its conservation and recovery of the species.

Landscape Interpretation Center of Amendoeira da Serra

Established in environmentally sensitive territory, the Interpretation Center for Amendoeira da Serra Landscape has information on the flora and fauna of the region, as well as on the human use of the Guadiana river and human occupation in the vast area, now almost desert, between Mértola and Beja.

and also...

Ethnobotanist Festival Pulo do Lobo – May Hermitage of Salvador, current museum nucleus of Mosteiro

The small town of Mosteiro is located on the way to Pulo do Lobo, near Amendoeira da Serra. At one of its edges, slightly far away, there is a building that, due to its architectural characteristics, can be identified as a small cult building. In ancient times this place was a villa or mansion, and later, with the adoption of Christianity as the official religion, it was adapted into a family-type monastery. The hermitage of S. Salvador is probably a 17th-century construction and

was already unoccupied in the 19th century.

The importance of this building's conservation led to the development of a recovery and enhancement project that culminated, in 2012, with its integration into the Museum of Mértola. The adaptation into the museum nucleus includes a set of contents and exhibition solutions that allow the visitor to fully understand the site. On the other hand, through the exhibition of agricultural tools offered by local inhabitants, it is also possible to connect the people, creating identity ties and promoting the collective memory preservation.

stage



Distance 29 km Maximum altitude 197 m **Cumulative increase** 682 m Cumulative descent -586 m **Duration** 8h15m Difficulty (0-5) 4



the big north roundabout, which distributes honey. the traffic on the national roads to Beja and Serpa.

We pass the roundabout, with the sculpture Alentejo, where most of the houses are still symbolizing a gateway into the Natural Park built in "taipa" (adobe and wood), as shown of Vale do Guadiana. We take the direction of by the memorial right at the entrance to the the Azenha do Guadiana watermill - which village. On the left we can see the Capela you should not miss - and, at the end of de São Bento, from the 16th century. At the street, we enter the dirt track. Back on the request of the inhabitants, the Order of the road (first to IC27), after a bifurcation, Santiago authorised the construction of this a secondary road takes us to Corte Gafo de humble chapel in order to avoid the long Cima, in a course of almost 10 km on the journey to Mértola. asphalt sideway. But don't be discouraged! We follow the secondary road between Before leaving, heat up with a glass of undulating hills, in a protected area of the "hidromel" (mead) and try the local sweets, Natural Park of Vale do Guadiana, where the delicious "costas" or "nogados". After almost extinct Iberian lynx is still trying to be Corte de Gafe de Cima, we proceed to the preserved. Urban noises fade away and the Monastery. The landscape "absorbs us", sounds of nature and rural life predominate. simultaneously inhospitable and beautiful, It is impossible not to notice the replacement and awakens a mixture of emotions that hang of the riparian landscape by that of the large between fascination and anxiety... Since we cereal steppes. In spring, we are not the only feel so irrelevant, we just want to disconnect... ones to be attracted by the sweet smell of We continue with the taste of a "sea" of hills

The beginning of the stage is signposted in rosemary and cistus. Among holm oaks, cork the center of the village but, in fact, you can oaks and many sheep herds, we discover leave from any place as long as you head to another gold product of the region, the

> We continue towards Corte Gafo de Cima, a typical Moorish village of Baixo (Low)

of continuous fields, painted with magnificent the direction of Amendoeira da Serra. After 2.5 holm-oaks, passing through few "hills" in km we arrive at the intersection with the road remote places, to the quiet village of Mosteiro, that took us to Corte Gafo de Cima and ends where we find one of the oldest churches in here. Dona Maria Oriette is already waiting for Portugal, built in the Visigothic period. We have us at the cafe-restaurant of Centro Recreativo a cup of coffee in the small tavern of the Centro e Cultural de Amendoeira da Serra and we have Recreativo (Recreation Centre) and go down to a bed prepared at the Centro de Acolhimento the asphalted road, where we retake the Path in (Reception Centre).

TIPS

Always carry water, supplies, sunscreen, a hat, waterproof, comfortable shoes, and a map.

PUBLIC ENTITIES

Mértola City Council +351 286 610 109

SUPPORT

TAXI Táxis

Cafe/Restaurant Centro Recreativo e Cultural de Amendoeira da Serra

Cafe Centro Recreativo e Cultural de Mosteiro +351 286 998 247

Centro de Acolhimento da Amendoeira da Serra +351 286 610 000

Monte do Vento +351 286 610 000

POINTS OF INTEREST

Salvador Hermitage, Mosteiro Museological Nucleus

HEALTH

Mértola Health Center +351 286 610 900

Pharmacy

USEFUL CONTACTS

Mértola Fire Department: +351 286 610 010 GNR - National Republican Guard: +351 286 612 127 Mértola Civil Protection: +351 286 610 100

www.visitalentejo.pt www.visitribatejo.pt www.caminhosdesantiagoalentejoribatejo.pt



CODE OF CONDUCT

Do not leave the marked and signaled route. Do not approach cliffs. Pay attention to the markings. Do not dispose of organic or inorganic waste during the trail, take a bag for this purpose. If you see garbage, collect it, help us to keep the Paths clean. Beware of livestock, don't bother the animals. Leave Nature intact. Do not collect plants, animals or rocks. Avoid making noise. Respect private property, close gates and barriers. Don't light fires and be careful with cigarettes. Do not vandalize the Paths signage.







The origins of Cabeca Gorda village, by now in the municipality of Beja, are unknown. However, there are historical data showing that its creation was much earlier than Portugal's birth, probably during the Arab occupation, which began in the year 711 AD.

Created under the name of Nossa Senhora da Conceição (Our Lady of Conception) da Rocha, it is today known as Cabeça Gorda (Fat Head), a popular name that is believed to be associated with its toponymy: "cabeça" (head) deriving from "Cabeço", that means hill, and "Gorda" (large) because of its width. And the village, located at the highest point of the region, is, in fact, placed on a "large hill".



Main Church of Cabeça Gorda

A relatively modest temple commissioned by the Order of Santiago, whose cross is still part of the parish council coat of arms. The building has a current layout that should date back to the 16th century, when one of the two towers that flank the main façade was erected. The second tower was erected in 1913 at the time when the church was also enlarged.



The village is defined by a typical Alentejo landscape of montado (mix of holm oak and cork oak forest), especially the red of the clay soils that accompany the traveler along the road. The traces of the Order of Santiago are also found in the village coat

of arms, which has the Order's red cross in the middle of two green moons. Between Cabeça Gorda and the "twin" village of Salvada, just two kilometers away, much of the history of the Islamic period and the subsequent reconquer took place here, in the

suburbs of Beja. A history that left its traces, engraved in the names of the streets, such as Rua da Estalagem (Inn Road), reminding us that, once upon a time, Cabeça Gorda was a place of travelers assistance.



and also...

"Silarca" Mushroom Festival – March Anniversary of the Commune – April MTB event Terras de Mato – May Cultural Week – July/August Festivities in Honnor of São Luís – August Biological Park of Cabeça Gorda

The Centro de Interpretação dos Recursos Naturais (Interpretation Center of Natural Resources) is located in the Perímetro Florestal de Cabeça Gorda e da Salvada Biopark, a property of 324.8 ha under the responsibility of the civil parishes Parish with the same name. With the time this space, like much of the

Alentejo, was occupied by cereal crops and intensive grazing, causing an increasing soil impoverishment. In order to reverse this situation, the project for afforestation of the Perimeter was approved in 1958, and it is today completely afforested, with the most dominant species being the cork oak and eucalyptus. The project's main goal is to enhance and promote the environmental and rural heritage of the Cabeça Gorda and Salvada Forest Perimeter, qualifying this area as a reference for cultural, educational and leisure activities in rural and natural areas.

Amend. da Serra O Cabeça Gorda



stage

BEJA 🍿 15 km CABECA GORDA 24 km AMENDOEIRA DA SERRA

Distance 24 km Maximum altitude 190 m **Cumulative increase** 415 m Cumulative descent -388 m. **Duration** 6h30m Difficulty (0-5) 4



Park of Vale do Guadiana

the horizon, we pass the ford over the stream to the village by the Path of Santiago. Ribeira de Terges which, in some rainy periods of the year, may bring water flows that We move in the direction of Cabeça Gorda blocks the river passage. At these times, we by dirt track. We find several estates and won't explore the slippery banks looking for their flocks, and we are even surprised with a alternative passages, but should rather ask for Chinese gate on our right, right in the middle support in Amendoeira da Serra so they can of nowhere, witnessing for sure the eastern transport us to an alternative path or even origin of its owner. directly to the village of Cabeça Gorda.

We are already in Beja municipality, outside extensive forest perimeter of stone pine. the protected area of the Natural Park. We We enter the village of Cabeça Gorda, leave follow successive hills for 8 km, stopping the stone path and enter the paved street from time to time to enjoy the holm oak João Martins Gonçalves. At the end, before forests, the delicate yellow-flowered reaching Praca de Magalhães Lima square, narcissus, Narcissus cavanillesii, or the we see the Main Church. It's a modest temple purple thistle, Centaurea coutinhoi, which with expansions dating back to the 19th are both protected.

Leaving Amendoeira da Serra, we return to In a crossroad already with asphalt road, we the previous day intersection and, turning chose the direction of Vale de Russins village, right, we enter a wide road, which we follow the only point of support of this stage, so we for a few kilometers, until a deviation to the choose to rest here. We get some supplies at left in full descent that might go unnoticed. the grocery store of D. Elisete Ramos, have We are at the northern limit of the Natural a coffee at Taberna Romão and we keep in memory the conversations and glances exchanged with these few inhabitants, whose With Serpa mountain range on the right in eyes shine again with the new "life" brought

We continue through the middle of an century, ordered by the Order of Santiago.

streets at the peak of the heat. At the end of the of Cabeça Gorda and its surroundings, in the art afternoon, through the streets of the village we of harvesting this natural resource, in Portugal's discover some regional handicrafts.

In March, all the attention turns to a much We conclude the journey in the main square appreciated delicacy, the Silarca mushroom. The of the village, heading to the local parish Festival lasts three days and is dedicated entirely council that will guide us to the available local to the region and the Amanita ponderosa. In accommodation. addition to the exhibition of regional products and

We can see that no one dares to circulate in the gastronomic shows, we can see the inhabitants emblematic ecosystem.

TIPS

Always carry water, supplies, sunscreen, a hat, waterproof, comfortable shoes, and a map.

PUBLIC ENTITIES

- Beja City Council +351 284 311 800
- Cabeça Gorda Parish Council +351 284 947 294
- Salvada Parish Council +351 284 947 114

SUPPORT

- CTT Post Office
- Bank/Cash Dispenser
- Monte da Corte Ligeira

POINTS OF INTEREST

- Cabeça Gorda Parish Council
- Moinho de Vento Park
- Cabeça Gorda Biological Park

HEALTH

- Salvada Health Extension +351 284 947 275
- Pharmacy

USEFUL CONTACTS

Beja Fire Department: +351 284 311 660

GNR - National Republican Guard:

+351 284 947 113

Beja Civil Protection: +351 284 313 050

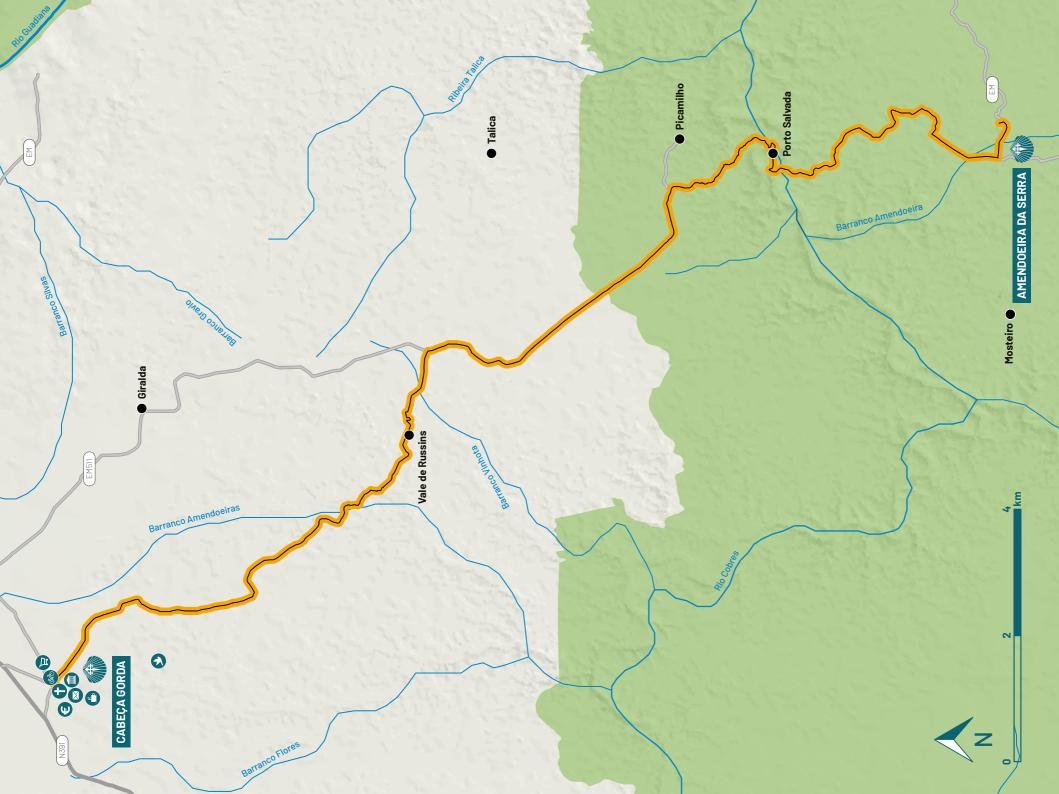
www.visitalentejo.pt www.visitribatejo.pt www.caminhosdesantiagoalentejoribatejo.pt



CODE OF CONDUCT

Do not leave the marked and signaled route. Do not approach cliffs. Pay attention to the markings. Do not dispose of organic or inorganic waste during the trail, take a bag for this purpose. If you see garbage, collect it, help us to keep the Paths clean. Beware of livestock, don't bother the animals. Leave Nature intact. Do not collect plants, animals or rocks. Avoid making noise. Respect private property, close gates and barriers. Don't light fires and be careful with cigarettes. Do not vandalize the Paths signage.





Cabeça Gorda O Beja

stage



It is a short and relatively flat stage until Beja, the capital of Baixo (Low) Alentejo. This will allow us to dedicate some time to discover its immense heritage recover from the greatest effort of the previous days. We are in the middle of the plains of Beja's rich red lands, which have been disputed over the centuries by the various peoples who have surprised if, along the Way, you find a team of archaeologists revealing traces of more Neolithic, Islamic or Roman

people's occupations, with many stories and legends associated. Capital of the District, Beja, known as Pax Julia - as it was here that Júlio César formalized and culture wealth and to peace with the Lusitanos in the 1st century BC -, was definitively conquered between 1232 and 1234, but, at that time, the territory of the Pax Julia's old diocese was divided in the dioceses of Évora and Badaioz. occupied them. So don't be The first conquest occurred in 1162, but it was only in the first half of the following century that the city became definitively a Portuguese possession.

The traces of the Order of Santiago are clearly visible on the azulejo tiles with the scallop,





until we reach the city's largest silhouette, the keep of Beja's Castle, where the Tourism Office is installed. The original structure of the castle is very old, but the most significant enlargements and restorations date from the 14th century. The works were ordered by King D. Fernando to the commanders and masters of the Order of Santiago in 1372. The imposing keep, which still

distinguishes Beja's contours today as it rises to a height of 40 meters, dates back to the end of the reign of D. Dinis. Due to the presence of a battlement with machicolations on the terrace, it is similar to the imposing keep of Estremoz castle.

Beja's citadel had also two doors and a pentagonal perimeter, in which the Governor's House was built. The whole was articulated with a more complex system of urban walls, with 40 turrets and 7 doors, some of which should accompany the layout of the late Roman wall (as can be seen in the Portas de Avis gates).

Just below it, in Largo São Tiago square, is the Church of Santiago, which has played the Cathedral's role since 1925



Church of Santiago/Cathedral of Beja

The first mention of the Church of Santiago dates back to the 14th century and it is uncertain if it was built following the city conquest. The building was greatly modified at the end of the 16th century. Master Jorge Rodrigues, at the service of the Archbishop of Évora, rebuilt the temple and gave it its current appearance, following the model of the Mannerist churches in Alentejo. The restoration of the diocese took place in 1770 and its first bishop was nominated, Fr. Manuel do Cenáculo, who came to live in the city from 1777. It was only in 1925 that the old Igreja de Santiago took on the role of Cathedral, and many works were carried out to adapt it to the needs of a cathedral.

and also...

Ovibeja – April/May International Cartoon Festival – May Palavras Andarilhas – September Southern Experiences (Vinipax/Olivipax/BejaGourmet/BejaBrava/BejaKids) – October Biodiversity Point

A great diversity of reptiles and amphibians will make the herpetologists delight. Some species of great interest occur in the area of the Municipality of Beja, such as the false smooth snake (Macroprotodon cucullatus) or the Bedriaga's skink(Chalcites bedriagai). Although at low densities, it will be possible to observe the rare Mediterranean gecko (Hemidactylus turcicus) and the European pond tortoise (Emys orbicularis). Among the amphibians, the Iberian parsley frog (Pelodytes ibericus) and the Iberian midwife toads (Alytes cisternasii) are worthy of note. There is also an enormous diversity of insects, as the region's Mediterranean climate is conducive to outbreaks throughout practically the whole year, offering endless possibilities for nature photography in the discipline of macro photography.

Cabeça Gorda O Beja

stage



Distance 15 km Maximum altitude 289 m Cumulative increase 208 m Cumulative descent -109 m **Duration** 3h30m Difficulty (0-5) 2



We leave Cabeça Gorda and turn right, until we reach cultivated fields from where through Rua Machado dos Santos, until its we can see Beja in all its magnitude. end, and then flank the Laverda warehouse building on the left. Shortly after, we arrive Shortly after, we arrive at the district capital, at a crossroad with an asphalted road, which Beja, and follow the signs to Rua de Beja, which we cross and go straight ahead by the dirt crosses the small Bairro de São João. On the road.

hill of Herdade dos Falcões. Next to that were very frequented by watermen in the property, the road bifurcates and we have 19th and 20th centuries. Called "Tangue dos to pay attention to follow the path on the Cavalos" (Horse Tank), it was the meeting right. It is certain that the Path is well marked point for riders who, in celebration of Saint but, especially for those who go faster, John, made a pilgrimage known as "Cavalgada" by mountain bike, the natural tendency (horse ride). It included banquets and live would be to go to the left... We continue 1 music, and was forbidden in 1835 due to the km slightly up until the end of the road, at violence of the equestrian games. a crossroad, and then we descend to the left and, just below, next to the stream, we The Path continues straight along Rua Bento enter a narrow passage on the right, at the Jesus Caraça, which can only be done on end of the fence. We are in a "barranco" (a foot or by bicycle. We enter Beja, a city full of word commonly used here to designate traditions and student life. the valleys of the small streams), called Vale de Mértola, along which is another infinite Please choose from the many available plantation of perfectly aligned olive trees. accomodation options, and then take the We wander through the plantation, for 2 km, opportunity to taste the region's delicacies.

right, it is impossible to miss the amphitheatre with the large tank, to supply the rides, the After some 5 km, we find on the right the wash house and several water spouts, which

TIPS

Always carry water, supplies, sunscreen, a hat, waterproof, comfortable shoes, and a map.

PUBLIC ENTITIES

- Santa Cruz Parish Council +351 963 713 025
- Santiago and São João Batista Parish Councils +351 284 313 100
- Salvador and Santa Maria Parish Councils +351 284 313 100

SUPPORT

- CTT Post Office
- € Bank/Cash Dispenser
- Posto de Informação Turística de Beja
- A Beja Camping
- TAXI Táxis

POINTS OF INTEREST

- R Beja Castle
- Nossa Senhora da Conceição Convent/Beja Regional Museum
- R São Francisco Convent
- Misericórdia/Nossa Senhora da Piedade Hospitals
- Misericórdia Church

- Nossa Senhora da Conceição Church (Santa Maria da Salvada)
- Santo Amaro Church/Visigothic Nucleus of Beia Regional Museum
- ♠ Santiago Church/Beja Cathedral
- R Passos de Beja (Religious procession)
- Terges and Cobres Stream
- Guadiana River
- Sítio Guadiana (Site)

HEALTH

- Hospital José Joaquim Fernandes +351 284 310 200 / +351 284 322 134
- Health Center +351 284 310 200
- Pharmacy

USEFUL CONTACTS

Beja Fire Department: +351 284 311 660

Portuguese Red Cross: +351 284 322 484 GNR – National Republican Guard:

+351 284 310 770

PSP – Public Security Police:

+351 284 313 150

Beja Civil Protection: +351 284 313 050

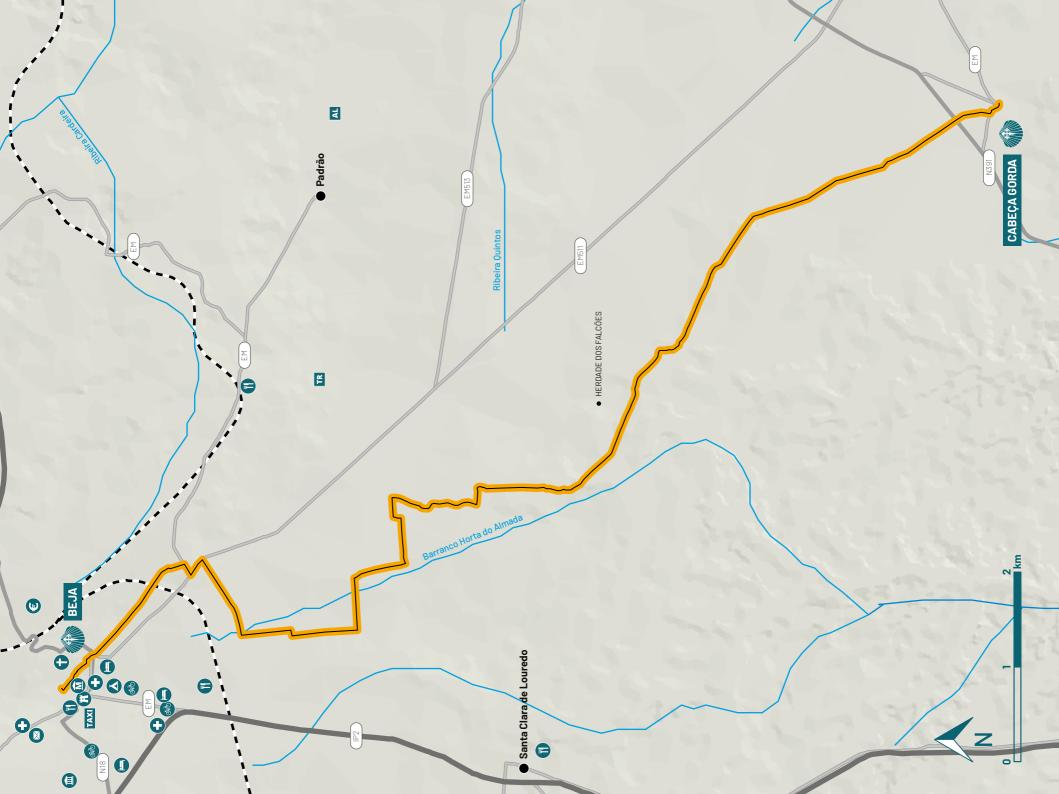
www.visitalentejo.pt www.visitribatejo.pt www.caminhosdesantiagoalentejoribatejo.pt



CODE OF CONDUCT

Do not leave the marked and signaled route. Do not approach cliffs. Pay attention to the markings. Do not dispose of organic or inorganic waste during the trail, take a bag for this purpose. If you see garbage, collect it, help us to keep the Paths clean. Beware of livestock, don't bother the animals. Leave Nature intact. Do not collect plants, animals or rocks. Avoid making noise. Respect private property, close gates and barriers. Don't light fires and be careful with cigarettes. Do not vandalize the Paths signage.







Pure and hard plain, without shadows, some horses grazing, some olive trees lined up and a few planes taking off from the aerodrome, which aims to be an international airport. Beja serves as a starting point for another stage, which ends in Cuba, a town with several attractions. Right from the start, in the square where the Tourism Office is located, we discover the controversial statue of Cristóvão Colombo, by sculptor Alberto Trindade, which was inaugurated in 2006 and weighs one and a half tons. According to historical research, Cuba was the birthplace and baptism of Salvador Fernandes Zarco, the illegitimate son of a nobleman from Beja. He adopted the Spanish name of Cristóvão Colon to serve, at the behest of the Portuguese king, as a spy in the Spanish court. The plot described in an exhibition at the Tourism Office - is complex but

other "coincidences", why the famous discoverer gave the name of Cuba to the island Cuba has other charms, such

credible, and explains, among in addition to other names of Alentejo origin that he used in other "baptisms".

he arrived in the Caribbean, as the fountain and public



Tavern traditions

The village of Cuba has the largest set of traditional taverns in the Alentejo, spaces where the oldest traditions, consumption habits, amphora wine, spontaneous cante alentejano and the ways of socializing are a source of pride and cultural affirmation of its inhabitants. Discovering these taverns is an unforgettable experience, especially in the era of new wine, a life lesson based on the wisdom of the plain men.

washhouse, built in the 20th century, which served those arriving in Cuba coming from Beja, even establishing itself as a social complex of great importance. The current configuration of the fountain dates back to 1923, according to the inscription on the gable, the only more monumental part,

marked by three openings, the central one wider and framing four spouts in the shape of a lion. The wash house is located behind the fountain and attached to the "māe de água" (wellhead).

Probably founded in the 16th century, the essence of the Quinta and chapel of São Pedro

next century when the chapel became a local pilgrimage destination. The late baroque appearance of the main facade was conferred in a campaign of works carried out around 1804. It's a building of remarkable scenographic impact, with a front preceded by a galilee and flanked by two slender towers. Pilgrim houses were attached to the church. Of medieval origin, the chapel was completely reformulated from 1572, the year in which the Monastery of São Vicente de Fora, in Lisbon, signed a contract with the master mason Manuel Gonçalves. The result was a majestic temple, of great dimensions, with the main façade flanked by two grandiose staggered towers. The interior has a unique vaulted nave. reinforced by buttresses. profusely decorated and with polychrome azulejo tiles dating back to 1665. The main altarpiece is from the first half of the 18th century, with rococo additions. In 2003, the sacristy was transformed into a museum space to house the church's treasure.

(St Peter) dates back to the



Roman Bridge Vila Ruiva

Located in the old Roman road *Ebora* a *Pax Julia*, which passed through Vila Ruiva and on the bed of the river Odivelas, this Roman bridge is situated about 3 km from the village. Based on granite bollards and brick archery which seems loose, although it is from Roman times, he may have undergone Visigothic and Arab reconstructions. It consists of 26 arches, interspersed by perfect semi-circular eyebolts, and is 120 meters long, with a maximum width of 5 meters.

and also...

Gastronomic Fair of Vila Alva – August Festivities of N.^a Sr.^a da Rocha (Cuba) – August Festivities of Santa Maria (Vila Ruiva) – August Festivities of São Luís (Faro do Alentejo) – August Cuba's Annual Fair – September

Roman Dam

Near the junction of the roads of Cuba / Vila Alva / Vila Ruiva, on the left of who goes to Vila Alva a few meters from the hermitage, today called Nossa Senhora da

Represa (Our Lady of the Dam), appears a thick wall, in opus incertum with an east-west orientation.

The popular tradition believes that it was the foundations of a large church that would have been built in honor of Nossa Senhora da Represa. Its construction was never concluded, by the preference that the image of Nossa Senhora da Represa would have shown for the church of S. Caetano, built a few meters away.

Beja O Cuba





Distance 20 km Maximum altitude 284 m **Cumulative increase 145 m** Cumulative descent -249 m **Duration** 4h45m

Difficulty (0-5) 2



the Arco da Porta de Avis (Gate Arch). As a altarpiece. curiosity, the stones of the door arch were market fishmonger's shop.

we choose to turn left.

village, where we enter through Rua Alferes Route), going in and out of old and Borges dos Reis, after crossing the national traditional taverns between a good chat, road N18. We're about halfway through the regional snacks and successive "copos de route, so we suggest you to take a break for três" (glasses of three)...

We had time to explore Beja, so we can start lunch at the only local restaurant on the our journey just outside the city, crossing the roadside. Next to Largo da Igreja square, we railway line at the opening of the fence next can visit the church Igreja de São Matias, to Rua da Lavoura. From there, we follow built in the 16th century, with two columns the typical stone alleys and pass through of gilded wood carving and a folk character

lost after its demolition, in 1893, to be found We leave the village on the rural road that 40 years later, serving as tables at the local flows off the coast, to the north, towards Cuba. We arrive there by crossing the Bairro Novo da Bica neighborhood and the large Guided by the azulejo tiles on the buildings roundabout, heading to Rua 1.º de Maio. walls, we go to the crossing point of the 250 m ahead, we turn right to Rua de Serpa "railroad" already mentioned above. From Pinto, and rush straight ahead until we reach here, we follow on the left, on an asphalted the Tourism Office at Largo Cristovão Colon. road, towards the village of São Matias, 6 km We came fast to arrive in time to visit the away, almost in a straight line. On the way, most famous artisan shoemaker in Alentejo, the tarmac gives way to the dirt track that the charismatic Mário Grilo, and take the foot we walk until we reach a crossroads where mould for our next genuine Alentejo boots!

In Cuba, we still take time to discover the We sight the first houses of São Matias unmissable Rota das Tabernas (Tavern

TIPS

Always carry water, supplies, sunscreen, a hat, waterproof, comfortable shoes, and a map.

PUBLIC ENTITIES

- Cuba City Council +351 284 419 900
- Vila Ruiva Parish Council +351 284 495 178

SUPPORT

- CTT Post Office
- Bank/Cash Dispenser
- Tourism Office +351 284 419 903/+351 963 709 475
- Táxi Manuel José Quaresma Esteves +351 966 144 656/+351 284 412 295

POINTS OF INTEREST

- M House of the Writer Fialho de Almeida
- António Bicho Museum, known as "Museu Caluta"
- São Vicente de Cuba Main Church's Treasure Museum
- São Vicente de Cuba Main Church
- Carmo Church and Ashram
- 1 Nossa Sra. da Conceição da Rocha Church

- São Sebastião Church
- São Luís de Faro do Alentejo Main Church
- 1 Nossa Senhora da Encarnação Main Church
- Nossa Senhora da Visitação or Nossa Senhora do Outeiro Church
- Misericórdia Church Vila Alva
- 1 Nosso Senhor dos Passos Chapel Vila Alva
- R Papa São Sixto Hermitage
- Nossa Senhora da Represa Hermitage
- Santo António Hermitage
- Quinta da Esperança or Quinta do Conde
- Relógio Borralho Eco-Palace
- R Dolmens Vila Alva
- Roman Bridge
- Albergaria dos Fusos Dam

HEALTH

- Cuba Health Center − +351 284 419 080
- Pharmacy

USEFUL CONTACTS

Cuba Fire Department: +351 284 419 060

GNR - National Republican Guard:

+351 284 249 217

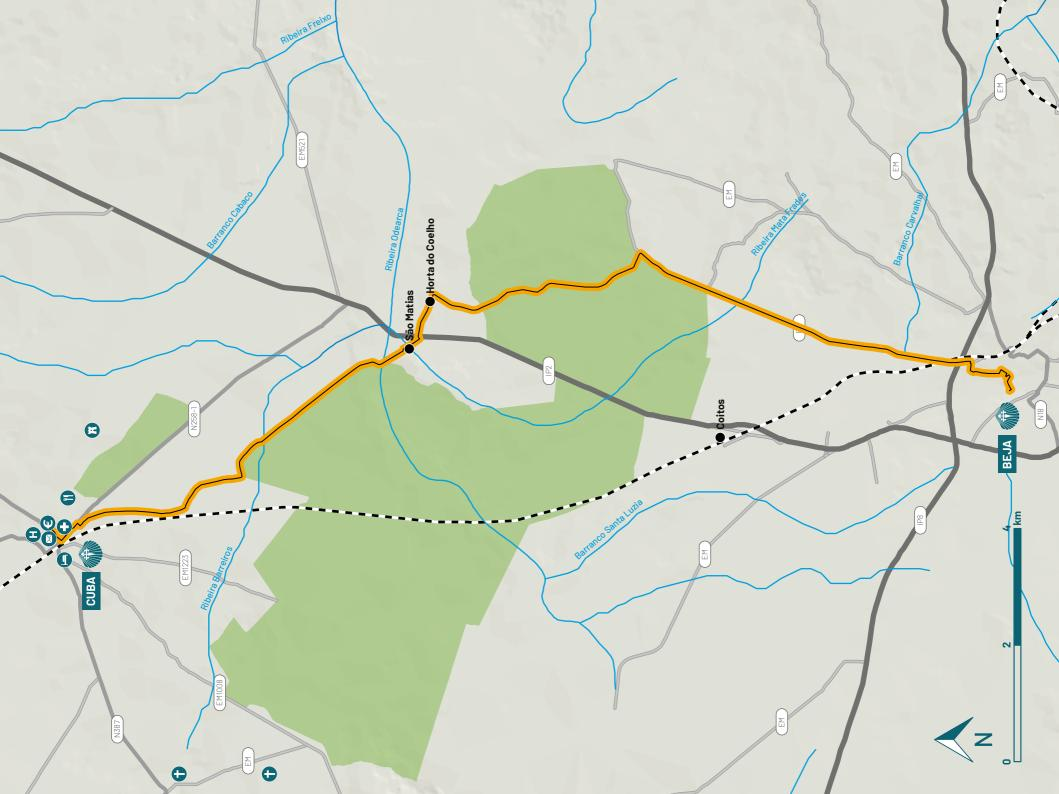
www.visitalentejo.pt www.visitribateio.pt www.caminhosdesantiagoalentejoribatejo.pt



CODE OF CONDUCT

Do not leave the marked and signaled route. Do not approach cliffs. Pay attention to the markings. Do not dispose of organic or inorganic waste during the trail, take a bag for this purpose. If you see garbage, collect it, help us to keep the Paths clean. Beware of livestock, don't bother the animals. Leave Nature intact. Do not collect plants, animals or rocks. Avoid making noise. Respect private property, close gates and barriers. Don't light fires and be careful with cigarettes. Do not vandalize the Paths signage.





Cuba O Alvito O Viana do Alentejo

7

stage

When you arrive to Viana do Alentejo, you can't miss the panoramic view of the 13th century fortress, where you can see the church of Nossa Senhora d'Aires, the place where one of the main Alentejo pilgrimages of the Alentejo is celebrated, during Feira D'Aires. The majestic main church is protected by the wall, with an imposing marble portal, and through which you can climb to the roof to see closely the bronze bell in the Misericórdia tower

The Sanctuary of Nossa Senhora d'Aires is one of the most emblematic Baroque shrines of pilgrimage in Alentejo, and originated in the 15th century (from the miraculous appearance of an image of Our Lady inside a clay pot to a farmer in the region), but became famous in the Baroque period when, the plague spreading in Évora, the city inhabitants promised to Our Lady d'Aires they would build a grandiose edifice in case the plague came to an end.

From 1744, the ancient building was demolished and the majestic and scenic sanctuary that still exists today was built. The great influx of pilgrims and the free market granted by royal charter in 1751 contributed greatly to the sanctuary's grandiosity. The works continued for the second half of the 18th century, and were only finished in 1804. The main façade is the most monumental part, with its central body widely decorated, flanked by two towers, already





Castle of Alvito

The most outstanding patrimonial element of Alvito has its origin in the 13th century and in the figure of the lord of the village, Estêvão Anes. The current feature of the monument is the result of a reconstruction carried out from 1481, by João Fernandes da Silveira, chancellor major and vedor of the farm of D. João II. The works started in 1494 and were completed 10 years later. The keep is an impressive Manueline scenic piece, with its Mudéjar-style windows. The chapel of the palace dates back to 1548 and new works were carried out in the 17th century.

rococo style. We do not leave this village without taking a souvenir that is a UNESCO World Heritage Site, the "Arte Chocalheira". Produced with love by the local

master rattlesmen, the rattles still serve their purpose today, locating cattle in pastures, a kind of ancestral GPS.



Castle of Viana do Alentejo

The walled system of Viana do Alentejo has its origin in the decision of King D. Dinis who, in 1313, ordered the construction of a fence torn by three doors. It is not known if the works have been totally carried out, because the whole has undergone a reconstruction at the end of the Middle Ages. The result was a fortress full of exoticism, proper of the Mudéjar taste of the time. It is pentagonal in shape, with angles reinforced by cylindrical towers topped by large crowns, the largest of which, fitted with bell rings, over the keep. The walled enclosure was used for the construction of the main church, the Misericórdia church and the City Hall, which transformed the castle into a very little military stronghold.

and also...

Spring Festival – June
Aires Fair – September
Saints Fair (Alvito) – Novembro
Rattle Fair

The annual fair of Alcáçovas, also called "Rattle Fair", is held at Largo da Gamita on the fourth Sunday of July. Since the 18th century, the town of Alcáçovas

has been distinguished by the manufacture and commercialization of rattles, transforming these simple utilitarian objects into artistic and decorative pieces. The Alcáçovas Fair is an open-air old fair, with about two hundred years, where were commercialized several articles, namely, rattles.

EASTERN PATH stage

Cuba O Alvito O Viana do Alentejo



Distance 29 km Maximum altitude 276 m **Cumulative increase** 502 m Cumulative descent -429 m **Duration** 8h15m

Difficulty (0-5) 4



We began this stage at Rua de Serpa Pinto, We return to the Path, with more energies the junction, we turn left another 2,4 km. brandy, at the Central Café of Vila Ruiva. After the houses, the Path is made on the left, where at the end we find a regional road. We We do this part of the Path by the national follow short meters to the right, to enter the road 258-1, for more 4.7 km, and we cross the first path on the left roadside.

bridge. We continue straight ahead 4.8 km, we reach Alvito. choosing the left of the main path, at the only intersection. We've spotted a hermitage We continue on Rua do Espírito Santo, admire on the road 258-1. It is close to the Ermida the grandiose Alvito Castle, and on Rua das de Nossa Senhora da Represa that we take Fábricas we leave the village, between green a short break. We take advantage, and by fields and olive trees. We turn on the first on a detour of 200 m, in Cuba's direction, we the right and follow the dirt track for 5.6 km. visit the ruins of the ancient Roman dam. An We arrive to Água de Peixe by tarmac road, ancient reservoir where you can still observe where we find the Solar de Água de Peixe, the solidity and functionality characteristic of a noble house with a 15th century chapel, Roman architecture.

next to the statue of Christopher Columbus. to do the 2 km until Vila Ruiva. We enter At the end of the street, at the roundabout, we the south side by the N258 and get to know follow on the right at Estrada da Circunvalação the small village, its friendly inhabitants and to the village exit. On the dirt track, we'll go its long history. We continue towards the straight ahead, for 2,1 km. Unfortunately, it sign that indicates Alvito. Before leaving, we is not possible to follow the old Roman Way, stock up and taste the famous coffee "com which is now crossed by private estates. At cheirinho" (with a little smell), the regional

bridge over Odivelas Stream. After the bridge, we go up on the left to the dirt road, where We advance without detours until we see an we pass under the bridge and follow 1.3 km. irrigation channel, which we cross on a small Then, on the right, we follow a dirt track until

of Mudéjar style. We continue the Path on

dirt track, that after 5.1 km takes us to Viana do to this old town. Alentejo, at the foot of the mountain range. We

TIPS

Always carry water, supplies, sunscreen, a hat, waterproof, comfortable shoes, and a map.

PUBLIC ENTITIES

- Viana do Alentejo City Council +351 266 930 010
- Aguiar Parish Council +351 266 930 863
- Viana do Alentejo Parish Council +351 266 953 317
- Alvito City Council +351 284 480 800

SUPPORT

- CTT Post Office
- Bank/Cash Dispenser
- Tourism Office +351 266 930 010
- TAXI Táxis

POINTS OF INTEREST

- 1 Nossa Senhora da Assunção Main Church
- Nossa Senhora D'Aires Sanctuary
- Zambujeiro Dolmen

the right, where the tarmac gives way to the walk the N257 and Rua da Amendoeira and get

- Wiana do Alentejo Castle
- Nossa Senhora da Piedade Hermitage
- R Senhor Jesus do Cruzeiro Hermitage
- Cruz Fountain
- Nossa Senhora D'Aires Fountain
- Escudeiros Fountain
- Traditional Pottery
- Manueline Gates in the Old Center

HEALTH

- Viana do Alentejo Health Center +351 266 930 050
- Health Center (Aguiar) +351 266 791 278
- Pharmacy

USEFUL CONTACTS

Viana do Alentejo Fire Department:

+351 266 953 123

GNR - National Republican Guard:

+351 266 953 126

Municipal Service of Civil Protection: +351 967 259 905 (24h)

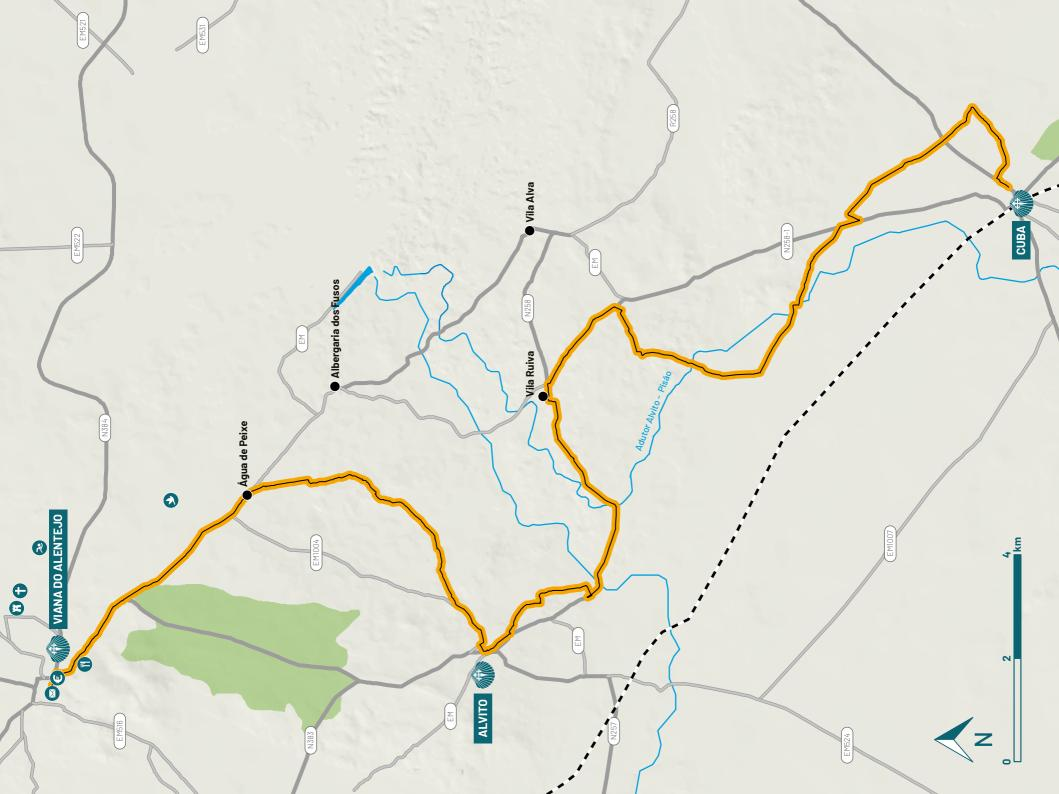
www.visitalentejo.pt www.visitribatejo.pt www.caminhosdesantiagoalentejoribatejo.pt



CODE OF CONDUCT

Do not leave the marked and signaled route. Do not approach cliffs. Pay attention to the markings. Do not dispose of organic or inorganic waste during the trail, take a bag for this purpose. If you see garbage, collect it, help us to keep the Paths clean. Beware of livestock, don't bother the animals. Leave Nature intact. Do not collect plants, animals or rocks. Avoid making noise. Respect private property, close gates and barriers. Don't light fires and be careful with cigarettes. Do not vandalize the Paths signage.





Viana do Alentejo 🔾 Évora

R

stage

There is not enough space here to the describe the many obligatory visits that the fascinating Évora offers us: the Cathedral, the countless churches, the Roman temple, the University, the genuine and ancient alleys, the convents and megalithic monuments in the vicinity, the Capela dos Ossos (Bones Chapel) in the Church of São. Francisco, where the message on the door is a reminder of the timeless human frailty: "We bones who





Church of Santo Antão (gothic altar pediment)

One of the most monumental churches in Évora was finished in the time of cardinal D. Henrique. The scenic and austere Mannerist church-salon was started in 1557, according to the architect Miguel de Arruda's project. The temple was completed in 1563, but an earthquake, five years later, required some restoration works, with the whole finished in 1570, the year in which the cardinal D. Henrique also promoted the construction of the fountain of Praça do Giraldo square. Most of the contents date back to the 17th and 18th centuries, with the exception of the alabaster altar pediment, where the Apostolate (and Santiago among the apostles) was depicted, one of the few works of Evora sculpture of the 15th century that are still preserved.



Cathedral of Évora

The main portal of Évora's Cathedral, built in the 30s of the 14th century by a company of sculptors, which probably included the famous master Pero, was commissioned by Bishop D. Pedro Martínez. It is the most important monumental portal of Portuguese art of the 14th century, representing Saint Peter and Saint Paul accompanied by the apostles, including St. James Major, the first on the north side of the door, represented with the shoulder bag, decorated with the scallop.

are here, waiting for yours"... Without forgetting the Church of São Tiago, which for more than 700 years has exhibited on the top of its pediment the apostle Santiago on horseback, fighting the Moors. The magnificent interior is covered with *azulejo* murals and paintings from more recent times, enhanced with a beautiful golden carved altarpiece in the main chapel.



and also...

São João Fair

The Saint John's Fair has existed under this name since 1569, but other fairs were already held at the Rossio de São Brás in Évora: Feira de Santiago (1275), Feira Franqueada (since 1286), Feira dos Pucarinhos ou das Candeias (1525), Feira dos Estudantes (1569), Feira dos Ramos (1839), Feira Nova de São Cipriano (since 1900). The first Feira de São João was held in the largest open space in Évora, the Rossio de São Brás, on June 24, 1569. Years later, in 1574, D. Sebastião's license was created, which regulated that the fair would always take place in the space where it still takes place today. At that time, as still a little bit today, the Fair was composed of merchants' tents and crafts, such as gold and silver goldsmiths,

merchants, candle-makers, boilermakers, silk leather tanners, colored cloth merchants, crockery potters, spinners, shoemakers, weavers, etc. With the passing of time, although the popular character has not changed, the Feira de São João de Évora has undergone some changes. During the Estado Novo (New State), after 1940, it served to reinforce the Portuguese culture, with the costume parades and other manifestations that would transmit the idea of a united, even imperial, homeland. After the 25th of April 1974, the fair was modernized, and the economic activities started to be highlighted. The importance of the São João Fair for Évora has been such that, in the middle of the 20th century, the municipal holiday was fixed on June 29th (Saint Peter's Day).

Viana do Alentejo O Évora

stage



Distance 36 km Maximum altitude 292 m **Cumulative increase** 365 m Cumulative descent -326 m **Duration** 8h45m

Difficulty (0-5) 3



Every silver lining has a cloud! And when you de Camões. A little further north there used to apostle's cathedral...

We travel under ten kilometers without From here to Évora the journey will be history to the quiet village of Aguiar. In days severe and lonely, in which the monotony of of extreme heat, prudence advises that we yellowness of the stubble is barely broken by recover here, enjoying a long provincial the abundant ruminants and by the migrant gazpacho, followed by any traditional delicacy storks who settled permanently in the that accentuates laziness and encourages plain, fed by the ponds of the indolent river you to put your boots away for today... The Xarrama. The Path leads us to the famous ancients suggested it by leaving the imposing Giraldo Square, in honour of the legendary Anta de Aguiar dolmen beside the Path, for robber Geraldo Sem Pavor (Without Fear), an improvised backrest. In a fiercer way, who redeemed himself before D. Afonso or in cooler weather, we follow the ancient Henriques when he conquered Évora from Roman military route, from the Emperor the Moors, a heroic feat forever immortalized Antonino Pio's itinerary, which connected in the city's coat of arms. At the Tourism Ebora Liberalitas Julia (Évora) to Pax Julia (Beja), Office we take care of the well-deserved and we see the Camoeira redoubt, a fortified rest and we collect itinerary to guide us in manor house from the 15th century, allegedly the discovery of this city, a UNESCO World built by a relative of the distinguished Luís Vaz Heritage Site.

leave Viana, there is the certainty that you be the Camoeira Port, known for the road that either hate or love this "queen stage". But crossed it, nicknamed "Diabos" (Devils), which the arrival in Évora is a great and abundant belonged to Adriano's empire. With attention, reward, a solemn moment of ecstasy, almost it is still possible to discover a granite column as if we were already staring in front of the more than 2 meters long, the former stepping stone to cross the Xarrama River

TIPS

Always carry water, supplies, sunscreen, a hat, waterproof, comfortable shoes, and a map.

PUBLIC ENTITIES

Évora City Council +351 266 777 000

Évora Parish Councils (São Mamede. Sé. São Pedro and Santo Antão) +351 266 707 792

SUPPORT

CTT Post Office

Bank/Cash Dispenser

Évora Tourism Office +351 266 777 071

TAXI Táxis

POINTS OF INTEREST

São Bento de Castris Monastery

Remédios Monastery

Évora Cathedral

Nossa Senhora da Cabeça Chapel

São Brás Church

Santo Antão Church

São Francisco Church and Ossos Chapel

São Mamede Church

São Tiago Church

- Misericórdia Church
- Nossa Senhora das Mercês Church

Água da Prata Aqueduct

D. Isabel Roman Arch

Almendres Cromlech

Cordovil House

Colored Houses

Praca do Giraldo Fountain

Domus

Nossa Senhora do Ó Hermitage

Playroom and Toy Museum

Scale House

Évora Roman Temple

HEALTH

Espírito Santo de Évora Hospital +351 266 740 100

Pharmacy

USEFUL CONTACTS

GNR - National Republican Guard:

+351 266 748 400

PSP – Public Security Police: +351 266 760 450 Évora Civil Protection: +351 800 206 405

www.visitalentejo.pt www.visitribateio.pt www.caminhosdesantiagoalentejoribatejo.pt



CODE OF CONDUCT

Do not leave the marked and signaled route. Do not approach cliffs. Pay attention to the markings. Do not dispose of organic or inorganic waste during the trail, take a bag for this purpose. If you see garbage, collect it, help us to keep the Paths clean. Beware of livestock, don't bother the animals. Leave Nature intact. Do not collect plants, animals or rocks. Avoid making noise. Respect private property, close gates and barriers. Don't light fires and be careful with cigarettes. Do not vandalize the Paths signage.





Évora O São Miguel de Machede





Évora is one of the cities with the richest historical past in the world. We could stay there, or come back a hundred times and, as Raul Proença says (in Guia de Portugal), we would always find "(...) towers that rise up, walls that crush us, crossroads that make us perplexed, façades that advance or retract, slopes, kinks, niches, small chests, counters, watercolor sections, (...)."

Therefore, we progressed through the streets and narrow alleys to the busiest roads leading us to the outskirts of the city, with the promise of returning soon. We leave Évora through the Estrada dos Aliados (Allies Road), to "conquer" Evoramonte, inspired by the legendary character of the knight matamouros (Moor-slayer) Geraldo "Sem

Pavor" (Without fear), who appears on Évora's coat of arms just like Santiago in many other cities. But first, we pass through Azaruja, where we find the Palácio dos Condes da Azarujinha (Palace of the Counts of Azarujinha), a title created by D. Carlos I in 1890, to honor António Augusto de Frei-

tas, a native of Marinha Grande, who enriched himself in the glass business and embarked on a political career in the regenerating field. His connection to the Alentejo is justified by the fact that he was a great entrepreneur in the cork business, and even ended up dividing his large prop-

Church of Nossa Senhora de Machede

In the old parish of São Miguel de Machede, we can find the church of Our Lady with the same name. Built in the 16th century, it is another austere and monumental Mannerist church of Alentejo. In baroque times, it was the object of great renovation, and practically all the artistic contents of the interior as well as the dynamic appearance of the towers of the main façade, date from that time. In 1758, the church of Nossa Senhora da Natividade (Our Lady of the Nativity) de Machede had three altars. In addition to the main altarpiece, dedicated to the patron saint, there was another dedicated to Nossa Senhora do Rosário (Our Lady of the Rosary) and a third one to the blessed souls of the Purgatory.

erty into different plots of land for the benefit of the local population. It's an eclectic building, characterized by turrets, terraces and lowered spans, in the style of the wealthy residential architecture of the end of the 19th century.

In the possession of important members of the Alentejo nobility, Azaruja must have promoted the construction of its pillory in the 18th century, long after the great pillories outbreak in the country, which was coincident with the charters concession by D. Manuel I. The current location was conferred already in the 20th century, when the small surrounding garden was benefited. It's an elaborate pillory, with а hexagonal column and a conical pineshaped finishing, probably the noble hunting area and not with only which is associated with a municipal autonomy.



Church of São Miguel de Machede

The church was built in the second half of the 16th century. In 1758, the church had five altars. In addition to the main altarpiece dedicated to São Miguel, there were altarpieces dedicated to São Pedro (St Peter), Nossa Senhora do Rosário (Our Lady of the Rosary), and Santo António (St Anthony).

Hermitage of Nossa Senhora do Monte do Carmo

This hermitage of Our Lady is actually a baroque shrine of regional pilgrimage, which reached its peak in the 19th century. The origins, however, are earlier and point to a hermitage inhabited by hermits before the mid-18th century. The present sanctuary was started in 1757, by the initiative of D. Frei Miguel de Távora, Archbishop of Évora. Inside this small and octagonal temple, marked by altars of rococo wood carving, there is an impressive repository of ex-vows painted in different types of material, from wax to leather, but there are also achievements with human hair and reptile skin. As a pilgrimage destination, the sanctuary has a caretaker's house and two inns (large and small). An important part of this heritage is now a hotel.

and also...

Festivities of São Miguel Machede - August **Know-How Fairs** – September

Ponto&Alto Festival

The Festival de Cante Alentejano de São Miguel de Machede takes place in September and aims to contribute to the enrichment of the traditional songbook, encouraging the emergence of new trends, giving an opportunity for the recognition of talents identified with the Cante Alentejano, in safeguarding

this Intangible Heritage of Humanity, recognized by UNESCO.

An initiative by the Grupo de Cantadeiras de São Miguel de Machede and the Grupo de Cantadores "Os Marchantes", in partnership with the Party Planning Committee and the Parish Council of São Miguel de Machede, and all the other local institutions and companies.

Évora O São Miguel de Machede



stage



Distance 23 km Maximum altitude 306 m **Cumulative increase** 339 m Cumulative descent -398 m. **Duration** 6h45m Difficulty (0-5) 4



of our journey.

now on a beautiful narrow and rustic trail, to the estate's edge. leading us to the valley of the Degebe River, just after climbing a small elevation. We We continue through successive hills and follow the river for 2 km, until a gate blocking "courelas" (small cultivation plots), in a more the path reminds us that it is time to roll up undulating landscape, with some ravines and our pants and wade across the river. We are an immense quantity of different species birds, on an old medieval way that connects Évora and even a splendid vineyard where a flock of to Nossa Senhora de Machede, and we can goats also grazes. We are in the property of still see the stones that paved it and, on the Casa Relvas, and it is worth suggesting a slight left, some of the "posts" that used to help the detour for a visit to the modern cellar, easily walkers to cross the river

Without further detours, we arrive at Nossa Senhora de Machede. We cross the bridge We are in the vicinities of São Miguel de of Roman origin over the Machede stream Machede, so, with or without a detour, we and climb the slope to the top, where the enter the village soon after and finish the church stands out among the lower houses. stage in Praça da República square, next A village where leather is well crafted, and to the parish church of the patron Saint

We pass the small bridge over the river which justifies the anomalous number of Xarrama, the neighborhood of Santa Luzia coffee shops in Largo da Casa do Povo and, straight ahead on the Path, already in square. We take Rua 25 de Abril on the left, macadam, we reach the gates of Herdade da but just 100 metres ahead we turn and Fonte Coberta, about 5 km after the beginning descend Rua do Depósito. At the bend we leave the tarmac and continue along the dirt road on the right, until we are immersed in We bypass the entire property on the left, another extensive olive grove that we cross

> seen on our left, in where you can taste the wines and other local products.

we can see, on the outskirts, the tannery, Michael the Archangel. If you haven't done

accommodation by asking the parish council or have some free time, take the opportunity to visit one of the restaurants in the area, where you Monte do Álamo and its winery, located near this can't miss the delicacy of "bochechas de porco village.

so before, it's time to start thinking about getting com migas" (pork cheeks with crumbs). If you

TIPS

Always carry water, supplies, sunscreen, a hat, waterproof, comfortable shoes, and a map.

PUBLIC ENTITIES

- Évora City Council +351 266 777 000
- São Miguel de Machede Parish Council +351 266 987 186

SUPPORT

- CTT Post Office
- TAXI Táxis Fonte Boa +351 266 987 171
- **11** Adega do Miguel +351 968 782 475
- Café Central +351 266 743 279
- Snack Bar Varanda +351 266 987 227

POINTS OF INTEREST

- Nossa Senhora de Machede Church
- ← São Miguel de Machede Church

HEALTH



Pharmacy

USEFUL CONTACTS

Fire Department: +351 266 702 122

PSP – Public Security Police: +351 266 760 450

GNR - National Republican Guard:

+351 266 987 123

GNR – Évora Territorial Station:

+351 266 748 400

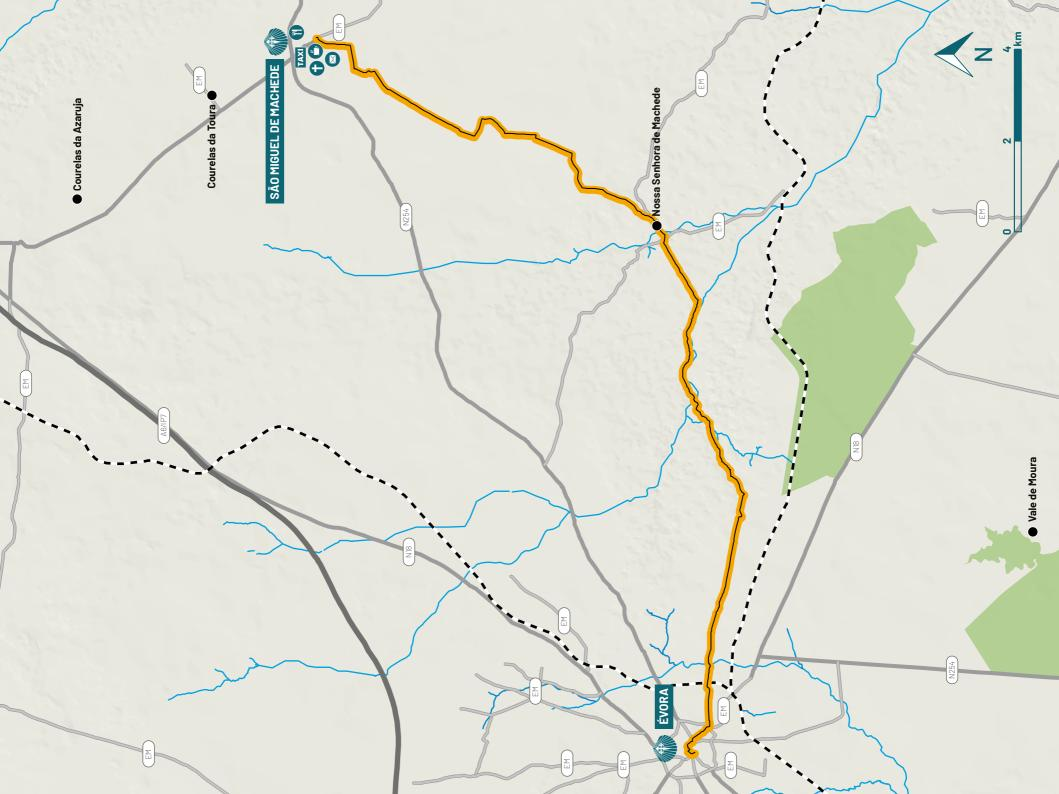
www.visitalentejo.pt www.visitribatejo.pt www.caminhosdesantiagoalentejoribatejo.pt



CODE OF CONDUCT

Do not leave the marked and signaled route. Do not approach cliffs. Pay attention to the markings. Do not dispose of organic or inorganic waste during the trail, take a bag for this purpose. If you see garbage, collect it, help us to keep the Paths clean. Beware of livestock, don't bother the animals. Leave Nature intact. Do not collect plants, animals or rocks. Avoid making noise. Respect private property, close gates and barriers. Don't light fires and be careful with cigarettes. Do not vandalize the Paths signage.





S. Miguel de Machede O Evoramonte





The walled perimeter of Evoramonte Castle dates back to the beginning of the 14th century when D. Dinis ordered the town fortification. From there, the panorama is grandiose and stern, with a vast and imperturbable horizon that takes our breath away. Today, Evoramonte is the seat of the European Network of Sites of Peace, a network of places in Europe where peace treaties or capitulations were signed, represented by public and private institutions, in order to work together to build a culture of peace and promote these places based on their Common Historical Heritage - the PEACE. In the time of D. João I, the castle became the property of D. Nuno Álvares Pereira and, about a century later, a formidable palace was built, marked by four cylindrical towers that define a quadrangular perimeter. The work, of clear Italian influence, was conducted by the architect Francisco de Arruda in 1531.

It's history who makes the village. A history that is visible in the Igreja de São Pedro (St Peter) de Fora which, as the name indicates, was (still is) outside ("fora") of Evoramonte. The temple is of medieval origin (as can be seen from the double arch window that still tears in the back wall of the main chapel), but it was partly destroyed by the earthquake

of 1531, which led to an almost complete reconstruction of the whole. The main chapel was under construction in 1577, as was the main altarpiece, one of the most important Mannerist altarpieces in the Alenteio. Inside, the altarpieces of the chapel Santíssimo Nome de Jesus (Holy Name of Jesus), from the beginning of the 17th century, and the one of Santo António (St Anthony), already fully baroque, from the mid-18th century, are also noteworthy. The primary school, which adjoins the southern facade of the church, was built in 1878. The entrance to the temple is preceded by a small porch in the shape of a temple, and the front





Hermitage of São Sebastião

The Ermida de São Sebastião (Hermitage of St Sebastian), located next to the road that connects the low village to Evoramonte Castle, evidences a construction contemporary of almost all the extramural chapels that can be found in the parish. With a square main chapel and a hemispherical dome, this is also the oldest element of this historic building. Situated near the castle's gate Porta de São Sebastião, the chapel has undergone an important reform in 1779. Also of note here are the wall paintings and sgraffitos of the main chapel vault where, according to Túlio Espanca, crosses of the Order of Malta, along with other motifs, may appear.

is crowned by an image of São Pedro, probably executed in the first half of the 16th century.

Only a pale image of what the pillory of Evoramonte might have been that evoked the autonomy of the county remains. It was broken on an uncertain date of the 19th century, and the parts ended up being lost, except for a parallelepiped plinth on which the column was based, and some stem elements, now integrated into the bell tower of the Igreja de Santa Maria (St Mary's Church). Evoramonte was awarded a charter in 1248 and received a new charter from D. Manuel I in 1516. In 1855, with its integration in the municipality of Estremoz, the pillory ended up being demolished and never rebuilt again.

Still on the urban perimeter of Evoramonte, the church of Misericórdia (Mercy) stands out, as well as a church with porches, of the village's heritage. The origin of the temple dates back to 1527, the year from which local Misericórdia is documented. At the main altar, there is an ara stone that bears the date of 1575. the approximate year to date the construction works of the temple. Everything indicates that it was always a Misericórdia of few resources, which didn't have a hospital in the 19th century. Even so, it was the object of a relevant artistic filling, such as the azulejo tiles attributed to the workshop of Policarpo de Oliveira Bernardes and the two sets of processional flags, one from the mid-17th century and the other from the middle of the following century.

S. Miguel de Machede D Evoramonte



Distance 23 km Maximum altitude 363 m **Cumulative increase** 419 m Cumulative descent -288 m **Duration** 5h45m

Difficulty (0-5) 3



tunnel that forces us to bend our back.

but two, because we also find another small Senhora do Carmo. on the left. dam on the right. We turn left and we follow the larger dam bank until Courelas da Toura, with lots of shade and fresh air.

We cross beautiful vineyards and cultivated a soul. After some gates and some dry streams, fields until we see the asphalt again, confluent the landscape opens and we cross through on one side with the Paço da Quinta and on the middle of chickens and sheep, in a small the right with the hermitage of Nossa Senhora degraded hill, guarded by some fiercer and, dos Remédios, surrounded by homemade fortunately, trapped dogs.... The environment is vegetable gardens, with an unusual wayside still rural, along a narrow paved road that ends cross on a whitewashed pedestal, closer to up intersecting the national road N18, at the the road. Until Azaruja we'll walk another 4.5 entrance of Evoramonte, next to the gas station.

We bypass Praça da República square on km, first on the road to the sign that indicates the right, going down to the cobbled lane of Monte Branco on the right. Then, by the dirt Rua dos Castelos. After walking over the dry road that conducts us through successive stream, we access a vacant field and, ahead, small agricultural properties (courelas), until we have the national road N254 on an elevated another asphalted street, that leads us to platform, which we have to pass through a low the entrance of Azaruja by Rua das Courelas, ending near the Praça de Touros (Bullring).

Already on the other side, we continue 400 m to the left is the Palácio dos Condes da through the midst of sheep flocks surprised Azarujinha, an imposing palace of neoclassical to see us there. We open and close successive architecture, which is not open to visitors. We braided wire gates, walking 2 km through the walk up to Largo da Igreja square and from middle of the cork and holm oak forest until a there, on a wide macadam road, we follow vast water plan opens in front of us. Not one the indications to the hermitage of Nossa

> Before the hermitage, we turn right through a gate and proceed inside the cork and holm oak forest, ever more dense for 6 km without seeing

TIPS

stage

Always carry water, supplies, sunscreen, a hat, waterproof, comfortable shoes, and a map.

PUBLIC ENTITIES

- Estremoz City Council +351 268 339 200
- **Evoramonte Parish Council** +351 268 950 200

SUPPORT

- Bank/Cash Dispenser
- Evoramonte Parish +351 266 467 203
- Camping Site
- + 268 959 283 / 936 799 249
- Supermarket

POINTS OF INTEREST

- Evoramonte Castle
- El-Rei Fountain/Santo Estêvão Fountain (Evoramonte)
- São Marcos Hermitage
- São Lourenço Hermitage
- Santa Margarida Hermitage
- Santo Estêvão Hermitage
- São Sebastião Hermitage

- R São Brás Hermitage
- R Public Cistern
- R Evoramonte Pillory
- Evoramonte Convention House
- Former Council House
- R Evoramonte Common Barn
- Misericórdia de Evoramonte Church
- São Pedro Church (Evoramonte)
- Nossa Senhora da Conceição Church (Evoramonte)
- Santa Rita de Cássia Church

HEALTH

Estremoz Health Center

USEFUL CONTACTS

Estremoz Fire Department: +351 268 337 360

Estremoz Civil Protection: +351 268 080 250 GNR – Estremoz Territorial Station:

+351 268 322 804

PSP - Public Security Police: +351 268 338 470

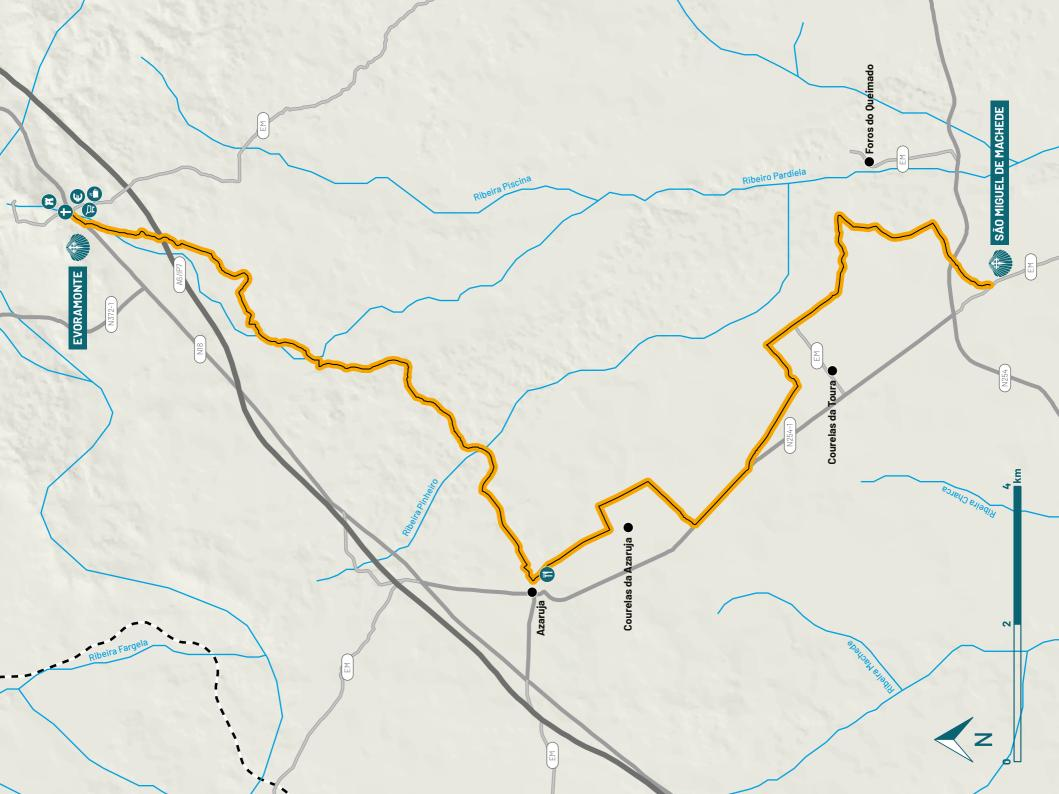
www.visitalentejo.pt www.visitribatejo.pt www.caminhosdesantiagoalentejoribatejo.pt



CODE OF CONDUCT

Do not leave the marked and signaled route. Do not approach cliffs. Pay attention to the markings. Do not dispose of organic or inorganic waste during the trail, take a bag for this purpose. If you see garbage, collect it, help us to keep the Paths clean. Beware of livestock, don't bother the animals. Leave Nature intact. Do not collect plants, animals or rocks. Avoid making noise. Respect private property, close gates and barriers. Don't light fires and be careful with cigarettes. Do not vandalize the Paths signage.





Evoramonte © Estremoz





Until Estremoz we will have another journey of long intimacy with the cork oak and holm oak forest, winding through the dark green of the plantations and the buildings of the scarce estates. It is essential to prepare ourselves, both in terms of physical supply and mental robustness, because it is not foreseeable that we will find any kind of support on the Way.

In the city, the religious presence is quite profuse, with the presence of the Church and its religious orders, with convents, churches, chapels, and hermitages spread throughout the commune. An example of this is the Igreja de Santiago de Estremoz church, founded in the reign of D. Afonso III. Its edification, on the northwestern edge of the perimeter wall, and in a land that would be

called "the Loureiro", meant the constitution of an element on the definition of Estremoz urbanism and unification of a neighborhood called "Santiago". Despite the great transformations the temple underwent, especially in the 17th century, it is still possible to see the Order of Avis cross on the main façade.

In the municipal museum, we quickly put aside the external attractions so that, in the words of José Saramago, "(...) we can marvel, at will, at the clay dolls that have taken their name from Estremoz. To marvel, he says, and there's no better term. (...) The traveler doesn't know where to look (...)". And he finishes

Palace of the Court

Attached to the castle and the royal palace, this building dates back to the time of D. Dinis and is contemporary with the construction of the castle's keep, since Master Anton's signature is exhibited in both monuments. The palace is preceded by a galilé of five spans, which was initially covered by a wooden ceiling, however replaced by the current vault of crossed ogives, in the reign of D. Manuel I. In the center, a pointed portal surmounted by a sculptural frame with the insignia of D. Afonso IV (the monarch who supposedly finished the set) allows access to the audience hall, a space of trapezoidal plant covered by a Manueline octagonal vault.

inventing "To Estremoz you will go, its dolls you will see, your soul you will save" (in Viagem a Portugal).

The city also reveals the statue of Rainha Santa Isabel (Holy Queen Elizabeth), by the sculptor Martins Correia, which evokes the importance of D. Isabel of Aragon for Estremoz. The Queen, D. Dinis' wife, elected Estremoz as her place of residence for long periods and died here on July 4, 1336. She was herself a pilgrim to Santiago de Compostela in 1325, shortly after the death of D. Dinis, and there are still signs that point to a second pilgrimage in 1335. The list of miracles attributed to her was approved by Leon X in 1516, and the gueen was canonized in 1625.

Integrated into the Pousada de Estremoz hotel, the Rainha Santa Isabel Chapel also evokes the importance of the Queen's memory in Estremoz history. The oratory was built in 1659 by Queen D. Luísa de Gusmão, but the whole is, however, worth the magnificent works carried out on the initiative of D. João V, between the 20s and 30s of the 18th century, which gave the

temple its appearance of total art. Oil paintings attributed to André Gonçalves and *azulejo* panels by Teotónio dos Santos illustrate the miracles of St Elizabeth of Aragon. The importance of the Holy Queen for Estremoz population

was also witnessed by the 1808 inscription accompanying the chapel's marble choir, in which the inhabitants of Estremoz thank her divine intervention for the protection granted during the French invasions.



Professor Joaquim Vermelho Municipal Museum

The building construction dates back to the 13th/14th century and it underwent renovations in the following centuries. You can visit there the permanent exhibition, which is divided into two floors and located at the top of the popular art collections (horn, cork, and wood) by artisans such as Mestre Rolo, José Vinagre, or Joaquim Velhinho. The reconstitution of an Alentejo House from the end of the 19th century is also presented, and on the ground floor, the Estremoz figurative and local pottery collections from the last two decades of the 19th and early 20th centuries.

and also...

Traditional Fair of Estremoz – May
Rainha Santa Isabel Festival – July
Traditional Fair of Santiago – July
Festivities of Exaltação de Santa Cruz – September
Festivities of N. Sr.a dos Mártires – September
Estremoz Dolls

The production of clay figures, commonly known as "Estremoz Dolls", is an art with more than three

centuries and is part of the cultural identity of this commune. More than one hundred different figures are inventoried and new themes are invented every day, always related to the daily life of the Alentejo people, in their rural and urban living. The skillful hands that work with clay give life to the emblematic figures that, with their bright colors and unique shapes, enchant those who pass through here.

Evoramonte © Estremoz





Distance 25 km Maximum altitude 493 m Cumulative increase 662 m Cumulative descent -608 m **Duration** 7h00m Difficulty (0-5) 4



Herdade da Junceira, along 6 km.

many other items.

continue along the trail between the cork the continuation of our way up to the walls oak forest and across the plateau, now also of Estremoz. with aligned olive groves and vineyards. The estates Herdade da Junceira and Herdade da After a slight ascent, we reached the bastion Defesa are reference areas for hunters, but wall and penetrated this fortification through now the land is fenced to protect cattle and the Porta de Évora gate. On the right, we crops, and we are forced to deviate and enter continue the stone path, next to the wall, the road (N381), near a viaduct over the Tera and enter the Castle through Rua do Arco de stream, fortunately with little traffic. Along Santarém. Inside the wall of the citadel we the way, the landscape looks like a mosaic, go to the Municipal Museum for information. where the yellow of the stubble alternates

Back to the central square, we cross the with the reddish vineyards in the autumn road and enter Rua das Correias, following period. After almost 3 km, in front of a farm the signs that indicate Ermida de S. Brás with an atypical circular house, we detour to immediately to the left. We go up until the left, to the dirt track. Further on we see we find the gate of Monte da Alagoinha, the motorway and pass through the lower and then access, on the left, a dirt track to tunnel, always following the macadamia road until a junction.

In the middle of the cork oak forest, we see On the right we see Estremoz in the horizon! the marks of the periodic harvests of the Another passage through the motorway, valuable cork, transformed into stoppers, now on a viaduct and, straight ahead, we "cocharros" (sort of spoon to drink water reach the bustling intersection of the N4 from the fountain, typical from Alentejo) and national road. We walk 150 m on the left side of the road and, very carefully, cross the N4 to the other side, next to the white house From the nearby Herdade da Defesa we with blue stripes on the corner. We can see

TIPS

Always carry water, supplies, sunscreen, a hat, waterproof, comfortable shoes, and a map.

PUBLIC ENTITIES

- Estremoz City Council +351 268 339 200
- Estremoz Parish Councils (Santa Maria and Santo André) +351 268 323 577

SUPPORT

- Bank/Cash Dispenser
- CTT Post Office
- Tourism Office/Casa de Estremoz +351 268 339 227
- Santo André de Estremoz Parish Social Center +351 268 324 842
- Supermarket

POINTS OF INTEREST

- Prof. Joaquim Vermelho Municipal Museum
- Marqueses de Praia e Monforte Palace
- Estremoz Castle
- "Bonecos de Estremoz" Clay Pottery Figurines
- Living Science Center

- Gadanha Lake
- Former Council House/Alcaide-Mor House
- Santiago Neighborhood
- Rainha Santa Isabel Chapel
- Santiago Church
- Santa Maria Church
- ♠ São Francisco Church
- Montado Alentejano (Typical Alentejo Cork and Holm Oak forest)
- Serra d'Ossa (Moutain Range)
- Vineyards

HEALTH

- Estremoz Health Center +351 268 337 700
- Pharmacy

USEFUL CONTACTS

Forest Fires: 117

Estremoz Fire Department:

+351 268 337 360

Estremoz Civil Protection: +351 268 080 250 GNR - Estremoz National Republican Guard:

+351 268 322 804

PSP – Public Security Police: +351 268 338 470

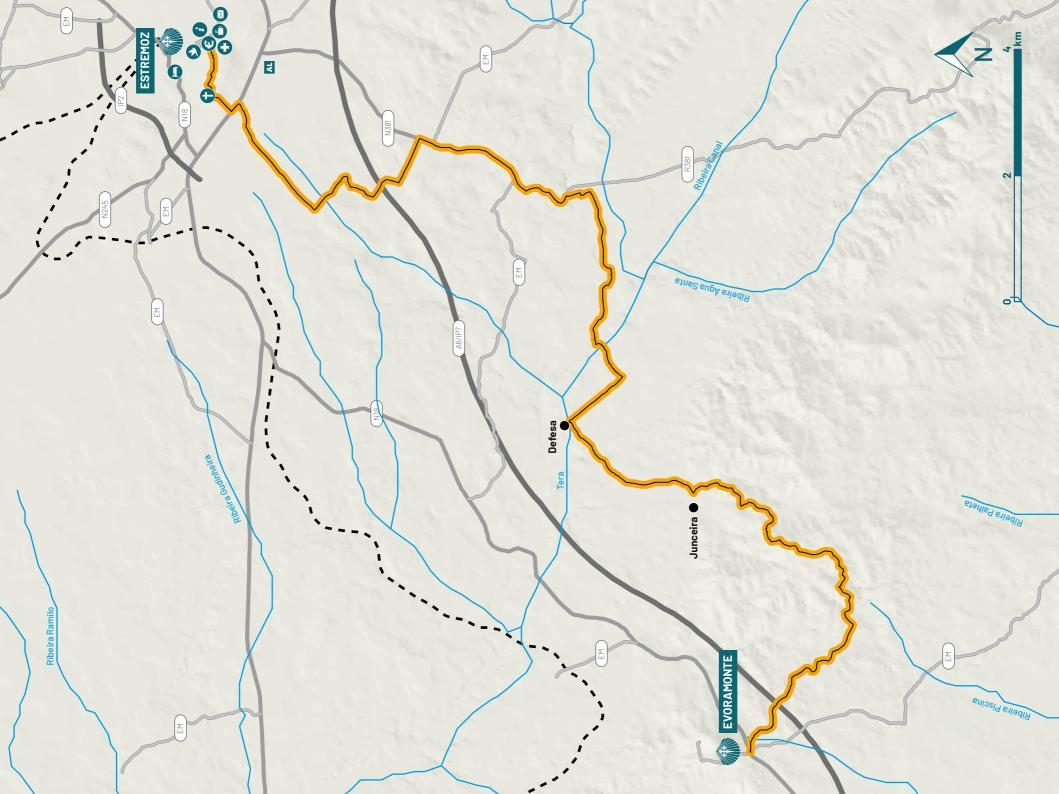
www.visitalentejo.pt www.visitribatejo.pt www.caminhosdesantiagoalentejoribatejo.pt



CODE OF CONDUCT

Do not leave the marked and signaled route. Do not approach cliffs. Pay attention to the markings. Do not dispose of organic or inorganic waste during the trail, take a bag for this purpose. If you see garbage, collect it, help us to keep the Paths clean. Beware of livestock, don't bother the animals. Leave Nature intact. Do not collect plants, animals or rocks. Avoid making noise. Respect private property, close gates and barriers. Don't light fires and be careful with cigarettes. Do not vandalize the Paths signage.





Estremoz O Sousel





A village of great historical interest of the Middle Ages, Sousel is a true municipality with history, the same that helps to explain the origins of its name, shrouded in great controversy. For many, the origin is in the phrase pronounced by D. Nuno Álvares Pereira, the kingdom's constable at the time of D. João L - "Ora Sus a FII" - in 1834. in prayer during the battle to defend against the Castilians. For others, the name comes from the fennel Seseli, which grows wild in the local fields

Documented since the mid-13th century, the tradition pointing to D. Nuno Álvares Pereira as the founder of the locality is nevertheless fictitious. The town became the county seat in the 17th century, date of the pillory construction whose current

location does not correspond to the original. It intended to slightly imitate the Manueline pillories, through an octagonal shaft, rings, with a pine coneshaped end. It is known that, in 1940, the pillory of Sousel was dismantled and was later rebuilt, reusing original elements.

According to legend, Sousel was once plagued by a major epidemic. The population. desperate, prayed to St Sebastian and, soon after, the epidemic ceased. Grateful, the inhabitants of Sousel built a chapel in honor of St Sebastian and the image of the saint became the dominant figure in the municipal heraldry. Even today, in the hall of the city council, there is a bas-relief with St Sebastian figure, and the main celebration was also celebrated on January 20, the saint day. This

historical background has been lost since long ago, and even the municipal heraldry has changed. But the discreet Capela de São Sebastião, far from the historic center and composed only of a single nave and main chapel, remains an identity element of Sousel's heritage.

D. Nuno is once again mentioned when we refer to Igreja de Nossa Senhora da Ourada. which, according to tradition, was built in the exact place where Nuno Álvares Pereira would have gathered in prayer, before the Atoleiros Battle. held near Sousel, as indicated by an inscription from the 17th century. Another tradition admits that Sousel's foundation was due to D. João I's Constable. a fact that doesn't correspond to reality, but was portrayed in

the azulejo cycle applied to the nave of the church. The temple is still of Gothic construction, but from this first foundational only remains part of the choir's vault. The temple's current appearance dates back to an extensive renovation carried out in the 18th century, from which the main altarpiece, the marble pulpit and, in particular, the blue and white azulejo panels are also due.





Ancient Monastery of St Paul's Hermits

The convent of Santo António was founded in 1605, from a hermitage dedicated to that saint, which was managed by a local confraternity. The monks of Azambujeira Convent (Avis), in the meantime closed by order of the General Chapter of the Order of St. Paul, moved there. The current complex dates back to a reform carried out in the first half of the 18th century when not only a new church was conceived, but also the temple was filled with gilded wood carvings, mural paintings, and azulejo tiles, thus contributing to one of the most important elements of the built heritage of Sousel. The main chapel's *azulejo* panels depicting episodes of the life of St Paul Hermit stand out.

and also...

Mediterranean Flavours Festival – May

Cattle Benediction and White Cake Feast – May

Festivities in Honnor of Nossa Sr.a da Orada – August

Museum of Christs

The purpose of the Christs Museum Project is to study, research, document, conserve, interpret and disseminate the collection of sacred art that is part of its archive. Its mission is to cover scientific, cultural, educational and recreational objectives, aiming at the democratization of culture, the promotion of

citizenship and the development of society.

The museological project is based on the collection of Christ images, consisting of 1486 pieces, mostly crucifixes of the most varied types, origins, and epochs. This collection was acquired by the Municipality of Sousel, on February 19, 1990, to the Lobo family, heirs of the late Venceslau Lobo, from Borba. Over the years, the collection was grouped by the antique dealer himself and exhibited to the public in a warehouse in Borba, which he called "Museu dos Cristos".

Estremoz O Sousel





Distance 21 km Maximum altitude 430 m **Cumulative increase** 224 m Cumulative descent -370 m **Duration** 5h15m

Difficulty (0-5) 3



The reference point for the exit of Estremoz climb the mountain, already in a dirt track. roundabout.

We enter looking for history and flavors, and we won't be disappointed. After 2 km, Through hills and farms, we progress in we access the road that comes from Quinta the valley until we reach Sousel, where we D. Maria and pass by Monte da Granja, enter through Rua do Parreiral. To note, as a welcoming rural tourism area. A few a curiosity about Santiago, on Rua de São hundred metres ahead, we detour to the Pedro we find a house in an advanced state side road on the left, up to the old railway of degradation that has on its façade two line, which we will meet several times during scallops topped by two swords or staves, in a today's stage. One day, which we hope will style similar to that also found in Salamanca. come soon, this line may be transformed. It is commonly said that it is and old hostel into an ecopath that will have the best route designed to receive pilgrims. between Estremoz and Sousel.

by the sign. The road covers 4 km and ends use the opportunity to discover its heritage. at the edge of small hills, turning right to

is the way behind the supermarket, located At the top, we have a good panoramic next to the last roundabout on road N18/IP2 view of the surrounding region, after which towards Portalegre. However, before that, we continue down the northern slope it is worth visiting the Palácio da Quinta D. towards the Cardeal site, a town near the Maria, producer of the wines with the same border separating the Central Alentejo from name, with access on the left, just before the the region we are heading towards, the municipality of Sousel, already in Alto (High) Alentejo.

The stage was short so, at the Tourism Office, We continue to the Silveirona site, turning we try to collect all the interest information left towards Monte do Marmeleiro, indicated that allows us to enjoy Sousel resources, and

TIPS

Always carry water, supplies, sunscreen, a hat, waterproof, comfortable shoes, and a map.

PUBLIC ENTITIES

- Sousel City Council +351 268 550 100
- Sousel Parish Council +351 268 551 220

SUPPORT

- Bank/Cash Dispenser
- Sousel Tourism Office
- TAXI Táxis José Delfino Lda +351 268 539 231

POINTS OF INTEREST

- Sousel Pillory
- Santo António Convent Church, also called Paulistas Convent Church Sousel
- Sousel Main Church
- Nossa Senhora da Orada Church
- Camões Tower, aqueduct

HEALTH

- Health Center/Hospital +351 268 550 160
- Pharmacy

USEFUL CONTACTS

Fire Department: +351 268 550 030 GNR Sousel - National Republican Guard:

+351 268 554 229

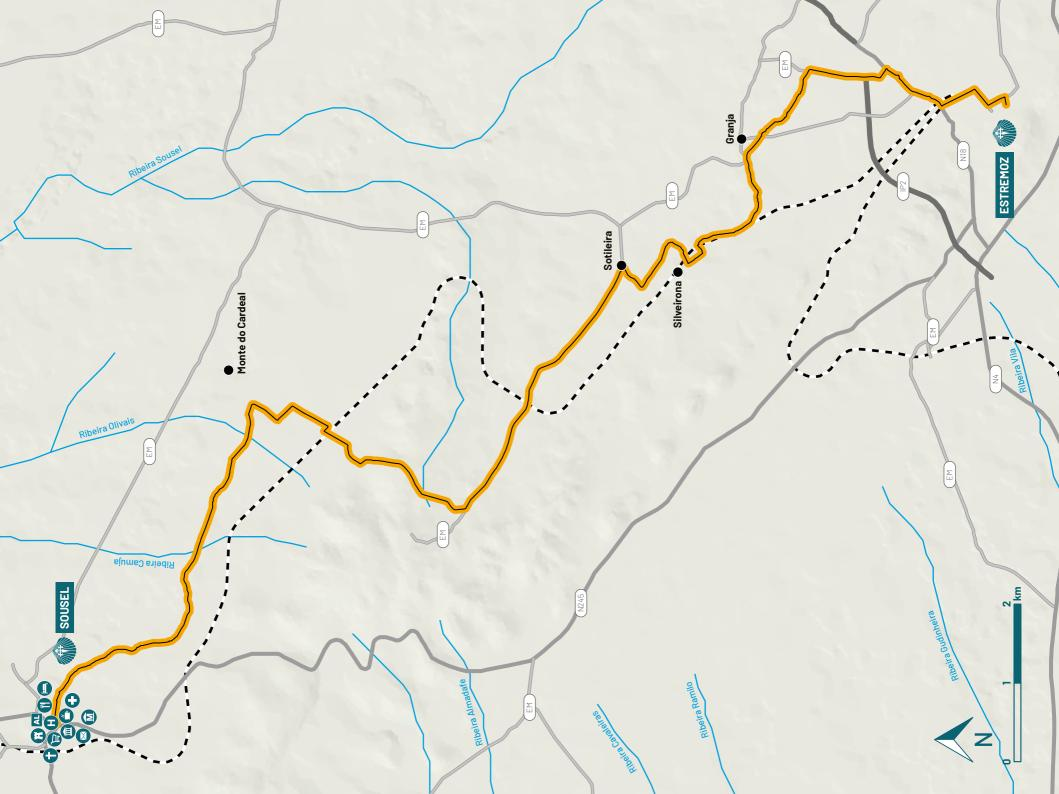
www.visitalentejo.pt www.visitribatejo.pt www.caminhosdesantiagoalentejoribatejo.pt



CODE OF CONDUCT

Do not leave the marked and signaled route. Do not approach cliffs. Pay attention to the markings. Do not dispose of organic or inorganic waste during the trail, take a bag for this purpose. If you see garbage, collect it, help us to keep the Paths clean. Beware of livestock, don't bother the animals. Leave Nature intact. Do not collect plants, animals or rocks. Avoid making noise. Respect private property, close gates and barriers. Don't light fires and be careful with cigarettes. Do not vandalize the Paths signage.





Sousel **O** Fronteira

stage 13

On the way to Fronteira, an Alentejo village whose vestiges of human occupation date back to more than 10,000 years ago, we can find other vestiges, these from a less distant past. In 1384, when Portuguese independence was threatened by the siege of the king of Castela and by a Castilian invasion of the Alentejo, Nuno Álvares Pereira, at the service of the future King D. João I, gathered an army of just over 1500 men, 300 lancers,

and 100 archers. The battle took place in the marshy site of Atoleiros, where the Portuguese troops adopted the square tactic and thus managed to supplant an army composed of three times more soldiers. The Castilian cavalry, defeated by the Portuguese lancers, began to disperse and abandon the battle, ending it with a victory for the Portuguese side, which prepared other important battles in the following months. There is a

memorial in the place where the battle took place, inaugurated on April 6, 1979.

At the village entrance, the fountain of São João has served travelers and pilgrims since at least the 17th century. Its current configuration dates back to two campaigns separated from each other for almost two centuries. The first one took place in Baroque times when the main backboard was defined, with an interrupted and dynamic pediment and a coat-of-arms. The tank on the right side also provided with a pediment, has a simpler design, with a flat backboard and less prominent pediment. In the 20th century, the main segment of the fountain was enriched with patterned tiles, and the granite guards that separate the space between the fountain and the tarred road were defined

The village of Fronteira was possibly founded in 1226 by D. Fernando Monteiro, master of Avis. More concrete data point to a royal intervention of D. Dinis in 1290. It is certain that the locality received a new charter from D. Manuel I in 1512, the same date of the pillory construction pillory, a patrimonial element that symbolized the municipal autonomy. The pillory implanted in a quadrangular socle of three steps and is formed by an octagonal shaft with a





Church and Hospital of Misericórdia

The church and hospital of Misericórdia constitute a particularly harmonious monumental ensemble in Fronteira. The church was completed in 1583 and, from that Mannerist period, dates the main portal, in strict austerity, and the padded corners of the main façade. In the 18th century, the ensemble was greatly enriched, especially in its devotional elements. So a new main altarpiece of gilded wood carvings was built, and a new configuration was given to the finish of the façade in a countercurved profile already rococo. The scenographic painting involving the triumphal arch, in shades of blue and white that frames the painting from Calvary in the center, was done, and the registrars' gallery was built in marble. The hospital is annexed to the church through the north side.

capital decorated with spheres, and a semi-spherical pine cone edge. The pillory was dismantled in 1865, by order of the City Council, and the elements remained in the custody of a private. It was only in the decade of the 30s of the 20th century that the pillory was reassembled, according to its description in the Livro do Tombo dos Bens do Concelho de Fronteira

In 1571, King D. Sebastião ordered the enlargement of Fronteira main church, located in the castle courtyard. The Commander of Fronteira chose to build a new temple, and the works began in 1576, with master António Góis in charge of the works. The campaign was very quick and was practically finished in 1594, resulting in a large building, "salon-church" with a monumental type, façade flanked by two double bell towers. The artistic pieces date back generically to the 18th century, such as the main altarpiece, in black and white Estremoz marble, or the image of Our Lady of Atalaia, the church's main patron saint.

and also

Medieval Fair and Historical Recreation of the Battle of Atoleiros

In April, Fronteira celebrates the anniversary of the Battle of Atoleiros with a medieval fair, traveling back to the 19th century.

Balloon Flights Festival - November

24 Hours Off-Road - Fronteira

This is one of the most emblematic events on the off-road circuit in Portugal. It has been held annually at the end of November, since 1998. An endurance race, which took on the national off-road big venue status, closing the season of this sport.

Sousel **O** Fronteira

stage



Distance 18 km Maximum altitude 274 m **Cumulative increase** 199 m Cumulative descent -213 m **Duration** 4h30m Difficulty (0-5) 3



reddish, and in the landscape, unsurprisingly, João. large extensions of cork and holm oak forest, olive groves and cereal fields persist.

We follow the green plains for 7 km and, for its altars decorated with wooden images when we reach the road to Santo Amaro, representing Our Lady of Atalaia, St Anne, St we find the village of Fronteira on our left. Michael and St Anthony. We also witness the The railway line keeps on accompanying us local richness, through the dawn-pink and and, in this stage, we reward it by following black marble, present in the main altarpiece, precedes the arrival at Fronteira, through the today in the quarries of the Estremoz region. field where the Batalha dos Atoleiros battle took place, in 1384, held in defense of the Straight ahead we climb Rua de Santa Maria national territory against the Castilians. It is to the City Council of Fronteira, where we'll also said that the Castilian cavalry suffered find the necessary information to plan our high losses, contrary to the Portuguese stay. Not to be missed, close by, is the river forces, among which not a single death has beach of Ribeira Grande and its ecotourism occurred, even during the hand-to-hand centre and, on the way, the church of combat! This legend was very important due Senhora da Vila Velha, on a hill that is to the great weight of religion in the Middle believed to be the birthplace of the village. Ages, and means a proof of God's support.

We take again the Path to Fronteira, going Already off the train line, we cross the N243 down Rua Fonte do Rodrigo and then turning road, continuing along the side road until left to the Galvão neighborhood. The land is we find the N245, which leads to Rua de São

Then, on Rua da Lagoa, we head for the church of Nossa Senhora da Atalaia, famous "over" it on the long 4.5 km straight line that a valuable Portuguese roch, still extracted

TIPS

Always carry water, supplies, sunscreen, a hat, waterproof, comfortable shoes, and a map.

PUBLIC ENTITIES

- Fronteira City Council +351 245 600 070
- Fronteira Parish Council +351 245 604 291

SUPPORT

- CTT Post Office
- Bank/Cash Dispenser
- TAXI Frontaxis
- Supermarket
- Monte dos Aroeirais +351 245 605 149
- Segredo D' Alecrim +351 926 796 161
- Hostel a Estalagem +351 245 604 480

POINTS OF INTEREST

- Battle of Atoleiros Interpretation Center
- Atalaia de Malhada de Penas, Ribeira da Chaminé
- Clock Tower
- Nossa Senhora da Vila Velha Church
- Misericórdia Church

- Senhor dos Mártires Church
- Nossa Senhora da Atalaia Fronteira Main Church
- Ribeira Grande

HEALTH

- Fronteira Health Center +351 245 600 010
- Pharmacy

USEFUL CONTACTS

Fronteira Fire Department: +351 245 604 500

GNR - National Republican Guard:

+351 245 604 135

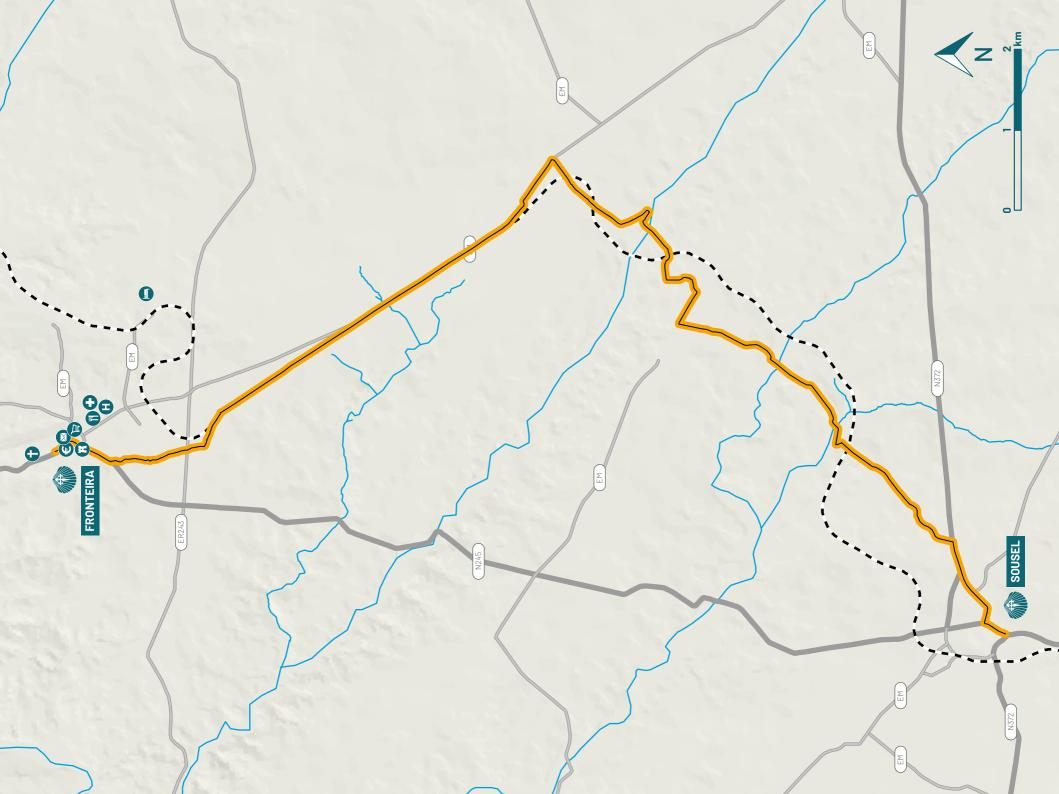
www.visitalentejo.pt www.visitribatejo.pt www.caminhosdesantiagoalentejoribatejo.pt



CODE OF CONDUCT

Do not leave the marked and signaled route. Do not approach cliffs. Pay attention to the markings. Do not dispose of organic or inorganic waste during the trail, take a bag for this purpose. If you see garbage, collect it, help us to keep the Paths clean. Beware of livestock, don't bother the animals. Leave Nature intact. Do not collect plants, animals or rocks. Avoid making noise. Respect private property, close gates and barriers. Don't light fires and be careful with cigarettes. Do not vandalize the Paths signage.







According to legend, it was at the head ("Cabeço") of a hill that the survivors of the plague that followed a Saracen attack took refuge and, recovering their health, from then on they called it "Cabeço de Vida" (Head of Life). Cabeco de Vide is our next destination, where the Roman the settlement overlapped previous occupations, known since the Neolithic period, and left a strong influence in the region. There used to pass a subsidiary road of the important road that connected Lisbon to Mérida and served the Sulfúrea thermal springs, where ruins of a bathhouse were found as well as many other archaeological vestiges of that period.

More recently, NASA researchers have also visited this valley, when it was discovered that the unusual pH (11.5) of the hyper alkaline waters of this site indicated hydrogeological conditions very similar to those of the geology detected on Mars!

Cabeço de Vide became an autonomous town by charter passed by D. Manuel I in 1512. The pillory, symbol of municipal autonomy, dates back to that time. It is a simple and rustic heritage element, with an octagonal shaft and a conical edge in the shape of a pine cone. In the capital are two small relief shields, symbolizing the alliance between the crown weapons and



those of the county. The pillory should occupy the place for which it was designed, in front of the former city hall and jailhouse, in the vicinity of the castle.

Although the reasons that led to its construction are unknown, the castle should date from an advanced era in the Middle Ages, presumably the 14th century. The main portal opened on the

south façade, bears the cross of the Order of Avis. Inside, there are still housing structures, a cistern and a well, which attests to the occupation of the enclosure interior during the late Middle Ages. It was probably at this time that the castle was involved in a barbican, the last stage of the fortress's constitution before it lost its usefulness in the face of the fire weapons war

that triumphed in the Iberian Peninsula from the 17th century onward.

In this guiet village of ancient cobbled streets and medieval houses, we find the Capela do Calvário (Chapel of the Calvary). A curious circular temple, built at an undetermined moment of the 16th or 18th century. It is possible that its construction has been determined by a regional pilgrimage to Calvary site, but, in 1758, this tradition had already been lost. At that time, the chapel had no festivities and belonged to the Order of Avis. Inside, the dome painted in celestial blue and the painting depicting the Calvary stand out. We also discover the Igreja de Nossa Senhora das Candeias church. which already existed in 1538, when the parish priest was Pedro Leborato, a professed member of the Order of Avis. The temple. although somewhat simple, has elements from the 16th century, specifically the main portal which is of straight lintel topped by two small pinnacles at the ends and axis cross. The interior is of a unique nave, but widening in chapels near its head. The altarpieces are late baroque and profusely polychromed, the main altarpiece being opened by a large throne with the image of the patron saint.

Church of Espírito Santo

A vague tradition indicates that the Church of the Holy Spirit already existed in 1211, which is doubtful. The monument was completely rebuilt in the mid-16th century, according to a Mudejar style Manueline project, as can be seen in the battlements that overlook the temple's façades. The main doorway, in a perfectly shaped round arch, is already part of the transition to Renaissance style. The interior has a single nave covered with a ribbed vault, and the main altarpiece dates back to the 19th century. In the churchyard, we can see a 16th-century wayside cross, contemporary of the temple's construction, crowned by a cross in which the Crucified Christ and Our Lady of Pity were portrayed, the ensemble being topped by a Holy Spirit dove.



and also...

Summer Feast of Cabeço de Vide – July Sulfúrea Thermal Baths of Cabeco de Vide

Known since the Roman occupation, the Súlfurea Thermal Bathss are today an important therapeutic

and leisure center, framed in a beautiful garden, in the Alentejo landscape. Its waters are indicated for osteoarticular and rheumatic, upper and lower respiratory, allergic and skin diseases.

Fronteira O Cabeço de Vide

stage



Distance 15 km Maximum altitude 279 m **Cumulative increase 167 m** Cumulative descent -144 m **Duration** 3h30m Difficulty (0-5) 2



This is a stage we enjoy doing on hot days. the Ribeira Grande stream, from where we the river pool of Termas da Sulfúrea medicinal white houses of Cabeço de Vide. waters! Encouraged by this perspective, we go down the avenue of Heróis dos Atoleiros At kilometer 10 we detour from the ecotowards the old railway station. On the way, path to climb Rua da Associação until the we have the opportunity to visit the Centro entrance of Cabeço de Vide. After 200 de Interpretação da Batalha de Atoleiros metres, we reach a crossroad and we have (Atoleiros Battle Interpretation Center). In this the possibility to choose the road on the museum, we discover the anonymous heroes right, which the sign indicates the direction of this battle, decisive in history. Through to Quinta do Cabeçote and also gives direct special technology, we feel at the centre of and faster access to the Termas da Sulfúrea the battlefield and see the process of the thermal springs. If we are well supplied famous "square tactic", an English-inspired and determined to spend the night in the military technique, which led the Portuguese thermal baths, this can be an alternative army to victory.

At the end of the avenue, we enter the eco- remains in some places of the Alentejo and path, on the left, next to the old barrier station Ribatejo. In the southwest, at the Barragem that used to close the Estrada de Santo da Póvoa dam, we can also fish for plenty Amaro road when the train was passing. We leave the city for the countryside and farm's fishing material. circulate quietly next to successive hills, as if by train. Between the olive trees, cereals and Otherwise, or if we prefer to discover the streams, the Path leads us to the bridge over leafy village of Cabeço de Vide first, we go

A short and flat stage, through the new eco- get good photographic perspectives of this path that replaced the deactivated railway green valley. Further away, on the horizon, line, which ends with the freshness of a dip in the view reaches now our destination, the

> to consider. In that farm, we can't miss the falconry demonstration, an ancient art that of barbels and largemouth basses with the

up Rua da Associação and, just after the Praça walking all the alleys, we descend through Rua de Touros (Bullring), turn right until the wide do Santo Mártir and then through a narrow rural Avenida da Libertação. Determined to explore alleyway to the site of the thermal baths. Before all corners of the village, we go up the avenue the day is over, we still bathe in these waters, until the Parish Council, about halfway, on the unique in the country, a moment appreciated by left side. Already with a full sackcloth and after that part of us that, literally, is closer to the Path!

TIPS

Always carry water, supplies, sunscreen, a hat, waterproof, comfortable shoes, and a map.

PUBLIC ENTITIES

Cabeço de Vide Parish Council +351 245 634 206

SUPPORT

- TAXI Frontaxis
- Supermarket
- Forja Bar

POINTS OF INTEREST

- **f** Espírito Santo Church
- Cabeço de Vide Main Church or Nossa Senhora das Candeias de Cabeço de Vide Church
- Cabeço de Vide Fortress and Fort

- Cabeço de Vide Clock Tower
- Cabeço de Vide Castle
- Cabeço de Vide Wayside cross

HEALTH

- Health Centre
- Pharmacy

USEFUL CONTACTS

GNR Cabeço de Vide – National Republican Guard: +351 245 634 103

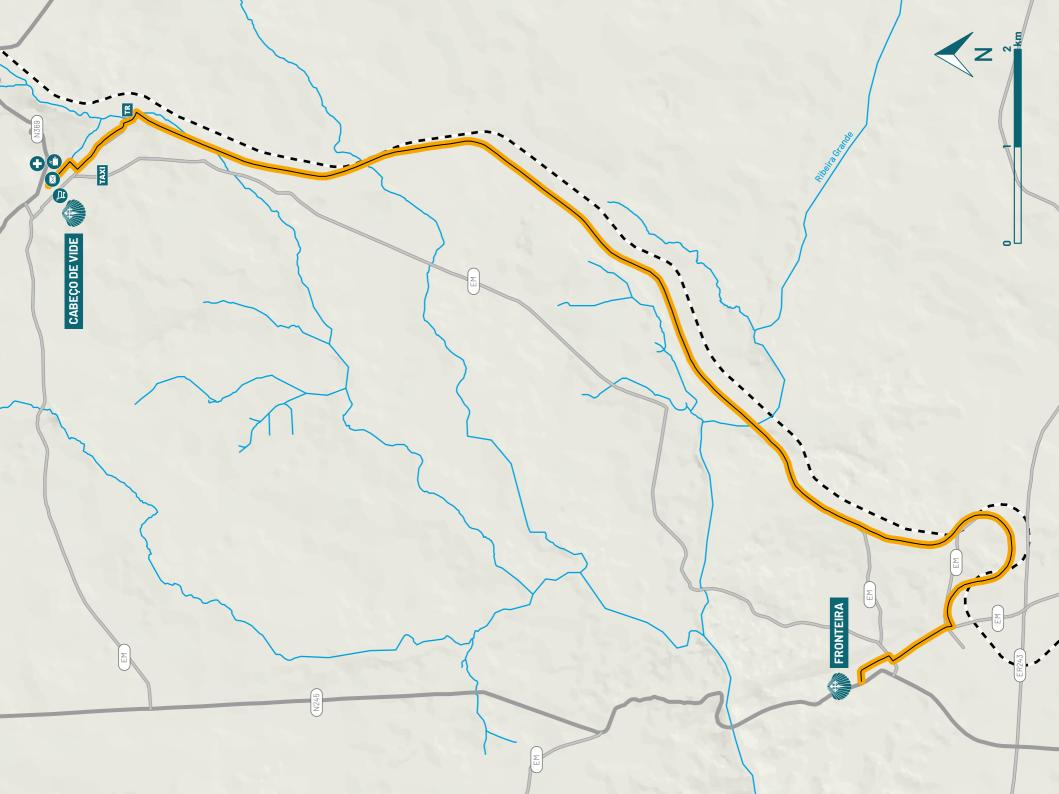
www.visitalentejo.pt www.visitribatejo.pt www.caminhosdesantiagoalentejoribatejo.pt



CODE OF CONDUCT

Do not leave the marked and signaled route. Do not approach cliffs. Pay attention to the markings. Do not dispose of organic or inorganic waste during the trail, take a bag for this purpose. If you see garbage, collect it, help us to keep the Paths clean. Beware of livestock, don't bother the animals. Leave Nature intact. Do not collect plants, animals or rocks. Avoid making noise. Respect private property, close gates and barriers. Don't light fires and be careful with cigarettes. Do not vandalize the Paths signage.





Cabeço de Vide O Alter do Chão



stage



On the way to Alter do Chão we pass by Alter Pedroso, which was granted a charter in 1216. The castle was probably erected from that date, possibly on the initiative of the Order of Avis. in whose possessions the town was established. The evolution of the works in the following decades is unknown, except that, in 1662, in the midst of the war between Portugal and Spain, the fortress was totally depleted and was devastated by the invading troops. Very little remains of the fortification. limited to traces of the wall, which formed an originally elliptical perimeter, and the main access door to the interior, of Gothic profile. Inside the enclosure, there are also remains of a primitive church dedicated to St Benedict, whose image can now be found in the church of Nossa Senhora das Neves. There is also a cistern, certainly medieval, and the local cemetery, which was deactivated in the 19th century, and must have been built over the medieval parish necropolis.

Already in Alter do Chão, founded as a municipality in 1232 during the reign of D. Sancho II, we find the Chafariz dos Bonecos, build 1799 by the initiative of the local Council, which also promoted the arrival of the water to the tank. It is a

fountain with a monumental backboard, tripartite, with a central axis in two different registers, the upper one well decorated with cartouches including allusive inscriptions to the construction, and a rococo style medallion, with the effigy of the prince regent D. João (future D. João VI). The first Franciscan friars arrived to Alter do Chão in 1614 and occupied what was to become the convent of Santo António in 1617, after the monastery was founded by D. Teodósio II, Duke of Bragança. The convent grew in importance and heritage and has been the object of grandiose works in the 19th century. At that time,

convent wings were added, devotional elements were renewed inside the church and the chapel of Senhor dos Passos was inaugurated. The church has a single nave, preceded by a closed narthex and a monumental facade of three registers, the last of which is purely decorative and designed to reinforce the verticality of the frontage. Inside, the main altarpiece stands out, in white and black marble. After the extinction of religious orders in 1834, the convent was sold by public auction and housed a factory. Today, it is converted into a hotel unit.



Church of Nossa Senhora das Neves

Build in the 19th century on a salient rocky outcrop, the church was substantially transformed in the 17th and 18th centuries. The main façade is austere, with a round-arched doorway perfectly overlaid by a vertical window, while on the south side stands a robust bell tower. The interior is of a unique nave, and coffered ceiling. The main altarpiece is still from the end of the 17th century, while the lateral altarpieces, which flank the triumphal arch, are already from the following century.

and also

São Marcos Fair – April

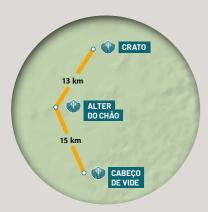
Summer Festivities – August
Interpretative Center of the Archeological Station
of Alter do Chão

The Interpretative Center of the Archaeological Station

of Alter do Chão was inaugurated in May 2010 and is an exhibition space for the material collected during the archaeological intervention made under the recovery project and other interventions.

Cabeço de Vide O Alter do Chão





Distance 15 km Maximum altitude 389 m **Cumulative increase** 242 m Cumulative descent -246 m **Duration** 3h45m

Difficulty (0-5) 3



Today's stage is only apparently "shorter" and slowly, in silence and without sudden gestures again to the left, on a dirt track.

domains of Monte das Ferrarias estate and, straight ahead, we arrive to its facilities. We cross through the middle without reacting We discover the geodesic landmark and climb, to some dogs and, shortly after, we leave the according to the sign indicating "miradouro" estate and enter the municipality of Alter do Chão. After a kilometre of stone pine forest, we start the descent through the asphalt of we turn right into a cereal field, in which the Estrada da Fonte but, as soon as the indicator Path is barely defined. At the end, a wicket sign is presented, we turn right to the "anta" door allows us to access the next terrain and, (dolmen) of Alter Pedroso. Further on, we leaning against the fence, we turn left until we find the prehistoric dolmen, the hill ruins cross an insignificant stream. We are walking and a left-hand gate on the fence, which through a scattered cork and holm oak forest, gives access to the road that passes on the when dozens of cattle slowly move in front northside of Monte dos Tapadões. Just over of us. We know they are meek... except when one kilometer more to the village, where we the females feel their young at risk! Walking enter by the road next to the cemetery.

easier, but will be about 13 km by rougher is the correct posture. And, if a more curious terrains. Neither will we have any supply calf comes to us, we must stop until the point, with the exception of water and toilet audacity passes. The Path now crosses a plain available in Alter Pedroso. However, it is a where we are forced to wait for the herd to course with other natural nuances. We eat let us continue, and then we go up the hill to and sleep in Termas da Súlfurea hotsprings, at the farm's private road, which we cross. After the exit of which we cross the road and turn passing the gate through a side wicket door, to the left, in an asphalted street, deviating we leave the property directly to the centre of this quiet village, through Rua do Forno. We pass the church, but can't leave the village We cross a gate that gives us access to the through Estrada da Fonte road without first going up to the old castle and chapel ruins.

(viewpoint). With Alter Pedroso on our back,

TIPS

Always carry water, supplies, sunscreen, a hat, waterproof, comfortable shoes, and a map.

PUBLIC ENTITIES

- Alter do Chão City Council +351 245 619 160
- Alter do Chão Parish Council +351 245 612 385

SUPPORT

- Bank/Cash Dispenser
- CTT Post Office
- 7 Tourism Office +351 245 610 004
- TAXI Táxi

POINTS OF INTEREST

- Santo António Convent Church
- Senhor Jesus do Outeiro Church
- São Francisco Church
- Misericórdia Chapel and Hospital
- Santana Chapel
- Quinta do Pião Roman Village

- Barreto Caldeira Square
- Tate Necropolis
- (R) Álamo House and Gardens
- R Coudelaria de Alter: Casas Altas (Stud-farm)
- R Seda Castle Walls' Ruins
- Heritage Club
- **7** Vila Formosa Roman Bridge
- Alter Pedroso Castle Traces
- Medusa House (Alter do Chão Archeological Station)
- R Alter do Chão Castle

HEALTH

- Alter do Chão Health Center +351 245 619 160
- Pharmacy

USEFUL CONTACTS

Alter do Chão Fire Department: +351 245 612 314 GNR - National Republican Guard:

+351 245 612 162

www.visitalentejo.pt www.visitribatejo.pt www.caminhosdesantiagoalentejoribatejo.pt



CODE OF CONDUCT

Do not leave the marked and signaled route. Do not approach cliffs. Pay attention to the markings. Do not dispose of organic or inorganic waste during the trail, take a bag for this purpose. If you see garbage, collect it, help us to keep the Paths clean. Beware of livestock, don't bother the animals. Leave Nature intact. Do not collect plants, animals or rocks. Avoid making noise. Respect private property, close gates and barriers. Don't light fires and be careful with cigarettes. Do not vandalize the Paths signage.





Alter do Chão O Crato

16

stage



The ancient *Ucrate* was taken to the Moors in the 12th century and donated to the Order of the Hospitaller Knights of Malta soon after. The Cross of Malta is omnipresent here, attesting to the town's importance in the medieval period of the Grand Priory of Crato, which incorporated an extensive region that today reaches part of the central region of Portugal.

The village of Crato was of the order itself, a status it conquered by Portuguese enjoyed from 1350 onwards. troops in the 12th century, but In the second half of the 14th

it was only after the donation to the Order of the Hospital, in 1232, that the settlement of the locality and region was uprooted. The castle must have been built between that date and 1270, the year in which the town received a charter from the Hospitallers. The importance of Crato to the order determined many more works in the fortress, to house the priory (constituted in 1340) and, soon after, the headquarters of the order itself, a status it enjoyed from 1350 onwards. In the second half of the 14th

century, the works continued including a ditch and a barbican. In the 15th century, Crato's castle was the scene of a remarkable episode of the war between the regent D. Pedro and his nephew, future D. Afonso V: the prior of the Order of the Hospital housed the widowed queen D. Leonor de Aragão, and the regent D. Pedro, in reprisal, ordered the destruction of the fortress. The strategic relevance of the village determined the castle's adjustment to a star fort, from 1642, but the works were not

yet finished twenty years later when the village was besieged and razed by D. João de Áustria. For this reason, apart from the ruins of towers, a cistern, and the arches of the governor's house, very little remains of the castle.

In the Order of the Hospital's possession, the town of Ucrate saw the birth of its main church in the mid-13th century, as can be seen from an inscription located in the temple nave, bearing the date of 1287. The current building is, however, the result of a major renovation carried out in the mid-15th century. At that time, the prior Friar Vasco de Ataíde ordered the reconstruction of the church, which acquired a body of three ships. A century later, it was the turn of Infante D. Luís to sponsor the construction of a new main chapel, in a campaign that extended through the main façade, as witnessed by the main Renaissance portal that includes the Ataíde e Melo family shield. Inside stand out the body vaulting, done in 1891, the main chapel coffered ceiling, with paintings allusive to the Order of the Hospital, and the blue and white azulejos, with representations of the Virgin Life, dated mid-18th century.

In this town, the railway station began operating in 1863 and



Municipal Museum of Crato

In the historical area of Crato, housed in an 18th-century palace that, for its beauty, has a permanent exhibition on the region history (from the first prehistoric occupations to the Baroque period), the Municipal Museum of Crato is a recent space, inaugurated in 2000 and divided into three floors. At the entrance, the visitor can discover the traces of the megalithic and Roman periods. The first floor offers a room dedicated to the Order of Malta and a collection from the Monastery of Santa Maria de Flor da Rosa. On the upper floor, you can discover an ethnographic exhibition dedicated to the agricultural and industrial activities of Crato's municipality, with vestiges of traditions that still remain today, and a room for temporary exhibitions.

was a stopping point in the The Eastern Line, as it became connection between Abrantes known, has long been under and Entroncamento and Badajoz).

Elvas (today between threat of closure to passenger

and also...

Crato Festival

Every year, at the end of August, the Festival do Crato takes thousands of people to this historic village of Alentejo.

In addition to the musical shows, there is also the Feira de Artesanato e Gastronomia (Crafts and Gastronomy Fair), which is one more reason to get to know the best things that this region has to offer.



Alter do Chão O Crato

stage



Distance 13 km Maximum altitude 306 m Cumulative increase 218 m Cumulative descent -221 m **Duration** 3h15m Difficulty (0-5) 2



On our way back, we enjoy a gluttonous Fatia da China ("Slice of China", sweet bread slices) We arrive then at a eucalyptus forest that as quickly as possible.

old Portuguese roads replace the asphalt, and do Crato square. from afar we can see Crato, our destination. We start to descend and shortly ahead we We continue to walk up Rua de Santa Maria, find a sign indicating a deviation to the left, we pass the main church and, before turning the path of Murtal, which we follow along left, we can see the ruins of the old castle on the fence. On the left, at the top of the hill the right. We arrived at the Praça do Município and next to a holm oak tree, we discover the square, the end of today's stage.

We wouldn't want to miss the opportunity location of the Anta do Crato dolmen, also to visit one of the most famous stud farms locally known as Anta do Couto dos Andreiros. in Europe, about 4 km from Alter do Chão, so There are also many other dolmens we could we take advantage of the morning to do so. refer in this region rich in megalithic heritage.

in a local pastry and leave the "Abelterium", accompanies us until we cross the ford of Roman name of the village, for less than a a stream (Linhais), right next to the railway kilometre, until the trail ends on national road bridge. We will then follow its line on a narrow N245. without sidewalks and some traffic. path until we cross it. A little further on, the Carefully, we travel about 2 km of asphalt to Path enters a shaded area along the Seda the IC13 junction and cross the roundabouts stream and surprises us with the medieval Ponte Velha do Prado bridge. Further on, we find our well-known N245 but, instead We continue on the other side, still on the of following it, we curve to a trail on the road but more at peace, almost without left, which leads us to the Roman bridge of traffic, even if with some effort due to the Chocanal. We face the steep ascent, with ascent of São Lourenço hill. On the way, the a high factory chimney as a reference, and old "parallels" of black stone that paved the return to the N245, just off the Portas de Seda

TIPS

Always carry water, supplies, sunscreen, a hat, waterproof, comfortable shoes, and a map.

PUBLIC ENTITIES

- Crato City Council +351 245 990 110
- Santa Casa da Misericórdia do Crato +351 245 990 070

SUPPORT

- CTT Post Office
- Bank/Cash Dispenser
- Tourism Office +351 245 997 34
- TAXI Táxis +351 245 996 375
- Supermarket

POINTS OF INTEREST

- Municipal Museum
- Padre Belo House Museum
- Railway Station
- Bica Fountain Vale do Peso
- R Grand Prior's Balcony
- Nova Fountain Vale do Peso
- Chocanal Bridge

- f Santa Maria de Flor da Rosa Monastery
- Parish Church Vale do Peso
- Crato Main Church or Nossa Senhora da Conceição
- flor da Rosa Parish Church
- Nossa Senhora do Bom Sucesso Chapel

HEALTH

- Health Center +351 245 990 090
- Pharmacy

USEFUL CONTACTS

Crato Fire Department: +351 245 990 030 GNR Crato - National Republican Guard: +351 245 996 275

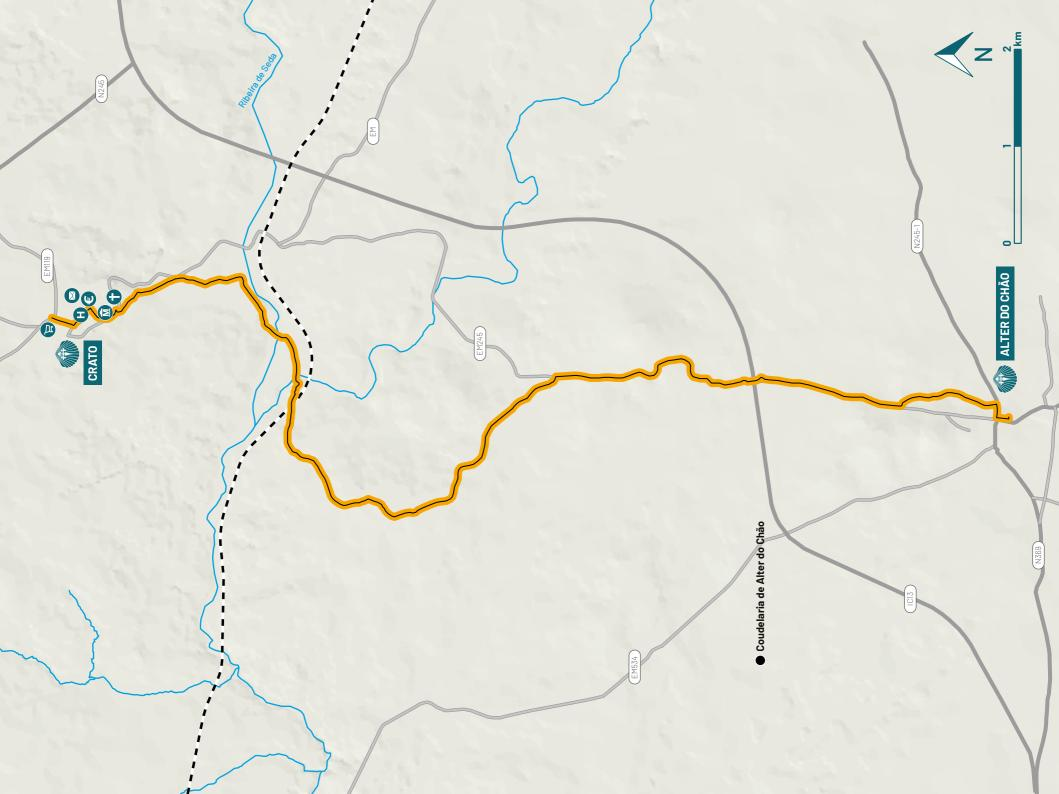
www.visitalentejo.pt www.visitribatejo.pt www.caminhosdesantiagoalentejoribatejo.pt



CODE OF CONDUCT

Do not leave the marked and signaled route. Do not approach cliffs. Pay attention to the markings. Do not dispose of organic or inorganic waste during the trail, take a bag for this purpose. If you see garbage, collect it, help us to keep the Paths clean. Beware of livestock, don't bother the animals. Leave Nature intact. Do not collect plants, animals or rocks. Avoid making noise. Respect private property, close gates and barriers. Don't light fires and be careful with cigarettes. Do not vandalize the Paths signage.





Crato O Alpalhão

stage

This stage begins in the village of Crato, having the Mosteiro de Flor da Rosa as a reference, the most important Portuguese medieval church-fortress. designed house the seat of the Order of the Hospital in the country, and to which a monastery and a palace were associated.

Alpalhão

Alpalhão is a small village in the municipality of Nisa, situated on the plain between the mountain range of São Mamede and the river Tejo, which integrated the domains of the Order of the Templars. It is known for the benefits of its thermal waters (a few kilometers away, in Termas

da Fadagosa hot springs), the quality of its traditional cheese and for its craftworks.

The Bienal da Pedra (Stone Biennial) initiative also took advantage of the region's blue granite to leave numerous sculptures scattered throughout the town, including an intriguing finger pointing to the sky, "Dedo de Deus" (God's Finger), in the churchyard of the main church.

this picturesque village, which encompasses an enviable heritage, we find the Capela do Calvário (Calvary Chapel). The 16th-century wayside cross evokes the funerary scopes, not only for presenting Christ crucified on one side, but also for the circular enclosure to which it is associated, recalling the layout of the Holy Sepulchre. The other side of the wayside cross shows St John the Evangelist supporting the Virgin. The whole also has a chapel that is implanted on a granite outcrop.

According to an inscription on the bell tower, the Igreja da Misericórdia church was built in 1511 and is located at the beginning of Rua da Carreira, the main artery for those who arrive at the village from the south side. The main chapel still preserves the original Manueline vaulting. with the Order of Christ cross at its closure. In the 18th century, the religious ensemble was



Monastery of Flor da Rosa

Founded by D. Dinis around 1300, Alpalhão Castle reflects the royal authority in an area traditionally dominated by military orders: that of the Hospital, to the south (Flor da Rosa), and that of the Temple, to the north (Nisa). The Knights Templar established a commendation in the village, which passed to the Order of Christ in the 14th century. The fortified complex received a great reform between 1492 and 1511, at the time of Commander Fernão da Silva. With signs of abandonment in the 18th century, the fortress was already badly ruined in 1874, and only a few traces remain today.

aesthetically updated, including the sacristy washbasin, dating from 1759.

By its turn, the main church, dedicated to Our Lady of Grace, has medieval origins but its current appearance is the result of a reform carried out during the Baroque era. Inside, stands out the altar consecrated to Our Lady of Candles and the image of the patron saint on the main altar.

Castle of Alpalhão

Founded by D. Dinis around 1300, Alpalhão Castle reflects the royal authority in an area traditionally dominated by military orders: that of the Hospital, to the south (Flor da Rosa), and that of the Temple, to the north (Nisa). The Knights Templar established a commendation in the village, which passed to the Order of Christ in the 14th century. The fortified complex received a great reform between 1492 and 1511, at the time of Commander Fernão da Silva. With signs of abandonment in the 18th century, the fortress was already badly ruined in 1874, and only a few traces remain today.



and also...

Alpalhão Sausages Fair – March **Summer Festivities** – August

Toy House

The Toy House, which gathers more than two hundred old toys made of wire, stone or rags and porcelain dolls, is located in the old jailhouse, in the building next to the Parish Council.

Each toy has a history and its own file that informs about the date and the person who offered it. It also relates and describes the children's games in which it

was used, thus providing not one, but many "travels" back to childhood.



Crato O Alpalhão





Distance 19 km Maximum altitude 349 m **Cumulative increase** 238 m Cumulative descent -183 m **Duration** 4h45m Difficulty (0-5) 3



We leave Crato by road towards Flor da Rosa, railway line as the only distinct references but the history of the "Santo Condestável" within walls, the Path opens in the wide main Maria de Flor da Rosa monastery, which is now converted into an excellent Pousada hotel. It is important fortress-church in Portugal and enjoy a coffee on the comfortable terrace of the hotel's garden, in case you haven't spent We enter Alpalhão through Rua da Carreira the night there.

We continue the Path accompanied by find the Igreja do Espírito Santo church, also an extensive bucolic and rural landscape, called da Misericórdia, whose interior has crossed at some point by a seasonal stream an image of the Apostle, which everything that is overpassed through a rustic pedestrian indicates to be that of "Santiago Peregrino do bridge of very old construction. From there to Manto" (St James Pilgrim of the Cloak). Vale do Peso the walk is quiet, where the fields alternate with woods of pine and eucalyptus. From here we continue to the Igreja In this village, take the opportunity to rest, Matriz (Main Church) and at the end of our visit Casa do Peso and stock up, as you won't stage, through streets of typical Alentejo have another opportunity until Alpalhão. whitewashed houses, cheered by colorful After Fonte da Bica, the Path becomes more bands that frame the windows and doors, in a solitary, crossing the national road and the rural or manorial style.

from the surrounding forests, until you find (Constable Saint) curses us... Turning to a trail the Ribeira de Sôr stream, which marks the entrance to Nisa municipality. Not far from square of the village, passing the Main Church Alpalhão, we cool off at Fonte da Feteira, a (with a replica of its sword on the frontispiece) fountain adorned with the scallop identifying and facing the imposing Mosteiro of Santa the Path, which is confirmed just ahead with the first red sign indicating the GR 40 "Caminho português Interior de Santiago – worth taking some time to discover the most Etapa de Nisa" ("Portuguese Inner Path of Santiago - Nisa Stage").

> (Carreira meaning path, from Santiago in this case), ending at Largo de Santiago. Here we

TIPS

Always carry water, supplies, sunscreen, a hat, waterproof, comfortable shoes, and a map.

PUBLIC ENTITIES

Alpalhão Parish Council +351 245 742 154

SUPPORT

- CTT Post Office
- TAXI Nisa Taxi Rank +351 245 412 186

POINTS OF INTEREST

- São Pedro Chapel
- São Sebastião Chapel
- Alpalhão Wayside Cross
- Calvário Chapel
- Nossa Senhora do Bom Despacho Chapel
- Nossa Senhora de Redonda Chapel
- Main Church
- M House Museum
- Feteira Fountain
- Mova Fountain
- Baixo Fountain
- Clock Tower

- Figueiró Stream
- Sor Stream
- Vereda da Sardinheira (Footpath)

HEALTH

- Alpalhão Health Extension +351 245 742 121
- Pharmacy

USEFUL CONTACTS

Nisa Fire Department: +351 245 412 303 GNR – National Republican Guard:

+351 245 742 225

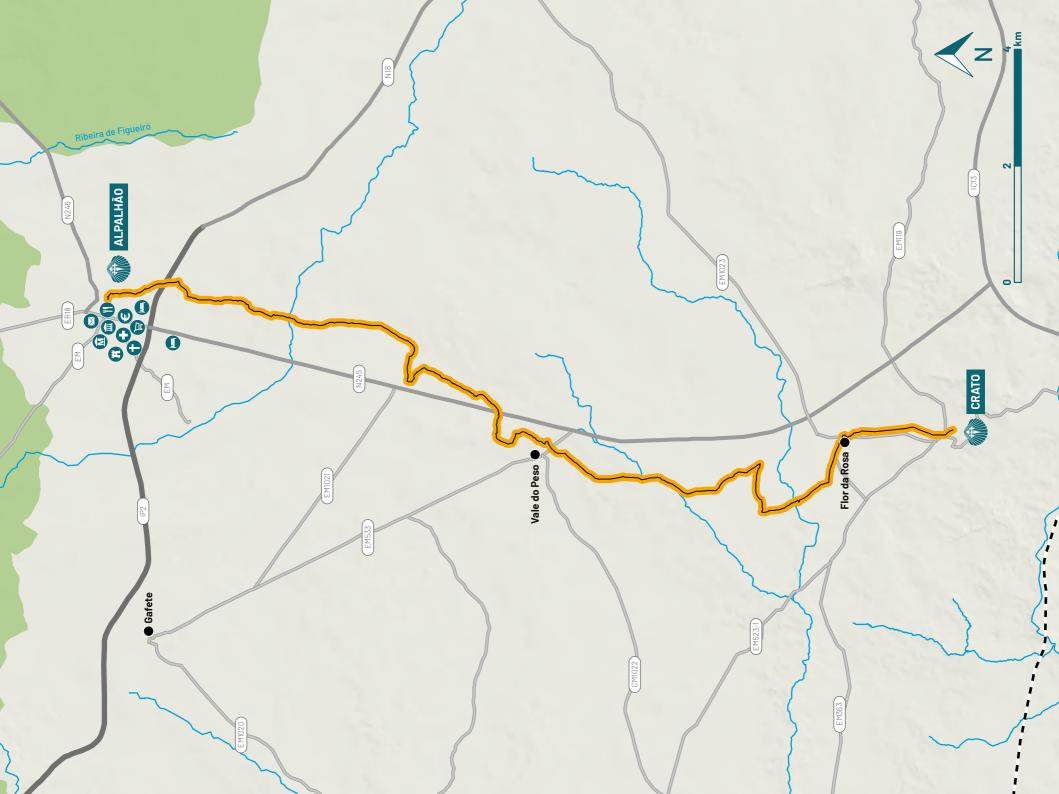
www.visitalentejo.pt www.visitribatejo.pt www.caminhosdesantiagoalentejoribatejo.pt



CODE OF CONDUCT

Do not leave the marked and signaled route. Do not approach cliffs. Pay attention to the markings. Do not dispose of organic or inorganic waste during the trail, take a bag for this purpose. If you see garbage, collect it, help us to keep the Paths clean. Beware of livestock, don't bother the animals. Leave Nature intact. Do not collect plants, animals or rocks. Avoid making noise. Respect private property, close gates and barriers. Don't light fires and be careful with cigarettes. Do not vandalize the Paths signage.





Alpalhão O Nisa





The Açafa estate, where Nisa would be born, was donated to the Order of the Temple by D. Sancho I. Around 1290. D. Dinis ordered the refounding of the village of Nisa in the Azambuial vallev, a few kilometers south of Old Nisa. The construction of the village's defensive fence dates back to the end of the 13th century. The works were directed by Lourenco Martins, master of the Order of the Temple, who erected a quadrangular fence, reinforced by towers. This defensive system was the object of several renovation campaigns in 1343, 1512 and 1646. On the latter date, in the context of the war with Spain, the second line of walls was erected covering the

town outskirts, thus creating the two common yards (inside and outside), which still characterize Nisa's urbanism today. Part of the Porta de Santiago gate, which was arch-shaped and flanked by two quadrangular towers, is still preserved, and the cult of the apostle remains in the toponym Rua de Santiago, on the north side of the village.

Nisa used to have a hostel for travelers, sick persons and pilgrims since 1218, founded by the master of the Order of the Temple, D. Pedro Alvitis. After the extinction of the Knights Templar, the hostel was managed by a local confraternity until it was

integrated into the Misericórdia's heritage.

Misericórdia was founded in 1520 and began to manage all the assets of that medieval hostel. The church dates back to the beginning of the 16th century, according to a simple and, above all, functional model. The main portal is not subject to this rule, as it is highly decorated and part of the Renaissance form: it is inscribed in a frame, flanked by columns, and has Italian motifs, called "grotesques". It's one of the most emblematic portals of the village. The inner space of the church is relatively small and consists of a nave and main

chapel. The side walls include tribunes for the Brothers of Misericórdia, wooden balconies that allowed the registrars to comfortably attend the religious services. The main chapel was greatly enriched in 1791, thus presenting an artistic heritage of Rococo style, especially its main altarpiece, of white and polychrome wood, with a central tribune.



Chapel of Santo António

At the entrance to the village of Nisa, the Chapel of St Anthony was built in the 15th century but has undergone many changes over the centuries. It preserves the quadrangular narthex, accessible by a pointed arch, in which travelers of all kinds were welcomed. Inside, the ribbed vault, from Gothic times, whose closure bears the cross of the Order of Malta, is also preserved. The access to the temple itself dates back to the 17th century, as well as some artistic stuffing. In 1892, the churchyard was afforested, and in 1908 the chapel floor was replaced. The churchyard hosts many festivities, especially on 13 June, St Anthony's day, but also in September, when the "Cavalhadas" were celebrated, a noisy pilgrimage made on horseback recreating the fights between the Christians and the Moors, promoted by the "almocreves" (muleteers), and ending in a great feast.

and also...

January Fair – January Nisa Festival – August Nisa's Pottery

Exhibited in the Museu do Bordado e do Barro (Embroidery and Clay Museum), the potteries of Nisa are still maintained by the hands of three artisans. Today we can appreciate vases decorated with inlaid stone designs, which were used to conserve freshwater and suitable for transport through the houses.



Alpalhão O Nisa

stage



Distance 14 km Maximum altitude 327 m Cumulative increase 95.6 m Cumulative descent -118 m **Duration** 3h15m Difficulty (0-5) 2



the right. At the end, we turn left and start located. the dirt track on the right, already at the exit of Alpalhão.

We walk over a plain formed almost 300 in some nearby quarries.

We walk several kilometres alongside the Figueiró stream. Many peoples left its traces In July, we can watch a performance of the around this territory, from the Neolithic folkloric group Rancho Folclórico das Saias menhirs, dolmens and tombs to the important Bordadas da Falagueira, with colorful clothes, Arab and Roman roads. Without any safer rich in embroideries that are an art on the alternative, we enter the N18 national road brink of extinction. and, after 1.6 km, we turn to the left, through a pleasant rural path that goes through the We also visit the ruins of the castle, which middle of holm oaks and olive groves. With include the tower walls, door and dungeon,

We start the path in Largo do Adro square, Nisa at our doorstep, we cross once again with the main church in a prominent the Figueiró stream, passing through the position, and the "God's Finger" sculpture old granite colts, just before reaching Santo indicating the Path. We continue along the António chapel. We enter Nisa by Fonte da Rua de Santo António cobblestone, and at Cruz square, with an old wayside cross that the next crossroad, near the water spout, we gives it its name, and we follow the signs to cross the street and continue to the one on the large square where the tourism office is

We explore the town with good appetite, and here it is essential to taste two products on a good bread from Alentejo: the Queijo Mestiço million years ago. Here, the famous biotitic de Tolosa and the Queijo de Nisa cheeses! The granite of the region rules, the "Blue of latter, from the Merina Branca sheep breed, Alpalhão", applied on the buildings façades is still handmade. To accompany, we have and funerary monuments, which we can see a delicious Sopa de Cachola (Soup of pork blood and guts) or the traditional Feijão das Festas (Tomato and bean stew).

century. And it is said that Vasco da Gama, the lived here...

built by the Knights Templars in the 13th famous discoverer of the Maritime Way to India,

TIPS

Always carry water, supplies, sunscreen, a hat, waterproof, comfortable shoes, and a map.

PUBLIC ENTITIES

Nisa City Council +351 245 410 000

SUPPORT

- Bank/Cash Dispenser
- CTT Post Office
- Nisa Parish
- Tourism Office +351 245 997 341
- Supermarket

POINTS OF INTEREST

- Misericórdia Church
- Santo António Church
- **f** Espírito Santo Church
- Main Church
- **1** Mártir Santo Chapel
- R São Tiago Street

Ruins of São Tiago Church

- Willage Gate
- Montalvão Gate
- Figueiró Stream
- Vereda da Sardinheira (Footpath)

HEALTH

- Health Center +351 245 410 160
- Pharmacy

USEFUL CONTACTS

Nisa Fire Department: +351 245 412 303 GNR - National Republican Guard:

+351 245 410 116

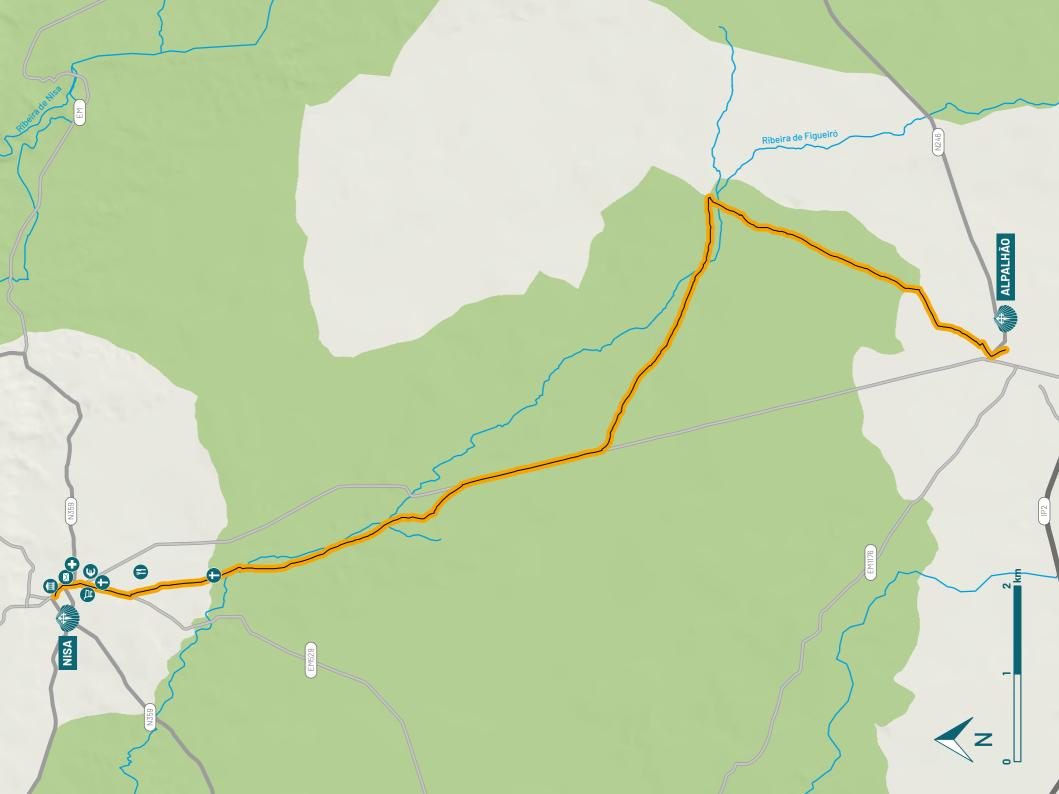
www.visitalentejo.pt www.visitribatejo.pt www.caminhosdesantiagoalentejoribatejo.pt



CODE OF CONDUCT

Do not leave the marked and signaled route. Do not approach cliffs. Pay attention to the markings. Do not dispose of organic or inorganic waste during the trail, take a bag for this purpose. If you see garbage, collect it, help us to keep the Paths clean. Beware of livestock, don't bother the animals. Leave Nature intact. Do not collect plants, animals or rocks. Avoid making noise. Respect private property, close gates and barriers. Don't light fires and be careful with cigarettes. Do not vandalize the Paths signage.





Nisa O Vila Velha de Ródão (Center)

stage

The vestiges of the past of Ródão are old, very old, mainly of geological nature, dated about 600 million years. Schist and quartzite rocks, fossils of trilobites and bivalves, are a testimony to an ancient sea that used to arrive until there. But there are many more traces of history, from different eras and peoples, from the Romans to the Muslims. On the way to Vila Velha de Ródão, it is also possible to see traces of the Order of Santiago's contributions, in the part of the Porta de Santiago gate that is still preserved, with its arch pointed and flanked by two quadrangular towers. As we pass the street named Santiago, we can see that the connection to the apostle persists. There are also records of the Igreja de S. Tiago, once the second parish of the village, from where an image of St James the Moor-slaver was preserved and moved to the Ermida de Nossa Senhora dos Prazeres, from where it disappeared long ago.

In the chapel of São Lourenço, located by the tarred road on

the way to the sanctuary of Our Lady of Grace, there is a straight lintel portal entirely formed in brick. It is a halt temple on the local pilgrimage that used connect Nisa to the sanctuary. Its current configuration dates back to a major renovation completed in 2005. Inside, the image of the patron saint is located in a niche on the back wall of the narrow main chapel.

In the place where the first village of Nisa was built, before it was relocated by D. Dinis in 1290, and where protohistoric settlement used to be, was erected the sanctuary of Our Lady of

Grace. Several chapels and vestiges of other constructions remain here, among wayside crosses and fountains. It is a densely Christianised territory, typical of a local pilgrimage destination, strongly sought after for centuries, and which attracted many donations. The hermitages of the Fiéis de Deus, Nossa Senhora dos Prazeres (the oldest, still from the late Middle Ages), and of Nossa Senhora da Graca are the epicenter of this devotional center, to which are added four fountains and a wayside cross. The site is also linked to the medieval bridge of Nossa Senhora da Graça, over the Nisa stream.



and also...

Cherry Festival - June Fish Soup Festival – September All-saints day Fair - November

Tejo's Flavours Fair

In June, and with the aim of showing the best of what is produced in the region, the Tagus Flavours Fair celebrates the river that flows through the village, presenting several activities associated with it.



Nisa O Vila Velha de Ródão (Center)

stage



Distance 19 km Maximum altitude 308 m **Cumulative increase** 473 m Cumulative descent -666 m **Duration** 4h45m Difficulty (0-5) 3



1706, still intact in its original place and below the Nisa stream, if the water level allows it... the ground level.

square, crossing the arch underneath the Miguel mountain range, this village stands out building and, after the Museu do Bordado e for its white houses and peacefulness, where do Barro (Embroidery and Clay Museum), we all the more "experienced" inhabitants have a continue in front of the municipal road M526, tradition of wearing berets that "work both for towards Senhora da Graça sanctuary. It's not the sun and the rain". We take this opportunity easy to get lost in the Path, with so many arrows to rest for a while, as this is the only village and and signs guiding us. We walk a little more than point of support in all of today's stage! 3 km and pass by a wayside cross, allegedly erected at the entrance to the place where Nisa We continue on dirt roads along the mountain "Velha" (Old Nisa) was originally located.

to relax with the magnificent view from of water.

We prepare to fill the canteens in Praça da the Cabecinho viewpoint, which allows us República square, when we notice a nearby to see the mountain ranges of S. Mamede panel that describes the unusual group of and Estrela, the highest point in mainland fountains existing in Nisa. We take advantage Portugal. We return to the trail and change of the dawn of the day and go through the the asphalt for green hills and fields. After 2.6 Roteiro das Fontes (Fountains Route), in km, we find Porto das Carretas, a cement pier which stands out the Fonte da Pipa, from that replaces old stone colts, where we cross

After this "walk", we return to the road to find We leave Nisa through Praça do Município the village of Pé da Serra. At the foot of S.

range, between the holm oaks and pine trees, which thickens with the height. We walk The Path continues to the left, but here easily, without steep slopes, always through we suggest a 500 m detour to the Ermida the valley of S. Miguel mountain range. On da Senhora da Graça chapel, where there the other side, in the old Roman gold skyused to be a temple of the Order of the open mine of Conhal do Arneiro, the Romans Knights Templar. We take the opportunity used to collect gold using the erosive force

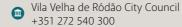
Between olive trees, we now see a picturesque Caminho de Santiago Nascente in the Alentejo and unique landscape. It covers 60 hectares of (Eastern Path to Santiago in Alentejo). white, pink and grey, in the form of round stones of various sizes. About 7 km later, already on a We cross the granite pillars on the bridge that is progressive ascent, we cross the N18 national part of the first road revolution in the country, and road and climb to the top of the mountain enjoy the wonderful view that reaches Ródão Gates. range. We come across the Tejo surrounding the In spring, we often see here the griffon vulture and Talhadas mountain range and, soon next, Vila the discreet Bonelli's eagle, showing their majestic

Velha de Ródão, the end of today's stage and the planar as if to greet us and wish us a.... Safe Path!

TIPS

Always carry water, supplies, sunscreen, a hat, waterproof, comfortable shoes, and a map.

PUBLIC ENTITIES



Vila Velha de Ródão Parish Council +351 272 541 011

SUPPORT

CTT Post Office

TAXI Táxis

HEALTH

Vila Velha de Ródão Health Center

Pharmacy

USEFUL CONTACTS

GNR - National Republican Guard:

+351 272 549 050

Fire Department: +351 272 541 022

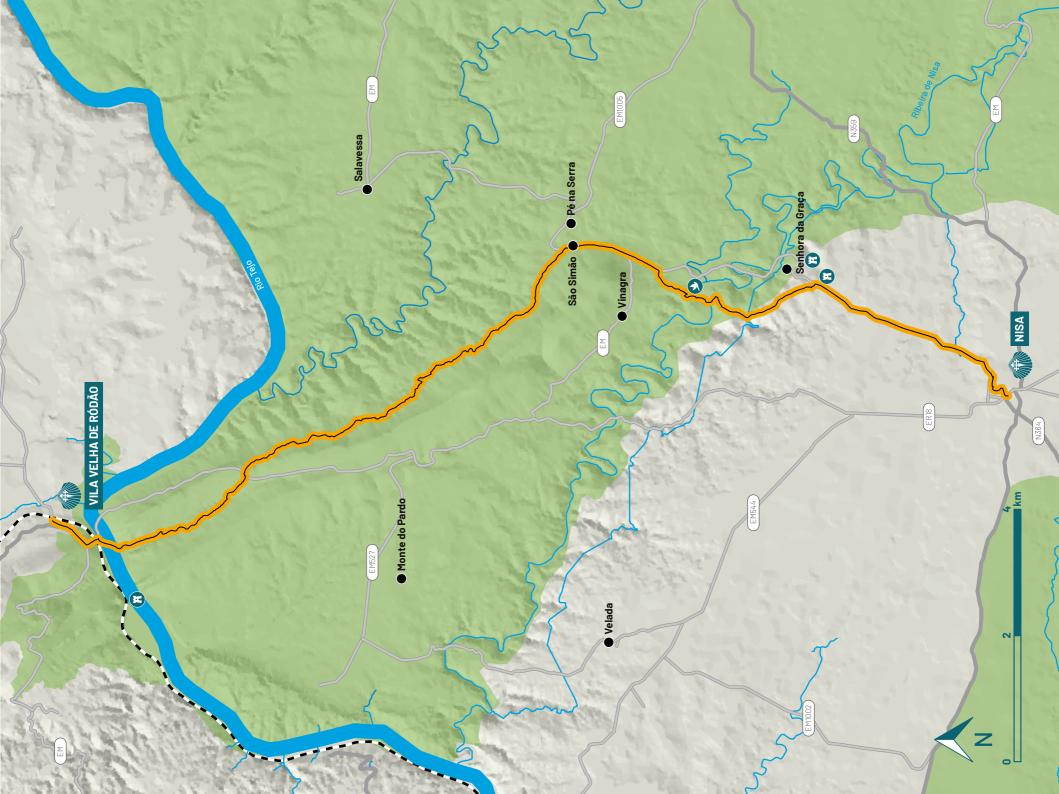
www.visitalentejo.pt www.visitribatejo.pt www.caminhosdesantiagoalentejoribatejo.pt



CODE OF CONDUCT

Do not leave the marked and signaled route. Do not approach cliffs. Pay attention to the markings. Do not dispose of organic or inorganic waste during the trail, take a bag for this purpose. If you see garbage, collect it, help us to keep the Paths clean. Beware of livestock, don't bother the animals. Leave Nature intact. Do not collect plants, animals or rocks. Avoid making noise. Respect private property, close gates and barriers. Don't light fires and be careful with cigarettes. Do not vandalize the Paths signage.









Co-financed by:





